

County Commissioners Hearing Room 400 High Street Chestertown, Maryland

AGENDA

Monday October 23, 2023 6:30 p.m.

Members of the public are welcome to attend meetings in person or listen to the meeting via the audioonly phone number and conference identification number listed below.

- 1. Dial **1-872-239-8359**
- 2. Enter Conference ID: 104 851 101#

Members of the public are asked to mute their phones/devices, until the Commission Chair opens the floor for comment.

Minutes

September 26, 2023

General Discussion

Proposed DRAFT Land Use Ordinance for Review

Adjourn

DRAFT

Kent County Agriculture Advisory Commission Meeting Summary

An official recording of the Kent County Agriculture Advisory Commission meeting is available for viewing in its entirety on the County's YouTube channel: Kent County Government (<u>https://www.youtube.com/watch?v=DZeNTTNzRC4</u>).

The Kent County Agriculture Advisory Commission met on Wednesday, September 6, 2023, in the County Commissioners' Hearing Room at 400 High Street, Chestertown, Maryland, with the following members in attendance: Jennifer Debnam, Chair, Richard Winters, John "Buddy" Cahall, Catherine Abramavage, Valerie Mason, John Henry Myers, and Jeff Pettitt. Also present were Bill Mackey, Director, Carla Gerber, Deputy Director, and Campbell Safian, Clerk.

The meeting was called to order at 6:00 p.m.

MINUTES

The minutes of the meeting on May 11, 2022, were approved as submitted.

APPLICATION FOR REVIEW

23-40 Sandra Donnelly – Zoning Text Amendment

Sandra Donnelly proposes to add "outdoor retreat" as a special exception use in the Agricultural Zoning District (AZD), Rural Character (RC), Rural Residential (RR), Community Residential (CR), and Village (V) districts.

The proposed amendment would add a new use to the Land Use Ordinance. The proposed definition for an outdoor retreat is "a lot, tract, or parcel of land containing up to fifteen guest units, designed for and utilized for periodic, transient occupancy and not as a permanent residence, and which may contain outdoor recreational accommodations, dining facilities for guests, and bathroom accommodations for guests."

Staff recommends sending a favorable recommendation in general regarding the revised zoning text amendment to the Kent County Commissioners with an unfavorable recommendation regarding including Village in the list of zoning districts where an outdoor retreat may be considered and also clarifying that the special exception would be reviewed by both the Planning Commission and the Boards of Appeals.

When asked, Ms. Gerber noted that the guest units would be provided by the property owner. Guests would not bring their own tent or RV to the outdoor retreat location. Additionally, guest occupancy shall be limited to two weeks.

Ms. Abramavage queried whether the proposed zoning text amendment is dissimilar to short-term vacation rentals.

Ms. Gerber stated that an outdoor retreat would be more regulated than a short-term vacation rental. An applicant must receive special exception approval by the Board of Appeals, site plan approval by the Planning Commission, and approval by the Health Department.

Mr. Pettitt expressed concerns about the enforcement of the two-week limitation for each guest.

Ms. Gerber noted that enforcement of potential outdoor retreats would be complaint driven. The Department of Planning, Housing, and Zoning would have to be notified of a problem. Additionally, the

DRAFT

Board of Appeals will place conditions on the approval of the special exception. The conditions will set guidelines that the applicant must follow in order to remain compliant.

The following members of the public spoke in opposition to the Zoning Text Amendment as presented: Janet Christensen-Lewis, Judy Gifford, and Peter Braun.

Mr. Myers moved to remove the Agricultural Zoning District (AZD) from the list of zoning districts where an outdoor retreat may be considered.

Mr. Winters seconded the motion, and the motion passed unanimously, 7-0.

GENERAL DISCUSSION

Potential Applicant-Initiated Zoning Text Amendment

The Proposed Draft Land Use Ordinance for Review allows for the adaptive reuse of existing structures in the AZD on parcels under 20 acres through the special exception process.

An applicant is interested in purchasing the former animal shelter property and applying for the adaptive reuse of the existing structure under this proposed process. The applicant would like to advance this section of the proposed Land Use Ordinance, so he may be able to apply under the new process in a timely fashion.

Mr. Winters spoke in favor of the special exception for the adaptive reuse of existing structures in the AZD on parcels under 20 acres.

Mr. Cahall moved that the zoning text amendment remain included in the proposed Draft Land Use Ordinance.

Ms. Abramavage seconded the motion, and the motion passed unanimously, 7-0.

Proposed DRAFT Land Use Ordinance for Review

Mr. Mackey and Ms. Gerber summarized the proposals in the Draft Land Use Ordinance that relate to agriculture.

Chair Debnam requested that the use labeled "Animal, husbandry, feedlot or confinement dairy" be changed to "Animal, husbandry, animal feeding operation."

Discussion ensued regarding animal husbandry uses in Article II Section 2.2.

The Board decided the next meeting will be Monday, October 23 at 6:30pm.

ADJOURN

There being no further business, the meeting adjourned at 7:17 p.m.

<u>/s/ Campbell Safian</u> Campbell Safian, Planning Specialist

Jennifer Debnam, Chair



Department of Planning, Housing, and Zoning

To:Kent County Agriculture Advisory CommissionFrom:Bill Mackey, AICP, DirectorMeeting:September 6, 2023Subject:First Memorandum on Proposed DRAFT Land Use Ordinance for Review

Memorandum

Overall, the *Proposed DRAFT Land Use Ordinance for Review* retains the current substance of the existing Ordinance with a focus on streamlining, re-organization, introducing graphics and matrices for readability, and reducing the volume of the Ordinance by stating regulatory elements only once, whenever possible. Planning Commission's recommended Task Force text changes are included in this Land Use Ordinance.

Article I Enactment

- Clarifies language and draws together various sections that address functioning of the Ordinance
- For Critical Areas, text is added so that the County neither exceeds nor falls short of the State Law
- The digital Zoning Map is identified as the official map, resolving any conflicts with the paper maps
- The Zoning Map amendment and zoning text amendment process are separated for more clarity
- Nonconformities have been updated to clarify the process for review of status determinations

Article II Districts

- The total number of zoning districts is reduced from 17 districts to 12 via mergers and elimination
- Rural Residential zoning districts are proposed to be merged into Community Residential districts
- Crossroads Commercial zoning districts are proposed to be merged into the Commercial districts
- Industrial zoning districts are being merged into and/or renamed as Employment Center districts
- Industrial Critical Area LDA districts are renamed as the Employment Center Critical Area LDA
- Intense Village Critical Area and Industrial Critical Area have no mapped land and are eliminated
- Revised illustrative graphics and use matrices are added to each zoning district as improvements
- Permitted uses are revised to group similar uses together for navigability, e.g., animal husbandry
- Setbacks for accessory structures are increased to provide space between neighboring properties
- In AZD, Agritourism and Weddings as a special exception use have been added to permitted uses
- In AZD, enclaves are removed as an option, and the 10% Rule has been retained without revision
- In Village and Intense Village, added density is allowed for duplexes, townhouses, and multi-family
- Excavation, landscaping, and other contractors' yards merges more than one use for clarification
- Restaurants with drive through facilities in the Route 301 Corridor added to Employment Center
- Short-term vacation rentals (STVR) are added to all primarily residential zoning districts and AZD

Article III Uses

- All uses appear alphabetically with some uses permitted both by-right and via special exception
- Lists of conditions for similar uses are combined together to reduce overall length and wordiness
- A new adaptive re-use addresses existing religious and commercial buildings on small lots in AZD
- Animal uses are re-titled as "Animal husbandry" uses to appear together for ease of comparison
- A new use for "Animal husbandry, special sheep or goats" is added similar to backyard chickens
- Home occupations with *de minimus* impacts may be issued use permits, but they're not required
- Day care centers at houses of worship are allowed without special exceptions in existing buildings
- Swimming pools in the front yards of waterfront lots (rear yards) do not require special exceptions
- Specific uses that have been inferred or implied as prohibited are spelled out as directly prohibited
- Factory-constructed, single-family homes are allowed with sprinklers and life-safety compliance

Article IV Processes

- Processes are streamlined in the Ordinance and marked-up text represents substantive changes
- Policies and practices of the Department are incorporated to provide implementation consistency
- Notice requirements are standardized so mailed notices and postings are the same for all projects
- Village Master Plans are no longer referenced in the Ordinance, since no such Plans were adopted
- Waivers are re-envisioned as alternate compliance instead of variances by Planning Commission
- Extensions for building permits are revised to avoid unnecessary and repetitive reviews of projects
- Emergency provisions are provided for emergency authorizations for unforeseen contingencies
- Imprisonment provisions are removed related to compliance, and all penalties are financial only
- A new process to incorporate the Queen Ann's County tiered landscaping approach is not included

Article V Zoning Regulations

- Off-street parking regulations are gathered together from across the Ordinance into one location
- Signage regulations are completely reformatted and also re-structured to be fully content neutral
- Electronic Message Centers (digitally changing signs) are added as permitted signs and regulated
- Staff proposes all sign illumination be indirect; interior illumination (cabinet signs) are not allowed
- Staff proposes doubling allowed signage size in AZD on farms to allow one 4-foot-by-8-foot ag sign
- Staff proposes adding allowed portable and temporary signs to legalize signs that are widely used
- Standards for Utility-Scale Solar Energy Systems for Countywide use are retained without changes

Article VI Environmental Regulations

CRITICAL AREA PROGRAM

- Text reviewed against State model ordinance. Entire LUO will be reviewed by CAC for approval.
- Purpose, implementation, and designations are included as written in current LUO but relocated and reorganized. Much of the language is drawn from the CAC model ordinance.
- Standards are updated to reflect current law. Lot coverage replaces impervious surfaces.
- Requirements for variances to develop on steep slopes have been clarified.
- Clearing and related mitigation are predominantly taken from the Anne Arundel County Code. Distinctions are made between clearing of forest (undisturbed tracts) and developed woodlands (residential areas with tree cover, e.g., Chesapeake Landing). Provisions to address clearing of small lots are included, as are provisions to allow variances.

- Current buffer regulations have been added. Clarification on how to measure the expanded buffer are included, as well as provisions for water access and buffer maintenance.
- Modified buffer provisions have been replaced with the language from the model ordinance. Development in modified buffer areas will not be limited to expansions of existing dwellings.
- Required regulations for renewable energy generating systems have been added.
- Required updates to water dependent facilities have been added.

FOREST CONSERVATION

• Specific text amendment proposed by member of the public is incorporated as recommended by Planning Commission, which includes increases to fees, maintenance periods, and surety periods.

EROSION AND SEDIMENT CONTROL

- Changes recommended by Kent Soil and Water Conservation District have been included in text.
- Text reviewed against State model ordinance and reviewed and approved by MDE for sufficiency.

STORMWATER MANAGEMENT

• Text reviewed against State model ordinance and reviewed and approved by MES for sufficiency.

FLOODPLAIN MANAGEMENT

- Three feet of freeboard included per County's Hazard Mitigation Plan and approved by Task Force.
- Text reviewed against State model ordinance and reviewed and approved by staff for sufficiency.

Article VII Definitions

- Agritourism, Fowl, Livestock, and Poultry are now defined; FEMA terms are revised; defined terms that are only utilized within the definitions section itself are combined; unused terms are deleted.
- For those definitions that contain regulatory provisions, the regulatory provisions are relocated.
- Front yards on corner lots have added flexibility as to which side determines the property address



Department of Planning, Housing, and Zoning

To:Kent County Agriculture Advisory CommissionFrom:Bill Mackey, AICP, DirectorMeeting:September 6, 2023Subject:Second Memorandum on the Proposed DRAFT Land Use Ordinance for Review

Memorandum

To provide a quick overview of major changes in the draft LUO, the first memorandum was prepared by staff. For those desiring a general overview of the entire contents of the Proposed DRAFT Land Use Ordinance, the materials below were generated by the beta version of Claude 2, which is available <u>here</u>.

What follows was entirely generated by the artificial intelligence Claude. Claude was asked to summarize each chapter separately. Staff reviewed the summaries, and everything looks to be in good order. In only one instance was there an error. Claude described signs as being defined in Article VII, which they are not. Other than that, Claude did a fine job, and the descriptions and summary created are easy to understand.

Article I Enactment

- The chapter lays out the purpose and intent of the zoning code, which includes implementing the county's comprehensive plan, promoting public health/safety/welfare, reducing financial burdens from unwise development, minimizing damage to property, enhancing attractiveness through design, protecting agricultural industry, providing efficiency in development, protecting historic resources, protecting environmental quality, and reducing erosion.
- It states the zoning code applies to all unincorporated territory in the county and all land use must comply with it.
- It establishes procedures for amending the zoning map and zoning text, including requirements for submitting applications, review by the planning commission, public hearings, and decisions by the county commissioners.
- It outlines the powers and duties of the Board of Appeals and Planning Commission in administering the zoning code.
- It defines legal nonconforming uses, structures, and lots. It establishes regulations for the continuation, abandonment, repair, expansion, and other aspects of nonconformities.

Overall, the chapter provides the legal basis and framework for implementing and administering the zoning code in alignment with the county's comprehensive plan and land use goals.

Article II Districts

- Kent County is proposing 12 zoning districts, including 6 districts in the State of Maryland's Critical Area. The 6 Critical Area districts have regulations mirroring similar districts outside the Critical Area.
- The Agricultural Zoning District (AZD) is intended to encourage agriculture and limit non-agricultural uses. The minimum lot size is 3/4 acre with well and septic or 1/2 acre with community sewage.
- The Resource Conservation District (RCD) has similar intent as AZD but is for the Critical Area. Minimum lot sizes are the same as AZD.
- The Rural Character District (RC) provides for rural residential lots and some commercial uses while maintaining rural character. Minimum lot size is 3/4 acre.
- The Critical Area Residential District (CAR) allows low density residential development in the Critical Area. Minimum lot size is 1/2 acre.
- The Community Residential District (CR) provides for single family homes and some businesses. Minimum lot size is 1/2 acre.
- The Village District (V) and Intense Village District (IV) aim to provide walkable, mixed use village development. V allows 8 units per acre and IV allows 12 units per acre for multi-family housing.
- The Commercial District (C) provides for highway-oriented commercial uses. The Commercial Critical Area District (CCA) mirrors C in the Critical Area.
- The Marine District (M) accommodates marinas and marine-related uses.
- The Employment Center District (EC) provides for office and light industrial uses. The Employment Center Critical Area Limited Development Area (ECCA-LDA) mirrors EC in the Critical Area.

Article III Uses

- The chapter provides detailed conditions that must be met for each permitted use in the various zoning districts. These <u>conditions</u> help ensure uses are compatible.
- Uses are designated as permitted by right, permitted by right on farms, permitted as accessory uses, or allowed by special exception. Special exceptions require review.
- Key uses defined include accessory dwellings, home occupations, agricultural uses, marinas, personal wireless facilities, solar energy systems, and wind energy systems.
- Accessory dwellings are allowed in certain districts but don't count toward density. Conditions ensure they remain subordinate to the primary residence.
- Home occupations have limits on size and extent to remain compatible with residential areas. Some minor home businesses can get a use permit.

- Animal husbandry uses like stables have locational and size requirements. Poultry houses and dairies have stricter controls.
- Marinas and marine commercial uses have conditions to limit impacts and improve water quality.
- Telecom towers require showing need and considering alternatives. Conditions address appearance, setbacks, etc.
- Solar energy systems have limits based on district and farm vs. utility scale. Larger systems require screening and protecting views.
- Wind energy systems have height limits and setback requirements based on tower height and district. approvals consider appearance and public views.

Article IV Processes

Overview

- The chapter covers the various review and approval processes for land use and development in Kent County, Maryland. This includes subdivisions, site plans, special exceptions, variances, waivers, permits, fees, enforcement, and historic preservation documentation.
- The processes aim to ensure development complies with the county's Comprehensive Plan and Land Use Ordinance. Review criteria promote public health, safety, and welfare.
- Applications are reviewed by the Technical Advisory Committee and approved by the Planning Commission, Planning Director, or Board of Appeals depending on the specific process.

Subdivisions and Site Plans

- Outlines minor and major subdivision and site plan processes. Minor projects have less impact and can be approved by Planning Director. Major projects require concept, preliminary, and final review and approval by Planning Commission.
- Details required submittals like narratives, previews, summaries, detailed documents and concluding materials for the various stages.
- Sets design standards related to site access, lighting, zoning, environment, layout, open space, roadways, etc. Additional standards for residential, small commercial, mixed use and large commercial/industrial projects.

Special Exceptions and Variances

- Special exceptions allow compatible presumed uses after review of criteria and site-specific impacts. Variances provide relief from code provisions.
- Administrative, zoning, critical area, floodplain, and stormwater variances have specific criteria. Special exceptions also have criteria.

Waivers and Permits

• Waivers allow alternative compliance and design flexibility. Building permits regulate construction. Outlines permit requirements.

Enforcement and Fees

• Vested authority, fines, and revocation procedures for code enforcement. Allows cost recovery fees.

Historic Preservation

• Requires photo documentation prior to issuing demolition permits on buildings over 75 years old. Aims to preserve historic character.

So, in summary, it establishes various review and approval processes to ensure development aligns with the county's long-range planning objectives, while providing flexibility and relief where warranted.

Article V Zoning Regulations

Overview

- The chapter establishes general zoning provisions as well as specific regulations for parking/loading, signage, and utility-scale solar facilities.
- The overall intent is to supplement the zoning districts and land uses outlined elsewhere to further guide development.

General Provisions

- Sets rules for accessory structures, maintaining minimum lot sizes, building height exceptions, yard requirements, and open space.
- Intends to maintain orderly development patterns and neighborhood character.

Parking and Loading

- Establishes flexible parking standards based on uses rather than fixed ratios. Allows shared parking and reductions.
- Outlines minimum dimensions for spaces, aisle widths, bicycle racks, and loading areas.
- Requires accessible parking spaces per ADA standards. Sets landscaping rules for larger lots.

Signage

- Regulates signs to balance business needs with community character and public safety. Contentneutral.
- Distinguishes permitted signs by type like ground, building, incidental. Limits number, sizes, heights, illumination.
- Streamlines rules so minor changes don't need permits. Grandfathers existing signs. Requires safety and maintenance.

Solar Facilities

- Utility-scale systems must meet setbacks and landscape buffering to limit visual impacts. Fencing, glare, and noise standards.
- Encourages pollinator habitat. Requires maintenance plans and bonds for decommissioning.

Overall, the regulations aim to facilitate development while minimizing impacts on surrounding areas. Let me know if you need any part of the summary expanded on further.

Article VI Environmental Regulations

• The section covers regulations for the Critical Area Program, Forest Conservation Act, Erosion & Sediment Control, Stormwater Management, and Floodplain Management.

- Critical Area Program establishes resource protection for the Chesapeake Bay and its tributaries. It designates areas as Resource Conservation Area, Limited Development Area, and Intensely Developed Area. Development standards apply in each area.
- Forest Conservation Act aims to conserve forests. It sets afforestation and reforestation requirements based on zoning district and amount of forest cleared. Forest mitigation, bonds, and protective devices are required.
- Erosion & Sediment Control requires permits for land disturbances over 5,000 sq ft. It establishes vegetative requirements, plan review process, and enforcement measures.
- Stormwater Management aims to maintain pre-development runoff characteristics through environmental site design (ESD) practices. It requires management plans, establishes design criteria, includes permit requirements, and sets inspection procedures.
- Floodplain Management regulates development in flood zones to minimize flood damage. It prohibits development in certain high-risk areas and sets elevation, anchoring, utility, and other construction requirements.

Article VII Definitions

- The chapter provides definitions for over 300 terms used in the zoning code. Defining these terms creates clarity and consistency in interpreting the code's provisions.
- Key terms related to residential uses are defined such as dwelling unit, single family dwelling, accessory dwelling, and more. Commercial, industrial, and agricultural terms are also defined.
- Environmental terms are defined including things like buffer, habitat, wetlands, waterways, floodplain, and others. These terms help interpret the environmental protection standards.
- Development process terms are defined like site plan, subdivision, variance, and so on. Procedural terms help understand the development review processes.
- Infrastructure terms like roads, right-of-way, utilities, and infrastructure components are defined.
- Signs, Wireless facilities, alternative energy, and many other topics have pertinent terms defined.
- Understanding these definitions is crucial to properly interpreting and applying the zoning code requirements to projects undergoing development and review.

SECTION 2 AGRICULTURAL ZONING DISTRICT (AZD)

2.1 STATEMENT OF INTENT

The purpose of the Agricultural Zoning District is to encourage the use of agricultural land for farming and other agricultural businesses and to limit the use of these lands for non-agricultural purposes. *Agriculture,* including animal husbandry <u>on properties at least 20 acres or larger in size</u>, is the preferred and primary use in the Agricultural Zoning District. In general, the District will consist of large contiguous areas predominantly devoted to *agriculture* or *forestry* and principally composed of Class I, II, and III *soils*. The District will contain some sensitive areas not well suited to *agriculture* to provide large contiguous areas. The sum of these areas consists of enough land to help maintain a <u>derived-demand</u> market for the necessary agricultural support services in the County. In addition, the District is to provide for *farm, home occupations,* and *cottage industries* that are compatible with *agriculture* as a means to further diversify the County's economy.




Figure 1: Diagram illustrating the desired, general character of the Agricultural Zoning District.

2.2 PERMITTED USES AND STRUCTURES

A *building* or land shall be used only for the following-uses and *structures*. Detailed limitations and standards for these uses may be found in Article III. <u>Administrative special exceptions are indicated by letter "A." "B" indicates exceptions that require only Board of Appeals review. All other exceptions require Planning Commission and Board of Appeals reviews per Article IV.</u>

Uses in Agricultural Zoning District (AZD)	٦t	٦t			
	Permitted by right	Permitted by right on <i>farm</i> s only	Special Exception	e –	Accessory Use on all properties
Article III lists requirements for	þγ	yd Vlnc	cep	<i>Us</i> Vlnc	US Der
permitted uses and conditions related	ted	ted 15 C	ъ́	Jry 15 C	ro Log
to special exceptions	nit	nitt arn	cial	essa	esso III p
	err	Permitted by on <i>farm</i> s only	be	Accessory Use on farms only	Accessory Use on all properti
Accessory dwelling unit		ШО	0)	× 0	X
Accessory farm buildings, including barns, cribs, stables,					~
sheds, tool rooms, shops, bins, tanks, and silos				Х	
Accessory farm dwellings				Х	
Accessory off-street parking and loading of non-commercial				~	
vehicles that have current licenses and are operable					Х
Accessory <i>off-street parking</i> of one commercial vehicle					Х
Accessory open or enclosed storage of <i>farm</i> materials,					~
products, equipment, fertilizer or chemicals, or vehicles,				х	
located at least 200 feet from all property lines				^	
Accessory <i>roadside stand</i> for the sale of <i>farm</i> products				Х	
Accessory residential storage structures with a ground floor				~	
area of more than <u>1,200</u> 2,000 square feet or a height that					
exceeds <u>17 feet</u> the height of the primary residential			А		
structure on parcels less than 5 acres					
Accessory structures in a front yard of through or corner lots			А		
Adaptive reuse of existing structures in AZD, located on			~		
parcels under 20 acres			<u>A</u>		
Adaptive reuse of <i>historic structures</i> for uses not otherwise					
listed			Х		
Accessory sheds on properties less than 20 acres in area			<u>A</u>		
Airports, landing fields, helistops, or heliports			X		
Agriculture	Х				
Agritourism on farms, defined in Article VII		X			
Animal husbandry, aquaculture		X			
Animal husbandry, farms, including horses		X			
Animal, husbandry, feedlot or confinement dairy		<u> </u>	<u>X</u>		
Animal husbandry, horses on non-farms			<u>X</u>		
Animal husbandry, limited livestock and fowl			X		
- annual husbarlary, infliced investock and form			Δ		

ARTICLE II. DISTRICTS

SECTION 2. AGRICULTURAL ZONING DISTRICT (AZD)

Uses in Agricultural Zoning District (AZD)	ght	ght	uc		S
Article III lists requirements for	Permitted by right	Permitted by right on <i>farm</i> s only	Special Exception	se Iv	<i>Accessory Use</i> on all properties
permitted uses and conditions related	d b	d b	хсе	y U on	у U ppe
to special exceptions	itte	itte 'ms	аlЕ	sor ms	<i>sor</i> pro
	Ľ	Permitted by on <i>farm</i> s only	eci	Accessory Use on farms only	<i>Accessory Use</i> on all properti
	Ре	Pe on	Sp	<i>Ac</i> on	<i>Ac</i> on
Animal husbandry, poultry houses on farms only			<u>X</u>		
Animal husbandry, special – backyard chickens					<u>X</u>
Animal husbandry, special – small sheep or goats					<u>X</u>
Animal husbandry, stable - private	X				
Animal husbandry, stable - commercial	X				
Appurtenant signs					Х
Aquaculture, including accessory processing and sales	×				
Assisted living facilities with five to eight beds			А		
Assisted living facilities with no more than four beds					Х
Camp, day or boarding, private or commercial, but not					
recreational vehicle or migrant labor camps, for the purpose	Х				
of conserving and enjoying the natural resources.					
Cemetery, including crematorium and mausoleum			Х		
Circus or carnival, midways and amusement parks, maze					
fields and other temporary recreational uses, for a specified	Х				
period					
Cottage industries, tradesmen and artisan shops			А		
Country inns			Х		
Country stores			Х		
Day care groups			А		
Day care homes					Х
Detached single family dwellings	Х				
Dog kennels, commercial					Х
Erosion and flood control structures	Х				
Excavationcontractor's yard			X		
Exposition center or fairgrounds			В		
Farm brewery, as defined by the State of Maryland	Х				
Farm employee housing			Х		
Feedlot or confinement dairy			X		
Golf courses, public or private			Х		
Greenhouses, wholesale or retail	Х				
Guest house, one, but not including mobile homes				Х	
Home occupations in main or accessory buildings					Х
Hunting blinds, pits, or preserves	Х				
Hunting trailer, one, temporary				Х	

Uses in Agricultural Zoning District (AZD)	Permitted by right	Permitted by right on <i>farm</i> s only	on		es
Article III lists requirements for	N N	iy r	epti	se V	<i>lse</i> ertie
permitted uses and conditions related	d b	ed b s or	XC	у L S or	γ L ope
to special exceptions	itte	itte rms	al E	soi	isor pr
	l u	Permitted by on <i>farm</i> s only	Special Exception	Accessory Use on farms only	Accessory Use on all properties
	Pe	Pe	Sp	Ac	Ac
Keeping, dairying or raising for sale of animals, fish, birds, or reptiles		×			
Keeping of backyard chickens					×
Livestock auction houses, located on farms in AZD	×		<u>X</u>		
Migrant labor camps			Х		
Mobile homes existing and in use as of January 16, 1996	Х				
More than four horses and mules on land less than 20 acres			×		
in size	v				
Multi-Family and Two-Family Dwellings, in AZD	X			V	
Parking of commercial vehicles on a farm			v	Х	
Personal wireless facility towers	V		Х		
Personal wireless facilities, collocated on existing towers	X				
Poultry houses in AZD and RCD	Х				
Poultry houses on parcels where the owner cannot handle the waste generated by the poultry houses			Х		
Private garages, swimming pools, game courts, and other					
customary residential outbuildings and structures					Х
Private schools			Х		
Public and private <i>forests</i> , wildlife reservations and similar			Λ		
conservation projects	Х				
Public and private parks and playgrounds for the purpose of	х				
conserving and enjoying natural resources.	^				
Public landings			В		
Public uses, buildings, and utilities			Х		
Railroad right of ways	Х				
Retreats			Х		
Rifle and pistol ranges			В		
Roadside stands					Х
Rural inns			Х		
Sand and gravel pits, including excavation or extraction			Х		
Sanitary landfill or rubblefill, public			Х		
Satellite dish, private, with an antenna of 3 feet or less in					х
diameter Satellite dish, private, with an antenna exceeding 3 feet in					
diameter					Х

Uses in Agricultural Zoning District (AZD)	ght	ght	n		s
Article III lists requirements for	Permitted by right	Permitted by right on <i>farm</i> s only	Special Exception	Use nly	Accessory Use on all properties
permitted uses and conditions related	ed	ed s o	Exc	ry (s o	ry (op
to special exceptions	litt	itt. rrm	ial I	sso Irm	<i>sso</i> I pr
	berm	Permitted by on <i>farm</i> s only	pec	Accessory Use on farms only	<i>Accessory Use</i> on all properti
Sawmills and mulching operations, temporary, for cutting		шо	0)	× 0	× 0
timber and landscaping materials grown on the premises	Х				
School buses, parked, limited to five				Х	
School buses, parked, limited to two					Х
Sewage sludge land application			¥		
Short-term vacation rentals (STVR)					X
Solar energy systems, small					X
Solar energy systems, utility scale			Х		
Stable, private	X				
Stable, public	×				
Storage of boats, campers, boat trailers, and camper trailers					Х
Structures for the buying, processing, and <u>/or</u> sale of animal					
products, commercial, located at least 600 feet from all			Х		
property lines					
Structures for the buying, processing, and <u>/or</u> sale of <u>non-</u>					
animal farm products related to agriculture no more than	Х				
10,000 square feet in floor area					
Structures for the buying, processing, and/or sale of non-					
animal farm products related to agriculture, over 10,000			В		
square feet in floor area but less than 50,000 square feet in			D		
area					
Temporary <i>MET Tower</i> of any height					Х
Veterinary hospitals or clinics and animal shelters	Х				
Waste management structures, where not otherwise				х	
stipulated in this Ordinance				~	
Wedding venues on farms with Board of Appeals approval			X		
Wind energy systems, small			Х		
Wind energy systems, small, accessory				Х	

2.3 DENSITY, AREA, HEIGHT, WIDTH AND YARD REQUIREMENTS

	STANDARD	
	DEVELOPMENT	DEVELOPMENT
STANDARDS FOR THE SUBDIVISION OF LOTS		
Gross density (dwelling units/acre)	0.033 (1/30) ^{1,6<u>7</u>}	0.1 (1/10)²
Minimum <i>lot</i> size		
 On-site individual septic system 	¾ acre	N/A
 Community sewage system 	1/2 acres	N/A
Maximum <i>lot</i> size	N/A	¾ acre
Minimum <i>lot width</i>	75 feet	N/A
Maximum <i>lot width</i>	N/A	75 feet
Maximum percentage of property in <i>lots</i>	10% ³	10%
Maximum <i>lots</i> fronting on existing public road	2 ⁴	N/A
STANDARDS FOR BUILDING AND STRUCTURE HE	IGHT, WIDTH, AND PLAC	EMENT
Minimum yard		
- Front (<i>primary road</i>)	100 feet	20 feet
- Front (all other <i>roads</i>)	75 feet	20 feet
- Side	15 feet	8 feet
- Rear	30 feet	10 feet
- Waterfront	100 feet	100 feet
- Accessory structures on farms in the side and	25 feet	25 feet
rear yard		
- Accessory residential structures in rear yard		
Side	<u>10 </u> 3 feet	3 feet
Rear	10 5 feet	5 feet
Maximum front yard	N/A	40 feet
Maximum <i>structure</i> height ⁵		
- Primary Residential or Agricultural structure	38 feet	38 feet
- Accessory Residential Structure (a special	Height of existing primary	
exception may be granted to exceed max)	residential structure	
- Fence height ⁶		
- Security	8 feet	8 feet
- Agricultural	5 feet	5 feet
- Ornamental		
Side and Rear	8 feet	8 feet
Front	4 feet	4 feet
Lot line setback from External Access Road	N/A	600 feet
Lot line setback from Protected Lands	N/A	600 feet
Maximum Enclave size	N/A	10 dwelling units
Minimum Enclave size	N/A	3 dwelling units
Maximum number of Enclaves	N/A	1 per parcel

FOOTNOTES

- 1 Accessory dwelling units do not count toward the density calculation <u>in AZD</u>.
- 2 Accessory dwelling units do not count toward the density calculation.
- 2 Parcels 100 acres or larger do not count toward the maximum developed percentage of the property.
- 3 Parcels created before December 3, 2002, do not count toward the two permitted road front parcels. The Planning Commission may waive this requirement, if the proposal meets the waiver requirements in this Ordinance.
- 4 Height of structures may be further restricted by the Kent County Airport Safety Requirements as defined in this Ordinance. Except in an area defined as the Kent County Airport Safety Area, the height limitations do not apply to: belfries; ornamental towers and spires; church spires; public monuments; commercial radio, personal wireless facility, and television towers less than 200 feet in height; stage towers or scenery lofts; tanks; conveyors; silos and corn dryers; elevator bulkheads; fire towers; water towers; stand pipes; and flag poles. Accessory structures on parcels less than 5 acres in size may not exceed 17 feet in height without a special exception.
- 5 Fences do not need to meet the yard requirements.
- 6 Agricultural Easement Program Nothing in this regulation shall limit the ability of a participant in the Agricultural Easement Program to convey real property impressed with an easement to his or her child provided the easement was recorded with the Kent County Clerk of Circuit Court prior to October 1, 2003.
- 1. Enclave Design Standards
 - (A) The purpose of the Enclave *development* pattern is to:
 - i. Minimize the loss of productive agricultural land; and
 - ii. Maintain the visual quality of the County's agricultural landscape.
 - (B) All plans should minimize the use of tillable soils for development and maximize the use of sloped and forested areas, which are otherwise less productive for agricultural uses.
 - (C) The design and location of the Enclave shall minimize the impacts to neighboring agricultural operations and hunting so as not to restrict the rights of adjacent landowners.
 - (D) The *applicant* must show that the agricultural land remaining after *subdivision* is suitable for a commercially viable agricultural enterprise.
 - (E) Enclaves shall be located so as to leave large blocks of open agricultural land throughout the Agricultural Zoning District.
 - (F) Access to the Enclave must be from a single internal road.

- (G) The appearance of an Enclave from an external public road shall be that of a grouping of *farm buildings* in that they are clustered together and obviously a use subsidiary to the prime use of the land – *agriculture*.
- (H) Landscaping that defines the access road along its entire length is desirable.
- (I) The Enclave shall be planned and designed as a single unit with careful consideration given to the relationship of *structures* to one another, landscaping, *buffering, screening, views, light and air, and internal circulation*.
- (J) Strong provision should be made for walking as opposed to vehicular connections within the Enclave.
- (K) Street widths, alignments, and parking should be carefully scaled to the size of the Enclave.
- (L) The *streetscape* of the Enclave should be designed in detail to avoid repetitious *setbacks*, driveways, elevations, and landscaping.
- (M) Where an Enclave incorporates an existing historic building, building heights, exterior features, and building arrangement should be harmonious with the historic structure. Street widths, alignments, and parking should be carefully scaled to the size of the Enclave.
- (N) Deed restrictions shall include language recognizing that the *lots* are in an agricultural area and refer to the right to *farm* law.

ARTICLE II. DISTRICTS SECTION 2. AGRICULTURAL ZONING DISTRICT (AZD)

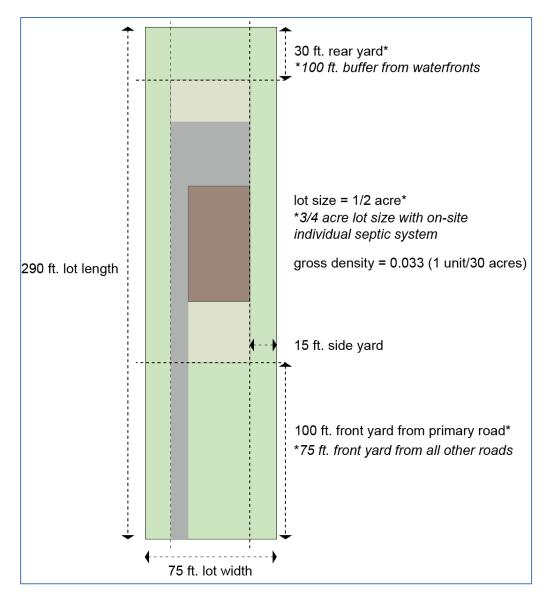


Figure 2: Regulatory diagram of a lot in the Agricultural Zoning District-(non-enclave). Figure 4 on right: Regulatory diagram of a lot in the Agricultural Zoning District (enclave).

*

SECTION 3 RESOURCE CONSERVATION DISTRICT (RCD)

3.1 STATEMENT OF INTENT

- 1. This district is intended to:
 - (A) Conserve, protect, and enhance the overall ecological values of the *Critical Area*, its biological productivity, and its diversity;
 - Provide adequate breeding, feeding, and wintering habitats for those wildlife populations that require the Chesapeake Bay, its tributaries, or coastal habitats to sustain populations of those species;
 - (C) Conserve the existing *developed woodlands* and *forests* for the water quality benefits that they provide; and
 - (D) Conserve the land and water resource base necessary to maintain and support such uses as *agriculture*, *forestry*, fisheries' activities, and *aquaculture*.
- 2. It includes areas characterized by *nature-dominated* environments (that is, *wetlands*, *forests*, abandoned fields) and resource-utilization activities (that is, *agriculture*, *forest*ry, fisheries' activities, or *aquaculture*).
- 3. <u>RCD is the Critical Area complementary district to the Agricultural Zoning District (AZD).</u> <u>Regulations are intended to mirror the AZD and provide for a Critical Area version of AZD.</u>



Figure 3: Diagram illustrating the desired character of the Resource Conservation District.

3.2 PERMITTED USES AND *STRUCTURE*S

A *building* or land shall be used only for the following-uses and *structures*. Detailed limitations and standards for these uses may be found in Article III. <u>Administrative special exceptions are indicated by letter "A." "B" indicates exceptions that require only Board of Appeals review. All other exceptions require Planning Commission and Board of Appeals reviews per Article IV.</u>

Uses in the Resource Conservation District (RCD)	t	t	<u>ر</u>		
Article III lists requirements for	Permitted by right	Permitted by right on <i>farm</i> s only	Special Exception	e –	<i>e</i> ties
permitted uses and conditions related	þγ	γd	cep	<i>Us</i> Unc	<i>Us</i> per
to special exceptions	ted	ted ns (Ex	ory ns (ory roj
	mit	mit arr	cial	ess arr	ess all p
	Peri	Permitted by on <i>farm</i> s only	Spe	Accessory Use on farms only	<i>Accessory Use</i> on all properties
Accessory dwelling unit					X
Accessory farm buildings, including barns, cribs, stables,				V	
sheds, tool rooms, shops, bins, tanks, and silos				Х	
Accessory farm dwellings				Х	
Accessory off-street parking and loading of non-commercial					V
vehicles that have current licenses and are operable					Х
Accessory off-street parking of one commercial vehicle					Х
Accessory open or enclosed storage of <i>farm</i> materials,					
products, equipment, fertilizer or chemicals, or vehicles,				Х	
located at least 200 feet from all property lines					
Accessory roadside stand for the sale of farm products				Х	
Accessory residential storage structures with a ground floor					
<i>area</i> of more than <u>1,200 2,000</u> square feet or a height that			А		
exceeds 17 feet the height of the primary residential			~		
structure on parcels less than 5 acres					
Accessory structures in the front yard requirement of			А		
waterfront parcels			~		
Accessory structures in front yard of a through or corner lot			А		
Adaptive reuse of <i>historic structures</i> for uses not otherwise			х		
listed			~		
Agriculture	Х				
Agritourism on farms, defined in Article VII			<mark>X</mark>		
Animal husbandry, aquaculture		<u>X</u>			
Animal husbandry, farms, including horses		<u>X</u>			
Animal husbandry, horses on non-farms			<u>X</u>		
Animal husbandry, special – backyard chickens					<u>X</u>
Animal husbandry, special – small sheep or goats					<u>X</u>
Animal husbandry, stable - private	<u>X</u>				
Animal husbandry, stable - commercial	<u>X</u>				
Appurtenant signs					Х

ARTICLE II. DISTRICTS SECTION 3. RESOURCE CONSERVATION DISTRICT (RCD)

Uses in the Resource Conservation District (RCD)	ght	ght	n		S
Article III lists requirements for	rig	, riβ	otio	e >	<i>i</i> tie,
permitted uses and conditions related	Permitted by right	Permitted by right on <i>farm</i> s only	Special Exception	Accessory Use on farms only	A <i>ccessory Use</i> on all properties
to special exceptions	ttec	ttec ms	Ê	sor) ms	ior) pro
	, E	mit far	ecia	cess far	all
	Per	Per on	Spe	<i>Acc</i> on	<i>Acc</i> on
Aquaculture, including accessory processing and sales	¥				
Camp, day or boarding, private or commercial, but not					
recreational vehicle or migrant labor camps, for the purpose	Х				
of conserving and enjoying the natural resources					
Campgrounds existing and in use as of August 1, 1989	Х				
Conference center			Х		
Existing Conference centers, resorts, retreats, hotels, and	v				
motels existing and in use as of August 1, 1989	X				
Convalescent, group, or homes for the aged if located in	х				
dwellings existing as of December 1, 1985	^				
Country Inn			Х		
Day care groups			Α		
Day care homes					Х
Detached single family dwellings	Х				
Existing permitted marinas in the Resource Conservation	х				
District	^				
Exposition center or fairgrounds			В		
Farm employee housing			<u>X</u>		
Golf courses, public or private			Х		
Home occupations in main or accessory buildings					Х
Hunting blinds, pits, or preservers	Х				
Hunting trailer, one, temporary				Х	
Keeping, dairying or raising for sale of animals, fish, birds, or		×			
reptiles		*			
Keeping of backyard chickens					×
Mobile homes existing and in use as of January 16, 1996	Х				
More than four horses and mules on land less than 20 acres			×		
in size			~		
Personal wireless facility towers			Х		
Personal wireless facilities, collocated on existing towers	Х				
Poultry houses in AZD and RCD	Х				
Private clubs			В		
Private garages, swimming pools, game courts, and other					х
customary residential outbuildings and structures					^
Private piers, community piers, and private shared piers					Х

ARTICLE II. DISTRICTS SECTION 3. RESOURCE CONSERVATION DISTRICT (RCD)

Uses in the Resource Conservation District (RCD)	ht	ht	۲		
Article III lists requirements for	rig	, rig	tio	01 -	ہ cies
permitted uses and conditions related	þγ	yd Vlno	cep	Us(Usu Dert
to special exceptions	ed	ts c	EX(yy Js c	rop
	nitt	nitt arn	cial	sssa	esso II p
	Permitted by right	Permitted by right on <i>farm</i> s only	Special Exception	Accessory Use on farms only	Accessory Use on all properties
Public and private <i>forests</i> , wildlife reservations and similar	v				
conservation projects	Х				
Public and private parks and playgrounds for the purpose of	V				
conserving and enjoying the natural resources.	Х				
Public landings			В		
Public uses, <i>building</i> s, and utilities			Х		
Railroad <i>right of way</i> s	Х				
Resorts			Х		
Retreats			Х		
Roadside stands					Х
Sand and gravel pits, including excavation or extraction			Х		
Satellite dish, private, with an antenna exceeding 3 feet in					х
diameter					^
Satellite dish, private, with an antenna of 3 feet or less in					х
diameter					^
School buses, parked, limited to two					Х
Short-term vacation rentals (STVR)					<u>X</u>
Solar energy systems, small					Х
Solar energy systems, utility scale		Х			
Stable, private	×				
Stable, public	×				
Storage of boats, campers, boat trailers, and camper trailers					Х
Temporary MET Tower of any height					Х
Tie-out pilings of private piers, community piers, and private			Х		
shared piers			~		
Waste management structures, where not otherwise				х	
stipulated in this Ordinance					
Wind energy systems, small			Х		
Wind energy systems, small, accessory				Х	

3.3 DENSITY, AREA, HEIGHT, WIDTH AND YARD REQUIREMENTS

STANDARDS FOR THE SUBDIVISION OF LOTS						
Gross density (dwelling units/ac)	1 dwelling unit per 20 acres ¹					
Minimum <i>lot</i> size						
- On-site individual septic system	¾ acre					
- Community sewage system	½ acre					
Minimum <i>lot width</i>	75 feet					
STANDARDS FOR BUILDING AND STRUCTURE HEIGHT, WIDTH, AND PLACEMENT						
Minimum yard						
- Front	50 feet					
- Side	15 feet					
- Rear	30 feet					
- Shoreline cliff	1.5 x <i>cliff height</i> + 20 feet					
- Waterfront	Minimum 100-foot buffer					
- Accessory structures on farms in the side and rear yard	25 feet					
- Accessory residential structures in rear yard						
Side	3 <u>10</u> feet					
Rear	5 <u>10</u> feet					
Maximum structure height ²						
- Primary Residential or Agricultural structure	38 feet					
- Accessory Residential Structure (a special exception	Height of existing primary					
may be granted to exceed max)	residential structure					
- Fence height ³						
- Security	8 feet					
- Agricultural	5 feet					
- Ornamental						
Side and Rear	8 feet					
Front	4 feet					

- 1 Parcels of more than one acre improved by more than one dwelling unit, existing as of December 1, 1985, may be subdivided into parcels of land not less than one-half (½) acre each for each dwelling unit situated on the one-half (½) acre, or more, being subdivided. Accessory dwelling units that comply with Article III do not count toward the density calculation.
- 2 Except in an area defined as the Kent County *Airport* Safety Area, the height limitations do not apply to: belfries; ornamental towers and spires; church spires; public monuments; commercial radio, personal wireless facility, and television towers less than 200 feet in height; stage towers or scenery lofts; tanks; conveyors; silos and corn dryers; elevator bulkheads; fire towers; water towers; standpipes; and flag poles.
- 3 Fences do not need to meet the yard requirements.

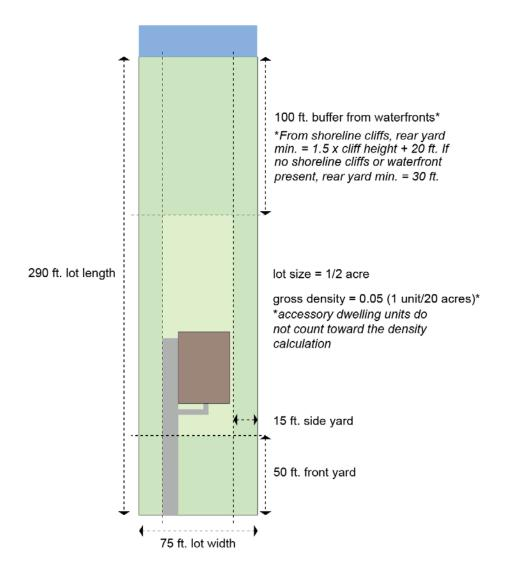


Figure 4: Regulatory diagram of a lot in the Resource Conservation District.

SECTION 2 AGRICULTURAL ZONING DISTRICT (AZD)

2.1 STATEMENT OF INTENT

The purpose of the Agricultural Zoning District is to encourage the use of agricultural land for farming and other agricultural businesses and to limit the use of these lands for non-agricultural purposes. *Agriculture,* including animal husbandry on properties at least 20 acres or larger in size, is the preferred and primary use in the Agricultural Zoning District. In general, the District will consist of large contiguous areas predominantly devoted to *agriculture* or *forestry* and principally composed of Class I, II, and III *soils*. The District will contain some sensitive areas not well suited to *agriculture* to provide large contiguous areas. The sum of these areas consists of enough land to help maintain a derived-demand market for the necessary agricultural support services in the County. In addition, the District is to provide for *farm, home occupations,* and *cottage industries* that are compatible with *agriculture* as a means to further diversify the County's economy.




Figure 1: Diagram illustrating the desired, general character of the Agricultural Zoning District.

2.2 PERMITTED USES AND STRUCTURES

A *building* or land shall be used only for the following. Detailed limitations and standards for these uses may be found in Article III. Administrative special exceptions are indicated by letter "A." "B" indicates exceptions that require only Board of Appeals review. All other exceptions require Planning Commission and Board of Appeals reviews per Article IV.

Uses in Agricultural Zoning District (AZD)	ight	ight	uo		es
Article III lists requirements for	Permitted by right	Permitted by right on <i>farm</i> s only	Special Exception	Accessory Use on farms only	Accessory Use on all properties
permitted uses and conditions related	ted	ted ns (ΕX	ory ns (<i>ory</i> proj
to special exceptions	mit	mit farr	ccia	ess farr	ess all p
	Per	Per	Spe	<i>Acc</i> on	Acc
Accessory dwelling unit					Х
Accessory farm buildings, including barns, cribs, stables,				х	
sheds, tool rooms, shops, bins, tanks, and silos				^	
Accessory farm dwellings				Х	
Accessory off-street parking and loading of non-commercial					х
vehicles that have current licenses and are operable					^
Accessory off-street parking of one commercial vehicle					Х
Accessory open or enclosed storage of <i>farm</i> materials,					
products, equipment, fertilizer or chemicals, or vehicles,				Х	
located at least 200 feet from all property lines					
Accessory roadside stand for the sale of farm products				Х	
Accessory residential storage <i>structures</i> with a ground <i>floor</i>					
area of more than 2,000 square feet or a height that exceeds			А		
the height of the primary residential structure on parcels less			~		
than 5 acres					
Accessory structures in a front yard of through or corner lots			А		
Adaptive reuse of existing structures in AZD, located on			А		
parcels under 20 acres			~		
Adaptive reuse of <i>historic structures</i> for uses not otherwise			Х		
listed			Λ		
Accessory sheds on properties less than 20 acres in area			А		
Airports, landing fields, helistops, or heliports			Х		
Agriculture	Х				
Agritourism on farms, defined in Article VII		Х			
Animal husbandry, aquaculture		Х			
Animal husbandry, farms, including horses		Х			
Animal, husbandry, feedlot or confinement dairy			Х		
Animal husbandry, horses on non-farms			Х		
Animal husbandry, limited livestock and fowl			Х		

ARTICLE II. DISTRICTS

SECTION 2. AGRICULTURAL ZONING DISTRICT (AZD)

Uses in Agricultural Zoning District (AZD)	tht	ţht	ç		(0
	Permitted by right	Permitted by right on <i>farm</i> s only	Special Exception	e >	Accessory Use on all properties
Article III lists requirements for	d b	لط لا onl	cel	ט ׳ Ino	, Us per
permitted uses and conditions related	ttec	ttec ms	Ê	iory ms	ior) pro
to special exceptions	mit	Permitted by on <i>farm</i> s only	cia	Accessory Use on farms only	Accessory Use on all properti
	Per	Per on _	Spe	Accessory Use on farms only	<i>Acc</i> on
Animal husbandry, poultry houses on farms only			Х		
Animal husbandry, special – backyard chickens					Х
Animal husbandry, special – small sheep or goats					Х
Animal husbandry, stable - private	Х				
Animal husbandry, stable - commercial	Х				
Appurtenant signs					Х
Assisted living facilities with five to eight beds			А		
Assisted living facilities with no more than four beds					Х
Camp, day or boarding, private or commercial, but not					
recreational vehicle or migrant labor camps, for the purpose	Х				
of conserving and enjoying the natural resources.					
Cemetery, including crematorium and mausoleum			Х		
Circus or carnival, midways and amusement parks, maze					
fields and other temporary recreational uses, for a specified	Х				
period					
Cottage industries, tradesmen and artisan shops			А		
Country inns			Х		
Country stores			Х		
Day care groups			А		
Day care homes					Х
Detached single family dwellings	Х				
Dog kennels, commercial					Х
Erosion and flood control structures	Х				
Exposition center or fairgrounds			В		
Farm brewery, as defined by the State of Maryland	Х				
Farm employee housing			Х		
Golf courses, public or private			Х		
Greenhouses, wholesale or retail	Х				
Guest house, one, but not including mobile homes				Х	
Home occupations in main or accessory buildings					Х
Hunting blinds, pits, or preserves	Х				
Hunting trailer, one, temporary				Х	
Livestock auction houses, located on farms in AZD			Х		
Migrant labor camps			Х		
Mobile homes existing and in use as of January 16, 1996	Х				
Multi-Family and Two-Family Dwellings, in AZD	Х				

ARTICLE II. DISTRICTS

SECTION 2. AGRICULTURAL ZONING DISTRICT (AZD)

Uses in Agricultural Zoning District (AZD)	ц	٦t	_		
	rigi	rigł ′	tior	01 2	ہ cies
Article III lists requirements for	þγ	hy Vlno	cep	Usu VInd	Usi
permitted uses and conditions related	ted	ted 15 C	Ж	Jry 15 C	<i>rop</i>
to special exceptions	nitt	nitt arn	cial	esso arn	esse II p
	Permitted by right	Permitted by right on <i>farm</i> s only	Special Exception	Accessory Use on farms only	Accessory Use on all properties
Parking of commercial vehicles on a farm				Х	
Personal wireless facility towers			Х		
Personal wireless facilities, collocated on existing towers	Х				
Poultry houses	Х				
Poultry houses on parcels where the owner cannot handle			Х		
the waste generated by the poultry houses			^		
Private garages, swimming pools, game courts, and other					х
customary residential outbuildings and structures					^
Private schools			Х		
Public and private <i>forests</i> , wildlife reservations and similar	x				
conservation projects	X				
Public and private parks and playgrounds for the purpose of	x				
conserving and enjoying natural resources.	^				
Public landings			В		
Public uses, buildings, and utilities			Х		
Railroad right of ways	Х				
Retreats			Х		
Rifle and pistol ranges			В		
Roadside stands					Х
Rural inns			Х		
Sand and gravel pits, including <i>excavation</i> or extraction			Х		
Sanitary landfill or rubblefill, public			Х		
Satellite dish, private, with an antenna of 3 feet or less in					v
diameter					Х
Satellite dish, private, with an antenna exceeding 3 feet in					х
diameter					^
Sawmills and mulching operations, temporary, for cutting	x				
timber and landscaping materials grown on the premises	^				
School buses, parked, limited to five				Х	
School buses, parked, limited to two					Х
Short-term vacation rentals (STVR)					Х
Solar energy systems, small					Х
Solar energy systems, utility scale			Х		
Storage of boats, campers, boat trailers, and camper trailers					Х

Uses in Agricultural Zoning District (AZD) Article III lists requirements for permitted uses and conditions related to special exceptions	Permitted by right	Permitted by right on <i>farm</i> s only	Special Exception	Accessory Use on farms only	Accessory Use on all properties
<i>Structures</i> for the buying, processing, and/or sale of animal products, commercial, located at least 600 feet from all property lines			х		
<i>Structures</i> for the buying, processing, and/or sale of non- animal farm products related to <i>agriculture</i> no more than 10,000 square feet in floor area	x				
<i>Structures</i> for the buying, processing, and/or sale of non- animal <i>farm</i> products related to <i>agriculture</i> , over 10,000 square feet in floor area but less than 50,000 square feet in area			В		
Temporary <i>MET Tower</i> of any height					Х
Veterinary hospitals or clinics and animal shelters	Х				
Waste management <i>structures</i> , where not otherwise stipulated in this Ordinance				х	
Wedding venues on farms with Board of Appeals approval			Х		
Wind energy systems, small			Х		
Wind energy systems, small, accessory				Х	

2.3 DENSITY, AREA, HEIGHT, WIDTH AND YARD REQUIREMENTS

	STANDARD	
	DEVELOPMENT	
STANDARDS FOR THE SUBDIVISION OF LOTS		
Gross density (dwelling units/acre)	0.033 (1/30) ^{1,7}	
Minimum <i>lot</i> size		
- On-site individual septic system	¾ acre	
 Community sewage system 	1/2 acres	
Maximum <i>lot</i> size	N/A	
Minimum <i>lot width</i>	75 feet	
Maximum <i>lot width</i>	N/A	
Maximum percentage of property in <i>lots</i>	10% ³	
Maximum <i>lots</i> fronting on existing public road	24	
STANDARDS FOR BUILDING AND STRUCTURE HE	GHT, WIDTH, AND PLACE	MENT
Minimum yard		
- Front (<i>primary road</i>)	100 feet	
- Front (all other <i>roads</i>)	75 feet	
- Side	15 feet	
- Rear	30 feet	
- Waterfront	100 feet	
- Accessory structures on farms in the side and	25 feet	
rear yard		
- Accessory residential structures in rear yard		
Side	10 feet	
Rear	10 feet	
Maximum <i>front yard</i>	N/A	
Maximum <i>structure</i> height ⁵		
- Primary Residential or Agricultural structure	38 feet	
- Accessory Residential Structure (a special	Height of existing primary	
exception may be granted to exceed max)	residential structure	
- Fence height ⁶		
- Security	8 feet	
- Agricultural	5 feet	
- Ornamental		
Side and Rear	8 feet	
Front	4 feet	
Lot line setback from External Access Road	N/A	
Lot line setback from Protected Lands	N/A	
Maximum Enclave size	N/A	
Minimum Enclave size	N/A	
Maximum number of Enclaves	N/A	

FOOTNOTES

- 1 Accessory dwelling units do not count toward the density calculation in AZD.
- 2 Parcels 100 acres or larger do not count toward the maximum developed percentage of the property.
- 3 Parcels created before December 3, 2002, do not count toward the two permitted road front parcels. The Planning Commission may waive this requirement, if the proposal meets the waiver requirements in this Ordinance.
- 4 Height of structures may be further restricted by the Kent County *Airport* Safety Requirements as defined in this Ordinance. Except in an area defined as the Kent County Airport Safety Area, the height limitations do not apply to: belfries; ornamental towers and spires; church spires; public monuments; commercial radio, personal wireless facility, and television towers less than 200 feet in height; stage towers or scenery lofts; tanks; conveyors; silos and corn dryers; elevator bulkheads; fire towers; water towers; stand pipes; and flag poles.
- 5 Fences do not need to meet the yard requirements.
- 6 Agricultural Easement Program Nothing in this regulation shall limit the ability of a participant in the Agricultural Easement Program to convey real property impressed with an easement to his or her child provided the easement was recorded with the Kent County Clerk of Circuit Court prior to October 1, 2003.

ARTICLE II. DISTRICTS SECTION 2. AGRICULTURAL ZONING DISTRICT (AZD)

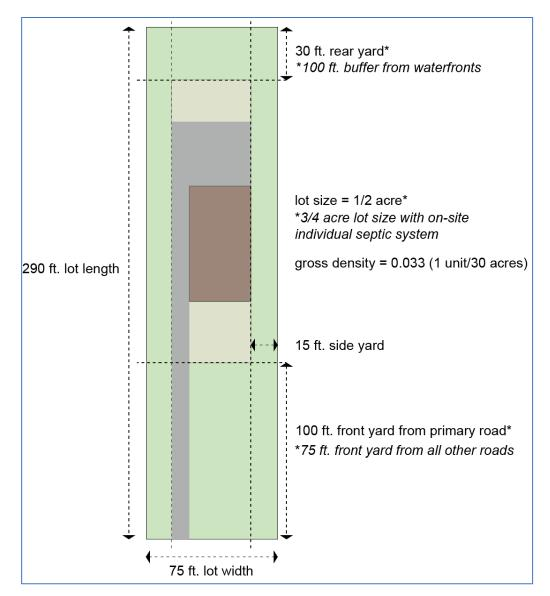


Figure 2: Regulatory diagram of a lot in the Agricultural Zoning District.

*

SECTION 3 RESOURCE CONSERVATION DISTRICT (RCD)

3.1 STATEMENT OF INTENT

- 1. This district is intended to:
 - (A) Conserve, protect, and enhance the overall ecological values of the *Critical Area*, its biological productivity, and its diversity;
 - (B) Provide adequate breeding, feeding, and wintering habitats for those wildlife populations that require the Chesapeake Bay, its tributaries, or coastal habitats to sustain populations of those species;
 - (C) Conserve the existing *developed woodlands* and *forests* for the water quality benefits that they provide; and
 - (D) Conserve the land and water resource base necessary to maintain and support such uses as *agriculture*, *forestry*, fisheries' activities, and *aquaculture*.
- 2. It includes areas characterized by *nature-dominated* environments (that is, *wetlands*, *forests*, abandoned fields) and resource-utilization activities (that is, *agriculture*, *forestry*, fisheries' activities, or *aquaculture*).
- 3. RCD is the Critical Area complementary district to the Agricultural Zoning District (AZD). Regulations are intended to mirror the AZD and provide for a Critical Area version of AZD.



Figure 3: Diagram illustrating the desired character of the Resource Conservation District.

3.2 PERMITTED USES AND *STRUCTURE*S

A *building* or land shall be used only for the following. Detailed limitations and standards for these uses may be found in Article III. Administrative special exceptions are indicated by letter "A." "B" indicates exceptions that require only Board of Appeals review. All other exceptions require Planning Commission and Board of Appeals reviews per Article IV.

Uses in the Resource Conservation District (RCD)	ht	ht	c		
Article III lists requirements for	Permitted by right	Permitted by right on <i>farm</i> s only	Special Exception	e S	<i>cessory Use</i> all properties
permitted uses and conditions related	l by	Permitted by on <i>farm</i> s only	cep	Accessory Use on farms only	, Us per
to special exceptions	tec	ttec ms	ΕÀ	ory ns	ory oro
	, Bi	'mit farı	scia	cess fari	ess all _l
	Per	Per on	Spe	Acc on_	<i>Accessory Use</i> on all properti
Accessory dwelling unit					Х
Accessory farm buildings, including barns, cribs, stables,				v	
sheds, tool rooms, shops, bins, tanks, and silos				Х	
Accessory farm dwellings				Х	
Accessory off-street parking and loading of non-commercial					х
vehicles that have current licenses and are operable					^
Accessory off-street parking of one commercial vehicle					Х
Accessory open or enclosed storage of <i>farm</i> materials,					
products, equipment, fertilizer or chemicals, or vehicles,				Х	
located at least 200 feet from all property lines					
Accessory <i>roadside stand</i> for the sale of <i>farm</i> products				Х	
Accessory residential storage <i>structures</i> with a ground <i>floor</i>					
area of more than 2,000 square feet or a height that exceeds			А		
the height of the primary residential structure on parcels less			A		
than 5 acres					
Accessory structures in the front yard requirement of			А		
waterfront parcels			~		
Accessory structures in front yard of a through or corner lot			А		
Adaptive reuse of <i>historic structures</i> for uses not otherwise			х		
listed			~		
Agriculture	Х				
Agritourism on farms, defined in Article VII			Х		
Animal husbandry, aquaculture		Х			
Animal husbandry, farms, including horses		Х			
Animal husbandry, horses on non-farms			Х		
Animal husbandry, special – backyard chickens					Х
Animal husbandry, special – small sheep or goats					Х
Animal husbandry, stable - private	Х				
Animal husbandry, stable - commercial	Х				
Appurtenant signs					Х

ARTICLE II. DISTRICTS SECTION 3. RESOURCE CONSERVATION DISTRICT (RCD)

Uses in the Resource Conservation District (RCD)					
Uses in the Resource conservation District (RCD)	ht	ht	c		
Article III lists requirements for	гі Вi	, rig	tio	01 5	ries
permitted uses and conditions related	þγ	λq lu	cep	Use unly	Use
	Permitted by right	Permitted by right on <i>farm</i> s only	Special Exception	Accessory Use on farms only	Accessory Use on all properties
to special exceptions	nitt	nitt arm	ial	ssc	ssc II pi
	eru	ern n <i>fc</i>	эес	cce n fc	<i>cce</i> n al
	ď	9. 0	SF	A OI	A OI
Camp, day or boarding, private or commercial, but not					
recreational vehicle or migrant labor camps, for the purpose	Х				
of conserving and enjoying the natural resources					
Campgrounds existing and in use as of August 1, 1989	Х				
Conference center			Х		
Existing Conference centers, resorts, retreats, hotels, and	x				
motels existing and in use as of August 1, 1989	^				
Convalescent, group, or homes for the aged if located in	x				
dwellings existing as of December 1, 1985	^				
Country Inn			Х		
Day care groups			А		
Day care homes					Х
Detached single family dwellings	Х				
Existing permitted marinas	Х				
Exposition center or fairgrounds			В		
Farm employee housing			Х		
Golf courses, public or private			Х		
Home occupations in main or accessory buildings					Х
Hunting blinds, pits, or preservers	Х				
Hunting trailer, one, temporary				Х	
Mobile homes existing and in use as of January 16, 1996	Х				
Personal wireless facility towers			Х		
Personal wireless facilities, collocated on existing towers	Х				
Poultry houses	Х				
Private clubs			В		
Private garages, swimming pools, game courts, and other					V
customary residential outbuildings and structures					Х
Private piers, community piers, and private shared piers					Х
Public and private <i>forests</i> , wildlife reservations and similar					
conservation projects	X				
Public and private parks and playgrounds for the purpose of	v				
conserving and enjoying the natural resources.	X				
Public landings			В		
Public uses, <i>building</i> s, and utilities			Х		
Railroad right of ways	Х				
Resorts			Х		

ARTICLE II. DISTRICTS SECTION 3. RESOURCE CONSERVATION DISTRICT (RCD)

Uses in the Resource Conservation District (RCD)	ght	ght	u		S
Article III lists requirements for	/ rig	∕ ri	ptic	$e_{o} \geq$	se tie
permitted uses and conditions related	Permitted by right	Permitted by right on <i>farm</i> s only	ce	Accessory Use on farms only	A <i>ccessory Use</i> on all properties
to special exceptions	ttec	ttec ms	Ĥ	sm Sm	ior) pro
	, E	mit far	scia	far	ess all
	Per	Per on	Special Exception	Accessory Use on farms only	<i>Acc</i> on
Retreats			Х		
Roadside stands					Х
Sand and gravel pits, including excavation or extraction			Х		
Satellite dish, private, with an antenna exceeding 3 feet in					Х
diameter					^
Satellite dish, private, with an antenna of 3 feet or less in					х
diameter					^
School buses, parked, limited to two					Х
Short-term vacation rentals (STVR)					Х
Solar energy systems, small					Х
Solar energy systems, utility scale		Х			
Storage of boats, campers, boat trailers, and camper trailers					Х
Temporary MET Tower of any height					Х
Tie-out pilings of private piers, community piers, and private			х		
shared <i>piers</i>			^		
Waste management structures, where not otherwise				Х	
stipulated in this Ordinance				^	
Wind energy systems, small			Х		
Wind energy systems, small, accessory				Х	

3.3 DENSITY, AREA, HEIGHT, WIDTH AND YARD REQUIREMENTS

STANDARDS FOR THE SUBDIVISION OF LOTS					
Gross density (dwelling units/ac)	1 dwelling unit per 20 acres ¹				
Minimum <i>lot</i> size					
- On-site individual septic system	¾ acre				
- Community sewage system	½ acre				
Minimum <i>lot width</i>	75 feet				
STANDARDS FOR BUILDING AND STRUCTURE HEIGHT, WIDTH, AND PLACEMENT					
Minimum yard					
- Front	50 feet				
- Side	15 feet				
- Rear	30 feet				
- Shoreline cliff	1.5 x <i>cliff height</i> + 20 feet				
- Waterfront	Minimum 100-foot buffer				
- Accessory structures on farms in the side and rear yard	25 feet				
- Accessory residential structures in rear yard					
Side	10 feet				
Rear	10 feet				
Maximum <i>structure</i> height ²					
- Primary Residential or Agricultural structure	38 feet				
- Accessory Residential Structure (a special exception	Height of existing primary				
may be granted to exceed max)	residential structure				
- Fence height ³					
- Security	8 feet				
- Agricultural	5 feet				
- Ornamental					
Side and Rear	8 feet				
Front	4 feet				

- 1 Parcels of more than one acre improved by more than one dwelling unit, existing as of December 1, 1985, may be subdivided into parcels of land not less than one-half (½) acre each for each dwelling unit situated on the one-half (½) acre, or more, being subdivided. Accessory dwelling units that comply with Article III do not count toward the density calculation.
- 2 Except in an area defined as the Kent County *Airport* Safety Area, the height limitations do not apply to: belfries; ornamental towers and spires; church spires; public monuments; commercial radio, personal wireless facility, and television towers less than 200 feet in height; stage towers or scenery lofts; tanks; conveyors; silos and corn dryers; elevator bulkheads; fire towers; water towers; standpipes; and flag poles.
- 3 Fences do not need to meet the yard requirements.




Figure 4: Regulatory diagram of a lot in the Resource Conservation District.