

1

County Commissioners Hearing Room

400 High Street Chestertown, Maryland

AGENDA

Monday, September 19, 2022 5:00 p.m.

Members of the public are welcome to attend meetings in person or listen to the meeting via the audio-only phone number and conference identification number listed below.

- 1. Dial 1-872-239-8359
- 2. Enter Conference ID: 812 618 871#

Members of the public are asked to mute their phones/devices, until the Commission Chair opens the floor for comment.

MINUTES

August 15, 2022

APPLICATIONS FOR REVIEW:

- 22-51 Mark Vansant Variance Front Yard Setback 21542 East Sharp Street - Fifth Election District - Critical Area Residential (CAR) and Village (V)
- 22-54 Mary Lou Hurtt Special Exception Adaptive Use of an Historic Structure 32762 Galena Sassafras Road - First Election District - Resource Conservation District (RCD) and Rural Residential (RR)
- 22-55 Andrew and Emily Kaiser Buffer Variance -- Addition to Existing Dwelling 24212 Comegys Bight Lane – Seventh Election District – Resource Conservation District (RCD)
- 22-42 25809a Still Pond Neck, LLC Special Exception Utility-Scale Solar in the AZD 26001 Still Pond Neck Road – Third Election District – Agricultural Zoning District (AZD)
- 22-73 Richard and Donna Wadsley Appeal of Zoning Administrator's Decision Long Cove Court – Fifth Election District – Critical Area Residential (CAR) Review of this application has been deferred to October's meeting at the request of the applicant.

GENERAL DISCUSSION

ADJOURN

APPLICANT OR REPRESENTATIVE MUST BE PRESENT

APPLICANTS ARRIVING MORE THAN 10 MINUTES AFTER THE SCHEDULED HEARING WILL NOT BE HEARD AND WILL BE RESCHEDULED AT THE APPLICANT'S EXPENSE.

Meetings are conducted in Open Session unless otherwise indicated. All or part of the Board of Appeals meetings can be held in closed session under the authority of the MD Open Meetings Law by vote of the members. Breaks are at the call of the Chairman. Meetings are subject to audio and video recordings.

All applications will be given the time necessary to assure full public participation and a fair and complete review of all projects. Agenda items are subject to change due to cancellations.

Other business without assigned times may be discussed during the meeting.



Board of Zoning Appeals Department of Planning, Housing, and Zoning

MINUTES

Meeting:	Kent County Board of Zoning Appeals
Date:	August 15, 2022
Time:	5:00 P.M.
Location:	County Commissioners Hearing Room, 400 High Street, Chestertown, Maryland

Agenda Item	Sitting for the Board	Action Taken	Vote
 22-28 Rayenne Chen – Buffer Variance The applicant is requesting a variance to demolish an existing principal dwelling, associated improvements, and construct a new principal dwelling and associated improvements within the 100-foot shoreline buffer. The property is located at 4833 Deep Point Drive, Chestertown. The Kent County Planning Commission forwarded a favorable recommendation to the Board of Appeals in regard to this application. Applicant/Representative David Mallon, representative of the property owner, was sworn in and presented a summary of the case. Rayenne Chen, property owner, was sworn in and presented a closing statement. Public Comment Four letters of correspondence were received in favor of this application. 	Dr. Albert Townshend, Chairman Joan Horsey, Member David Hill, Alternate Member Mr. Christopher Drummond, Attorney for the Board Campbell Safian, Clerk	Ms. Horsey moved to approve the application by Rayenne Chen for a buffer variance to demolish, reconfigure, and rebuild a single- family dwelling along with a surrounding porch, and walks and steps; to remove the existing sheds, brick patios and walk, wooden ramp, and fence; to reconfigure the existing gravel drive; and to upgrade the septic system at 4833 Deep Point Drive in the Seventh Election District. The buffer variance approval is contingent upon the following conditions: A Buffer Mitigation/Enhancement Plan is submitted for review and approval, the historic "Grieb Log Smokehouse" is relocated to a place outside of the buffer, and the septic system update is approved by the Kent County Health Department. The variance will lapse after the expiration of two years if no substantial construction in accordance with the plans herein presented occurs. The motion was seconded by Mr. Hill; the motion passed with all in favor.	Unanimous Approval
	DRAFT		

Agenda Item	Sitting for the Board	Action Taken	Vote ³
Agenda Item 22-47 Fred and Linda Lint – Variance The applicants are requesting a variance of 7.5 feet from the 15-foot side yard setback to construct an attached garage. The property is located at 13910 Swantown Creek Road, Galena. The Kent County Planning Commission forwarded a favorable recommendation to the Board of Appeals in regard to this application. Applicant/Representative Fred Lint, property owner, was sworn in and presented a summary of the case. Public Comment No correspondence was received on this application. Planning Staff Mark Carper, LEED Green Associate, Associate Planner, was sworn in.	Sitting for the Board Dr. Albert Townshend, Chairman Joan Horsey, Member John Massey, Member Mr. Christopher Drummond, Attorney for the Board David Hill, Member (observing) Campbell Safian, Clerk	Action Taken Mr. Massey moved to approve the application by Fred and Linda Lint for a variance of 7.5 feet from the 15- foot side yard setback to construct an attached garage at 13910 Swantown Creek Road. A buffer mitigation at 1:1 for temporary disturbance and at 3:1 for permanent disturbance are the conditions required for the approval of this variance. The motion was seconded by Ms. Horsey; the motion passed with all in favor.	Vote3 Unanimous Approval
	DRAFT		

Agenda Item	Sitting for the Board	Action Taken	Vote ⁴
 22-38 Gary Mundrake – Buffer Variance The applicant is requesting a variance to construct an 8' 1" by 8' 6" wooden deck and stairs, of which 49 square feet will be within the 100-foot buffer. Construction will be on the side of the home and will not advance toward the waterfront. The property is located at 4884 Skinners Neck Road, Rock Hall. The Kent County Planning Commission forwarded a favorable recommendation to the Board of Appeals in regard to this application. <u>Applicant/Representative</u> Buck Nickerson, LS, representative of the property owner, was sworn in and presented a summary of the case. <u>Public Comment</u> No correspondence was received on this application. <u>Planning Staff</u> Carla Gerber, AICP, Deputy Director of Planning, was sworn in. 	Dr. Albert Townshend, Chairman Joan Horsey, Member John Massey, Member Mr. Christopher Drummond, Attorney for the Board David Hill, Member (observing) Campbell Safian, Clerk	Ms. Horsey moved to approve the application by Gary Mundrake for a buffer variance to add a small deck and set of steps at 4884 Skinners Neck Road in the Fifth Election District. The applicant must complete a Buffer Mitigation Plan at a rate of 3:1 mitigation for disturbance within the buffer. The variance will lapse after the expiration of one year if no substantial construction in accordance with the plans herein presented occurs. The motion was seconded by Mr. Massey; the motion passed with all in favor.	Unanimous Approval
	DRAFT		

Agenda Item	Sitting for the Board	Action Taken	Vote ⁵
 22-39 Robert L. Hindman – Variance The applicant is requesting a variance to allow for the construction of a driveway through approximately 713 square feet of slopes greater than 15%. The proposed development of this 3.103-acre property is for a single-family residence. The property is located east and south of Belchester Road near Kennedyville. The Kent County Planning Commission forwarded a favorable recommendation to the Board of Appeals in regard to this application. <u>Applicant/Representative</u> Kevin Shearon, P.E., LEED AP, representative of the property owner, was sworn in and presented a summary of the case. <u>Public Comment</u> No correspondence was received on this application. <u>Planning Staff</u> Mark Carper, LEED Green Associate, Associate Planner, was sworn in. 	Dr. Albert Townshend, Chairman Joan Horsey, Member John Massey, Member Mr. Christopher Drummond, Attorney for the Board David Hill, Member (observing) Campbell Safian, Clerk	Mr. Massey moved to approve the application by Robert Hindman for a slope variance. The property is located east and south of Belchester Road near Kennedyville in the Second Election District. The variance will allow for the construction of a driveway through approximately 713 square feet of slopes greater than 15%. The following conditions are applied: 3:1 mitigation for disturbance of the steep slopes and the variance will lapse after the expiration of one year if no substantial construction in accordance with the plans herein presented occurs. The motion was seconded by Ms. Horsey; the motion passed with all in favor.	Unanimous Approval
	DRAFT		

Agenda Item	Sitting for the Board	Action Taken	Vote7
22-41 Kenah One Health Care Services – Special Exception	Dr. Albert Townshend, Chairman	Mr. Massey moved to approve the application by Kenah One Health	Unanimous Approval
The applicant is requesting a special exception to operate an	Joan Horsey, Member	Care Services for a special exception to operate an existing assisted living facility as a rehabilitation facility, or	
existing assisted living facility as a hospital, rehabilitation facility, or	John Massey, Member	other similar institution for human care in the Village District. Patient	
other similar institution for human care. The property is	Mr. Christopher Drummond, Attorney for the Board	services shall be limited to 14 residents. Additionally, a site plan	
located at 25000 Lambs Meadow Road, Worton.	David Hill, Member (observing)	shall be submitted to the Planning Commission for review and approval showing adequacy of parking and	
The Kent County Planning Commission forwarded a	Campbell Safian, Clerk	any impact to traffic patterns.	
favorable recommendation to the Board of Appeals in regard to this application. The Planning Commission recommends the		The motion was seconded by Ms. Horsey; the motion passed with all in favor.	
following condition should the Board of Appeals grant approval of the special exception:			
A site plan be submitted to the Planning Commission for review and approval showing adequacy of parking and any impact			
to traffic patterns.			
Applicant/Representative Latonya Cotton, LCSW-C, Clinical Director, was sworn in and presented a summary of the case.			
Public Comment No correspondence was received on this application.			
<u>Planning Staff</u> Mark Carper, LEED Green Associate, Associate Planner, was sworn in.			
MINUTES: July 18, 2022		Mr. Massey moved to approve the minutes. Ms. Horsey seconded the motion; the motion passed with all in favor.	Approved
Adjourn		Ms. Horsey made a motion to adjourn the meeting, and Mr. Massey seconded the motion; the motion passed with all in favor. The	Unanimous Approval
	DRAFT	meeting adjourned at 6:47 p.m.	

/s/ Campbell Safian____

Campbell Safian, Planning Specialist



Planning Commission Department of Planning, Housing, and Zoning

September 2, 2022

Dr. Al Townshend Kent County Board of Appeals 400 High Street Chestertown, MD 21620

RE: Mark and Lu Ann Vansant Variance – Front Yard Setback

Dr. Townshend:

At its meeting on September 1, 2022, the Kent County Planning Commission reviewed the application of Mark and Lu Ann Vansant requesting a 30-foot variance from the minimum 50-foot front yard setback requirement in order to construct a new sunroom on the front of their house. The property is located at 21542 East Sharp Street near Rock Hall in the Fifth Election District. Following the adoption of the new Critical Area Line in February 2021, per Article III, Section 6 of the Land Use Ordinance, the requirements and regulations of the Critical Area Residential (CAR) zoning district are applied to the property; the underlying zoning district is Village (V).

The Commission opined that a practical difficulty was due to the location of the septic system utilized when the house was built which influenced the location of the house toward the front of the lot. The Commission also noted that many of the nearby houses are closer to the road than the applicant's house. After discussion and consideration of the applicant's testimony, the Commission voted to make a favorable recommendation for the variance. The Commission's recommendation was based on the following findings of fact:

- Granting a variance will not cause a substantial detriment to neighboring properties nor will it change the character of the neighborhood and district.
- The Comprehensive Plan is neutral on this issue and the proposal is consistent with the general intent of the Land Use Ordinance.
- The practical difficulty is caused by the location of the house which was constructed in 1957.

Sincerely, Kent County Planning Commission

Jennies J. Hickman

F. Joseph Hickman Chair

FJH/cmg

cc: Mark Vansant



To:Kent County Board of AppealsFrom:Carla Gerber, Deputy DirectorMeeting:September 13, 2022Subject:Mark and Lu Ann VansantVariance – front yard setback

Executive Summary

Request by Applicant

Mark and Lu Ann Vansant are requesting a front yard setback variance to construct a sunroom addition.

Public Process

Per Maryland State Law and Article IX, Section 2.2 of the Kent County *Land Use Ordinance*, the Planning Commission shall review and make a recommendation to the Board of Appeals for variances.

Summary of Staff Report

Mr. and Mrs. Vansant are proposing to construct a new sunroom that will be 20 feet from the front property line. The property is located at 21542 East Sharp Street near Rock Hall and is zoned Village. However, following the adoption of a new Critical Area Line in February 2021, which affected this property, the requirements and regulations of the Critical Area Residential (CAR) zoning district are applied.

The requested 30-foot front setback variance will not change the character of the neighborhood or be a detriment to adjacent properties. A practical difficulty exists due to the location of the septic system originally used for the house. Moreover, an addition to the front of the house keeps improvements farther from the 100-foot stream buffer and floodplain located toward the rear of the property.

Staff Recommendation

Staff recommends forwarding a favorable recommendation to the Board of Appeals for the requested 30-foot front yard setback variance.

TO:Kent County Board of AppealsSUBJECT:#22-51 – Mark and Lu Ann Vansant
Variances – Front SetbackDATE:September 13, 2022

Description of Proposal

Mark and Lu Ann Vansant are requesting a 30-foot variance from the 50-foot front setback requirement in order to construct a new sunroom on the front of their house. The property is located at 21542 East Sharp Street near Rock Hall in the 5th Election District and is zoned Village. However, following the adoption of a new Critical Area Line in February 2021, which affected this property, the requirements and regulations of the Critical Area Residential (CAR) zoning district are applied. The surrounding area is characterized by residential development.

Relevant Issues

- I. Density, Height, Width, Bulk, and Fence Requirements
 - A. Comprehensive Plan: "Ensure that all new development or redevelopment meets a high standard of planning, workmanship, and design." (Page 31)
 - B. Applicable Law: Article V, Section 5.5 of the Kent County Land Use Ordinance establishes the density, height, width, bulk, and fence requirements for the Critical Area Residential District.

Minimum Yard Front 50 feet Side 15 feet Rear 30 feet

Minimum Lot Size – ½ acre Minimum Lot Width – 75 feet

C. Staff and TAC Comments: The applicant is requesting a variance of 30 feet from the required front setback to construct a sunroom addition.

II. Variance

A. Applicable Law: Article IX, Section 2.2 of the Kent County Land Use Ordinance authorizes the Board of Appeals to grant variances from the yard (front, side, or rear), height, bulk, parking, loading, shoreline cliff, 15% slope, pier length, impervious surface, stream protection corridor, and buffer requirements so as to relieve practical difficulties or other injustices arising out of the strict application of the provisions of this Ordinance.

Such granting of a variance shall comply, as nearly as possible, in every respect to the spirit, intent, and purpose of this Ordinance; it being the purpose of this provision to authorize the granting of variation only for reasons of demonstrable practical difficulties as distinguished from variations sought for purposes or reasons of convenience, profit, or caprice.

In order to grant a variance, the Board of Appeals must find all the following:

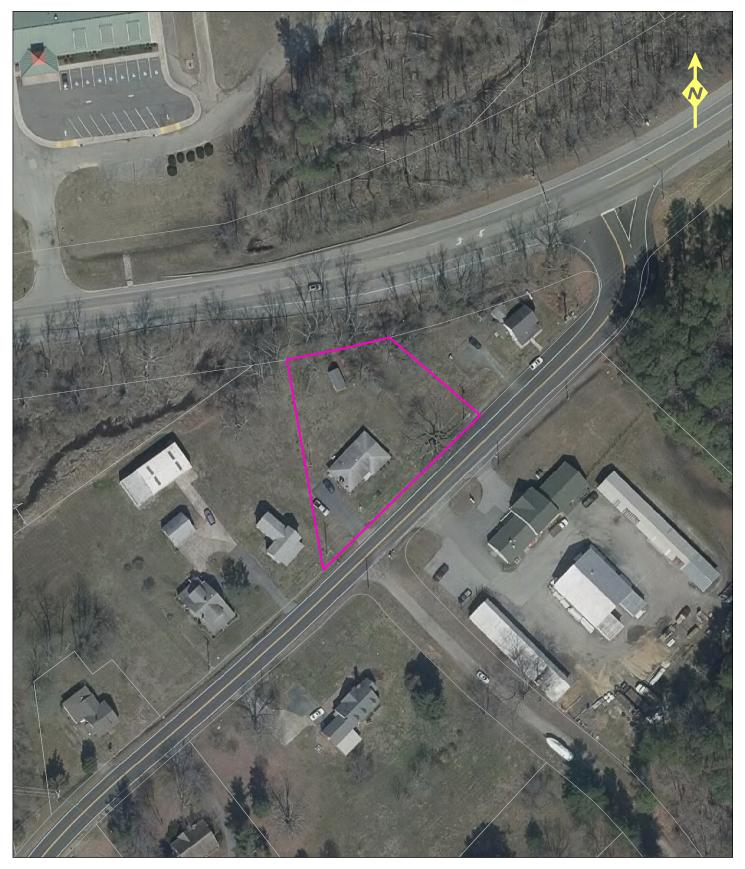
- a. That the variance will not cause a substantial detriment to adjacent or neighboring property.
- b. That the variance will not change the character of the neighborhood or district.
- c. That the variance is consistent with the Comprehensive Plan and the general intent of this Ordinance.
- d. That the practical difficulty or other injustice was caused by the following:
 - i. Some unusual characteristic of size or shape of the property.
 - ii. Extraordinary topographical or other condition of the property.
 - iii. The use or development of property immediately adjacent to the property, except that this criterion shall not apply in the Critical Area.
- e. That the practical difficulty or other injustice was not caused by the applicants' own actions.
- ...
- g. In considering an application for a variance, the Board shall consider the reasonable use of the entire parcel or lot for which the variance is requested.
- h. In considering an application for a variance, the Board of Appeals shall presume that the specific development activity in the Critical Area that is subject to the application and for which a variance is required does not conform with the general purpose and intent of this Ordinance and the Critical Area Law.
- i. The Board may consider the cause of the variance request and if the variance request is the result of actions by the applicant, including the commencement of development activity before an application for a variance has been filed.
- B. Staff and TAC Comments: The variance will not cause a substantial detriment to adjacent or neighboring properties and will not change the character of the neighborhood. The Comprehensive Plan is neutral on this application. The house was constructed in 1957 and was originally on private well and septic. The septic system was located in the rear yard and the house was located toward the front of the property. The parcel has a slightly irregular shape with a stream buffer and floodplain toward the rear beyond the location of the old septic system. There is a small porch on the front of the house. The proposed sunroom will replace and enlarge this existing porch. Other houses in the vicinity have porches or sunrooms and are similarly close to the road.

Staff Recommendation

Staff recommends sending a favorable recommendation to the Board of Appeals for:

1) A 30-foot variance of the front yard setback requirement.

Mark and Lu Ann Vansant 21542 E. Sharp Street, Rock Hall



Source: Kent County Department of Planning, Housing, and Zoning. Aerial taken Spring 2019. Map prepared August 2022.

1 inch = 100 feet

BOARD OF APPEAL	S APPLICATION
Kent County Department of Pla Kent County Gove 400 High Street • Chest 410-778-7423 (phone) •	rnment Center ertown, MD 21620
IN THE MATTER OF THE APPLICATION OF: (Name, Address and Telephone Number of Applicant)) <u>410</u> 708 7013 <u>MARK VANJANT</u> <u>21542 E SHARP ST</u> <u>Rock HALL MD 21661</u> Email: <u>rhmark@verizon.net</u>	For Office Use Only: Case Number/Date Filed: Filed by: Applicant: Planning Commission: Pate of Hearing: Parties Notified: Notice in Paper: Property Posted:
Please provide the email of the one person who will be respected by staff and will be the person respected additional information to any other interested parties. EM	ponsible for forwarding the comments or requests for
TO THE KENT COUNTY BOARD OF APPEALS: In ac	cordance with Article $1\times$ Section 2.2
of the Kent County Zoning Ordinance, as amended, request	is hereby made for:
Appealing Decision of Kent County Zoning Admini Special Exception Nonconforming Use	istrator Variance
DESCRIPTION OF PROPERTY INVOLVED:	r = c = n = 11, mn
Located on: (Name of Road, etc.) $21542 E \leq$	HARP JT ROCK MALL / ID
In the 5^{th} Election District of Kent County.	
Size of lot or parcel of Land: 506 Map: 0051 Parcel: 0198 Lot #:	Deed Ref: 00355/00154
List buildings already on property: House SHED	1,798 SF 200 SF
If subdivision, indicate lot and block number:	
If there is a homeowner's association, give name and address	s of association:
PRESENT ZONING OF PROPERTY:	itical Area
DESCRIPTION OF RELIEF REQUESTED: (List here in	detail what you wish to do with property that requires
the Appeal Hearing.)	
SUNROOM ADDITION	
FRONT YARD SE	TBACK

If appealing decision of Zoning Administrator, list date of their decision:_____

Present owner(s) of property:	MARK	+	LUANN	VANSANT	Telephone:_	410	708	7013	
								ARTMENT OF	

PLANNING, HOUSING, & ZONING

RECEIVED

Has property involved ever been subject to a previous application?_____

If so, please give Application Number and Date:_____

PLEASE FILL IN BELOW, OR ATTACH HERETO, A SKETCH OF THIS PROPERTY.

List all property measurements and dimensions of any buildings already on the property.

Put distances between present buildings or proposed buildings and property lines.

NAMES OF ADJOINING PROPERTY OWNERS:

Owner(s) on the North: ROCK HALL VOLUNTEER FIRE COMPANY Owner(s) on the South: ERNEST & MILDRED STRONG (Rock Hall Lumber) THOMAS \$ TAMI ERNEST \$ MILDRED STRONG Owner(s) to the East: AMALFITANO TOSEPH # BARBARA Owner(s) to the West:

Homeowners Association, name and address, if applicable:

BY SIGNING THIS APPLICATION, I GRANT MEMBERS AND ALTERNATE OF THE BOARD OF ZONING APPEALS THE RIGHT TO ENTER ONTO THE PROPERTY FOR THE PURPOSE OF VIEWING THE SITE OF THE APPLICATION OR APPEAL.

Signature of Owner/Applicant/Agent or Attorney

1-8-2022

Date

No

Please file this form at 400 High Street, Chestertown, MD 21620 accompanied by <u>\$350.00</u> filing fee made payable to the <u>County Commissioners of Kent County</u>. The filing fee for appeals of a Zoning Administrator's decision is \$250.00. If you have any questions, please contact the Clerk at 410-778-7467.

NOTICE: Neither the Board of Appeals nor the Planning Department is required to make out this Application. If the Planning Department assists you, it cannot be held responsible for its contents.

Applicants arriving more than 10 minutes after the scheduled hearing will not be heard and will be re-scheduled at the applicant's expense.

22-51 Mark Vansant – Variance – Front Yard Setback – 21542 E. Sharp St., Rock Hall

Additional Information

Asking for a Variance of Front Yard Setback for a proposed Sunroom measuring approximately $27' \times 13'$. This Sunroom would encompass an existing front porch area of $10' \times 5'$.

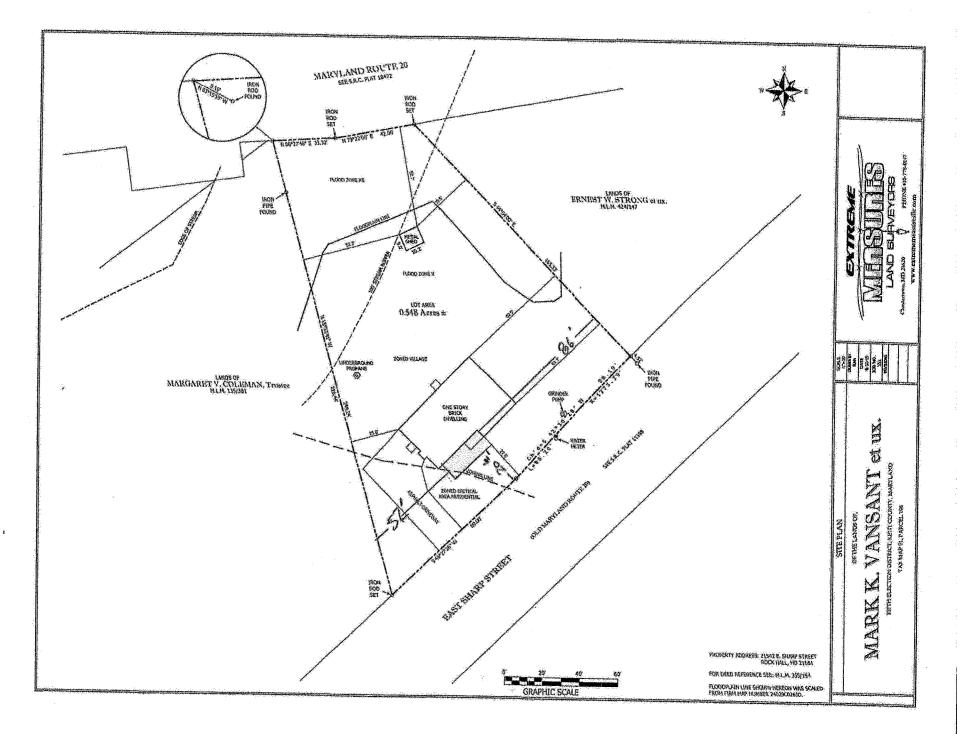
Existing home built in 1957 has a slight 'L' shape in the front with widest part of 'L' extending 5' closer to road than the narrow part of 'L'. Proposed Sunroom would come approx. 8' closer to road from wide part of 'L' and approx. 13' from narrow part of 'L'.

There are currently 5 houses between Route 20 and bridge over Gray's Inn Creek headwaters on northwest side of East Sharp Street. For each of these houses, I measured the distance between the front wall of the house to the center line on East Sharp Street. Although I know this is not the official distance to right of way for measuring setback, it was the only easy way I could think of to be consistent in comparing these houses with my own.

House 1 (Strong) –	43'
House 2 (VANSANT current)	57'
House 3 (Amalfitano)	52'
House 4 (Amalfitano)	50'
House 5 (Potts)	47'
House 2 (WITH Proposed Sunroom)	49'

Currently, my home is further from East Sharp Street than any other house on northwest side of street. With Proposed Sunroom, distance from East Sharp Street would become average with other houses on the northwest side of the street.

Proposed Sunroom would not be a detriment to any neighboring property nor change character of the neighborhood. Proposed Sunroom should have no adverse effect on wetlands, wildlife/marine life or water quality of the Chesapeake Bay and its tributaries as Critical Areas regulations intend. Locating Proposed Sunroom elsewhere on property would not be practical due to layout of home as well as difficulties with relocating/removing old septic tank, air conditioner unit, generator, underground electric and gas lines.





19

September 1, 2022

Dr. Al Townsend Kent County Board of Appeals 400 High Street Chestertown, MD 21620

RE: 22-54 Mary Lou Hurtt, Trustee – Special Exception and Concept Site Plan Review – Adaptive Reuse of an Historic Structure

Dear Dr. Townsend,

At its meeting on September 1, 2022, the Kent County Planning Commission reviewed the application of Mary Lou Hurtt, Trustee, requesting a special exception and concept site plan review for the adaptive reuse of a historic structure on Federal Hill Farm. The structures for adaptive reuse are an historic barn and granary to be utilized for the sale of pre-cut Christmas trees and other holiday-related items. The property is located at 32762 Galena Sassafras Road in the First Election District and is zoned Rural Residential (RR) and Resource Conservation District (RCD).

Following discussion, the Planning Commission voted to make a favorable recommendation for the special exception for the adaptive reuse of an historic structure. The Planning Commission recommends the following conditions should the Board of Appeals grant approval:

• Final site plan approval by the Planning Commission.

The decision was based on the following findings of fact:

- Standards allow for the adaptive reuse of historic structures in the Rural Residential District.
- The structures are historic and with notable character.
- The proposal will not negatively affect traffic patterns nor places of worship of other historic areas
- The proposal will positively impact the cultural and historical character of the farm as the barns will be repaired and maintained where otherwise they may not as they are not suitable for modern agriculture.
- The special exception will not adversely impact the character of the neighborhood or have a negative impact on fish, wildlife, and plant habitat
- The proposed use will not have an impact on community services, such as police, fire, water, or sewer.
- There will be no noise, vibration, smoke and particulate matter, toxic matter, odor, fire or explosion hazards, or glare upon surrounding properties.
- The proposed change in use will not create any change in property values.
- The proposed change in use is consistent with the Comprehensive Plan and Land Use Ordinance.

Sincerely, Kent County Planning Commission

nnies J. Hickmon

Joe Hickman Chair

FJH/mc

cc: Mary Tazewell and Margaret Hurtt, daughters of Mary Lou Hurtt, Trustee John and Beth Hickey Buck Nickerson, L.S., Extreme Measures LLC



To:Kent County Planning CommissionFrom:Mark Carper, Associate PlannerMeeting:September 1, 2022Subject:Mary Lou Hurtt, Trustee
Special Exception and Concept Site Plan Review – Adaptive Reuse of a Historic Structure

Executive Summary

REQUEST BY THE APPLICANT

Mary Lou Hurtt, Trustee, is requesting a special exception and concept site plan review for the adaptive reuse of a historic structure on Federal Hill Farm. The structures for adaptive reuse are a historic barn and granary to be utilized for the sale of pre-cut Christmas trees and other holiday items.

The property is located at 32762 Galena Sassafras Road in the First Election District and is zoned Rural Residential (RR) and Resource Conservation District (RCD). The barn and granary, as well as the principal structure, are listed in the Maryland Inventory of Historic Properties. No more than 6,200 square feet of the structures will be used for sales or storage. Operating hours will be approximately 15 days over three-day weekends during the winter holiday season. Inventory for the first season will be 300 trees, but an annual growth of 200 additional trees is anticipated with a maximum annual production of 1,500 trees. An estimated high average of 22 vehicles at a time will require parking, and 31 spaces are provided for along with 5 spaces for employees. Two porta-potties will be on site during hours of operation.

PUBLIC PROCESS

Per Maryland State Law and Article VII, Section 6.2 of the Kent County *Land Use Ordinance*, the Planning Commission shall review and make a recommendation to the Board of Appeals for special exceptions.

SUMMARY OF THE STAFF REPORT

The intent of the special exception provisions is to provide for certain uses, which because of their unique characteristics, cannot be distinctly listed as a permitted use in a particular District. The Board of Appeals must consider the impact of such uses upon neighboring uses, the surrounding area, and the public need for the particular use at the particular location. Limitations and standards are established by the special exception performance standards.

The applicant has addressed all specific and general performance standards and has outlined its proposed uses onsite. The site and its structures possess historical characteristics and value, and the proposed adaptive reuse maintains the larger use of the property as agricultural.

STAFF RECOMMENDATION

Staff recommends approval of the special exception conditioned upon site plan approval.

PRELIMINARY STAFF REPORT

TO:	Kent County Planning Commission
SUBJECT:	#22-54 – Mary Lou Hurtt, Trustee
	Special Exception and Concept Site Plan Review– Adaptive Reuse of a Historic Structure
DATE:	August 25, 2022

DESCRIPTION OF PROPOSAL

Mary Lou Hurtt, Trustee, is requesting a special exception and concept site plan review for the adaptive reuse of a historic structure on Federal Hill Farm, located at 32762 Galena Sassafras Road, Galena Maryland. The barn and granary, as well as the principal structure, are listed in the Maryland Inventory of Historic Properties. Reported to have been built in 1883, the home is typical of the large Victorian Gothic Revival farmhouses that had been constructed around Kent County in the last quarter of the nineteenth century, made possible by prosperous orchards of the times. The associated bank barn, more typically seen in Cecil County and Pennsylvania, is believed to have been built in several stages and is of an increasingly rarer architectural style. As stated in a 2004 update of the Maryland Historical Trust NR-Eligibility Review Form, "The property is in excellent condition and retains a high degree of its architectural integrity (house, barn, outbuildings) and its historic plan. The property appears to be eligible for listing in the National Register of Historic Placers under Criterion C as an outstanding example of a late nineteenth century farmstead with a Gothic Revival style house. The structures for adaptive reuse are the barn and granary, which are to be utilized for the sale of pre-cut Christmas trees and other holiday items. A small area of land approximately 375 feet northeast of the barn is leased by American Tower. The base is thickly screened by evergreen trees.

The 200-acre property is zoned Rural Residential (RR) and Resource Conservation District (RCD) and is in the First Election District. All the historic structures are in the Rural Residential zoning district. No more than 6,200 square feet of the structures will be used for sales or storage. Operating hours will be approximately 15 days over three-day weekends during the winter holiday season. Inventory for the first season will be 300 trees, but an annual growth of 200 additional trees is anticipated with a maximum annual production of 1,500 trees. An estimated high average of 22 vehicles at a time will require parking, and 31 spaces are provided for in the front lawn area. Five employee parking spaces are proposed to be located behind the existing barn. Two porta-potties will be on site during hours of operation.

RELEVANT ISSUES

- I. Special Exception Specific Standards for Adaptive Reuse of Historic Structures
 - A. Comprehensive Plan:
 - Assist property owners in preserving historic sites (Page 124)
 - The County seeks the adaptive reuse of historic structures and resources as appropriate, through the development review process (Page 127)
 - B. *Applicable Laws*: Article V, Section 4.3 of the Kent County Land Use Ordinance identifies the adaptive reuse of historic structures as a special exception in the RR, subject to site plan review and standards found in Article VII.

Article VII, Section 7.4 of the Kent County Land Use Ordinance authorizes the Kent County

Board of Appeals to grant a special exception for the adaptive reuse of historic structures in RR provided the application complies with the following:

- a. Structures shall be listed in the Kent County Historic Site Survey or approved as a historically significant structure by the Planning Commission.
- b. It is shown that exterior changes to site structures will be minimized. Extensions or enlargement of the principal and accessory structures may not exceed 25% of the gross floor area of each individual building above that which existed as of August 1, 1989. Enlargements shall be designed in keeping with the character of the building.
- c. Landscaping is in keeping with the character of the building.
- d. The site must have access to a public road adequate to handle traffic generated. The proposed use shall not generate traffic of a type or amount inappropriate for all access roads and the surrounding area. The use does not require road improvements detrimental to the character of the area.
- e. The number of dwellings shall not exceed the density permitted in the district in which the structure is located.
- f. The proposed use does not create an unacceptable impact by way of noise, odor, noxious materials, or other nuisances.
- g. In RCD, adaptive reuse projects shall be limited to non-commercial and non-industrial uses.
- C. Staff and TAC Comments:
 - According to the applicant's research, earliest records for the property are circa 1834 with the sale of the property to Ebenezer Welch, of Kent County, who operated the farm until his passing in 1859, whereupon the farm was inherited by Thomas Jacobs, a nephew to Mr. Welch. The current home was constructed by Mr. Jacobs, but by the end of the century he lost the farm to creditors who sold the farm at public sale to Andrew Woodall, who passed in 1906. Emily Woodall inherited Federal Hill Farms, and it was passed to her daughter, Bessie, who married Woodland Hurtt. The farm remains in the Hurtt family and is being operated by John W. and Beth Hickey. In 1986, the property was listed in the Maryland Inventory of Historic Places (MIHP).
 - The applicant intends to preserve the history of the property and no alterations to the buildings are proposed at this time.
 - Aerial imagery of the property identifies that active farm fields surround much of the structures, save for woodlands north and nearer to the Sassafras River. Landscaping is in keeping with the character of the buildings.
 - The applicant proposes access to the site from the existing driveway on Route 290, Galena Sassafras Road. Adequate parking is provided for on the lawn in front of the structures, approximately 800 feet from the road. The proposed use will have minimal impact on traffic. Farm operations will not be affected. No vegetation is to be removed, and potential damage to the lawn from parking will be minimal and temporary given the limited days of operation.
 - The number of dwellings does not exceed the density permitted in the Rural Residential District.
 - The proposed use does not create an unacceptable impact by way of noise, odor, noxious materials, or other nuisances.
- II. Special Exception General Standards
 - A. Comprehensive Plan:
 - The County will continue to promote the compatible adaptive reuse of significant historic

B. *Applicable Laws*: Article VII, Section 6 of the Kent County Land Use Ordinance authorizes the Planning Commission to review and send a recommendation to the Board of Appeals for special exceptions.

Article VII, Section 2 of the Kent County Land Use Ordinance requires that the Board of Appeals make findings on the following where appropriate:

- 1. The nature of the proposed *site*, including its size and shape and the proposed size, shape, and arrangement of *structures*;
- 2. Traffic Patterns;
- 3. Nature of surrounding area;
- 4. Proximity of dwellings, *houses of worship*, schools, public *structures*, and other places of public gathering;
- 5. The impact of the *development* or project on community facilities and services;
- 6. Preservation of cultural and historic landmarks, significant natural features and trees;
- 7. Probable effect of noise, vibration, smoke and particulate matter, toxic matter, odor, fire or explosion hazards, or glare upon surrounding properties;
- 8. The purpose and intent of this Ordinance as set forth in Article II;
- 9. Design, environmental, and other standards of this Ordinance as set forth in Article V;
- 10. The most appropriate use of land and structure;
- 11. Conservation of property values;
- 12. The proposed *development's* impact on water quality;
- 13. Impact on fish, wildlife and *plant habitat*;
- 14. Consistency with the *Comprehensive Plan*, Land Use Ordinance, and where applicable the Village Master Plan;
- 15. Consistency with the Critical Area Program; and
- 16. Compatibility with existing and planned land use as described in the *Comprehensive Plan*, Land Use Ordinance, and where applicable the Village Master Plan.
- C. Staff and TAC Comments:
 - The site will continue to be accessed by the existing driveway.
 - The area is surrounded by farmland, woodlands, and limited residential development.
 - The property is located approximately 3.4 miles to the Town of Galena, where the closest churches, schools, and places of public gathering are located.
 - The site is served by private well and septic. The Kent County Health Department provided the following comments: Operation of the business six months or more will require a land evaluation for a septic system.
 - The Comprehensive Plan and the Ordinance encourage the preservation of historic structures. The full scope of the proposed uses onsite has been described, identified, and limited by the applicant.
 - The proposed use of the structures and property should not have a negative impact on property values.
 - The proposed use is considered agriculture. Operations will take place inside and immediately outside of the adapted structures. Farming operations elsewhere on the property will not be interrupted.
 - The proposal is consistent with Comprehensive Plan strategies for the preservation of historic structures.

- III. Site Plan Review
 - A. *Applicable Law*: Article VI, Section 5 of the Kent County Land Use Ordinance outlines the procedures and requirements for site plan review.

Site Development Plans are required to ensure that new development complies with the Comprehensive Plan, Land Use Ordinance, Village Master Plans and other agency requirements, thereby promoting the health, safety, and general welfare of Kent County residents.

All other commercial and industrial development, multi-family dwellings, special exceptions, public facilities, and quasi-public facilities require Major Site plan Review - Concept Plan, Preliminary Plan and Final Plan. The Technical Advisory Committee reviews these projects. The Planning Commission reviews and approves major site plans. Where deemed appropriate by the Planning Director, the final site plan may be combined with the preliminary site plan. In unusual cases with a minor impact on the community, and with approval of the Planning Director, the concept, preliminary and final site plans may be combined.

At each stage of review the Planning Commission shall review the site plan and supporting documents taking into consideration the reasonable fulfillment of the following objectives:

- a. Conformance with the Comprehensive Plan and, where applicable, the Village Master Plan
- b. Conformance with the provisions of all applicable rules and regulations of county, state, and federal agencies.
- c. Convenience and safety of both vehicular and pedestrian movement within the site and in relationship to adjoining ways and properties.
- d. Provisions for the off-street loading and unloading of vehicles incidental to the normal operation of the establishment, adequate lighting, and internal traffic control.
- e. Reasonable demands placed on public services and infrastructure.
- f. Adequacy of methods for sewage and refuse disposal, and the protection from pollution of both surface waters and groundwater. This includes minimizing soil erosion both during and after construction.
- g. Protection of abutting properties and County amenities from any undue disturbance caused by excessive or unreasonable noise, smoke, vapors, fumes, dust, odors, glare, stormwater runoff, etc.
- h. Minimizing the area over which existing vegetation is to be removed. Where tree removal is required, special attention shall be given to planting of replacement trees.
- i. The applicant's efforts to integrate the proposed development into the existing landscape through design features such as vegetative buffers, roadside plantings, and the retention of open space and agricultural land.
- j. The building setbacks, area, and location of parking, architectural compatibility, signage, and landscaping of the development, and how
- B. Staff and TAC Comments:
 - The proposal is consistent with the Comprehensive Plan.
 - Areas of vehicular flow are clearly identified, and sufficient parking is provided.
 - The proposed use places reasonable demands on public services and infrastructure.

- The proposed use will be conducted on a large property surrounded by active farmland, will be approximately 800 feet from the road, and will be with limited number of visitors at any one time, thereby protecting abutting properties from any undue disturbance cause by excessive or unreasonable noise, smoke, vapor fumes, dust, odors, glare, stormwater runoff, etc.
- No tree or vegetation removal is proposed, and the setback is more than adequate.

STAFF RECOMMENDATION

Staff recommends approval of the special exception conditioned upon site plan approval.

BOA...D OF APPEALS APPLICAT. N

<i>Kent County Department of Pl</i> Kent County Gov 400 High Street • Ches 410-778-7475 (phone)	rernment Center stertown, MD 21620
IN THE MATTER OF THE APPLICATION OF: (Name, Address and Telephone Number of Applicant)	For Office Use Only: Case Number/Date Filed: Filed by:
Mary Lou Hurtt, Trustee	Applicant: Planning Commission:
32762 Galena Sassafras Road	Date of Hearing: Parties Notified:
Galena, MD 21635	Notice in Paper: Property Posted:
Email: j.w.hick@icloud.com & MaryTazewell@aol.com TO THE KENT COUNTY BOARD OF APPEALS: In a of the Kent County Zoning Ordinance, as amended, reques	accordance with Article V Section 4.3.3
Appealing Decision of Kent County Zoning Admi Special Exception Non-conforming Us	
DESCRIPTION OF PROPERTY INVOLVED:	
Located on: (Name of Road, etc.) 32762 Galena -	Sassafras Road
In the <u>lst</u> Election District of Kent County.	
Size of lot or parcel of Land: 200 acres Map: 8 Parcel: 5 Lot #: List buildings already on property: Historic Home, equation	
and coveral form buildings	
If subdivision, indicate lot and block number:	
If there is a homeowners association, give name and address	ss of association:
PRESENT ZONING OF PROPERTY: Resource Co.	nservation Distrist and Rural Residential
DESCRIPTION OF RELIEF REQUESTED: (List here i the Appeal Hearing.) Adaptive Reuse of a Historic Stru	n detail what you wish to do with property that requires ucture by selling Christmas Trees in a former dairy barn
If appealing decision of Zoning Administrator, list date of	their decision:
Present owner(s) of property: Mary Lou Hurtt, Truste	ee Telephone:
If Applicant is not owner, please indicate your interest in the	
Has property involved ever been subject to a previous appl	
If so, please give Application Number and Date: Revised - 04/09/08	DEPARTMENT OF PLANNING, HOUSING & ZONING RECEIVED 7/27/22 23

PLEASE FILL IN BELOW, OR ATTACH HERETO, A SKETCH OF THIS PROPERTY. List all property measurements and dimensions of any buildings already on the property.

Put distances between present buildings or proposed buildings and property lines.

NAMES OF ADJOINING PROPERTY OWNERS:

Owner(s) on the North: Jean Hurtt Taylor and Lots 8-15 in the Gentle Winds subdivision

Owner(s) on the South: Maryland Route 290

Owner(s) to the East: Steven Homyack

Owner(s) to the West: Wilson Point Road

Homeowners Association, name and address, if applicable:_____

BY SIGNING THIS APPLICATION I GRANT MEMBERS AND ALTERNATE OF THE BOARD OF ZONING APPEALS THE RIGHT TO ENTER ONTO THE PROPERTY FOR THE PURPOSE OF VIEWING THE SITE OF THE APPLICATION OR APPEAL.

7.27.27

Date

Signature of Owner/Applicant/Agent or Attorney

Please file this form at 400 High Street, Chestertown, MD 21620 accompanied by **<u>\$350.00</u>** filing fee made payable to the Board of Appeals. If you have any questions, contact Clerk at 410-778-7467.

NOTICE: Neither the Board of Appeals or the Planning Office is required to make out this Application. Application should be filled in by applicant or its agent. If the Planning Office assists you, they cannot be held responsible for its contents.

Applicants arriving more than 10 minutes after the scheduled hearing will not be heard and will be re-scheduled at the applicant's expense.



July 26, 2022

Special Exception for Adaptive Reuse of a Historic Structure Narrative				
Land Owner:	Mary Lou Hurtt, Trustee			
Premises Address:	32762 Galena Sassafras Road			
	Galena, Md. 21635			
Tax Map:	8			
Parcel:	5			
Current Zoning:	Rural Residential & Resource Conservation District			
Current Use:	Agricultural			
Proposed Use:	Agricultural/Agribusiness			

Farm History:

Federal Hill Farm is situated on 246 acres nestled along Jacob's Creek. The properties earliest records are circa 1834 showing the sale of the property from John L. and William D. Wilmer, both of Kent County, to Ebenezer Welch of Kent County. (Kent County Land Records, JNG/350) The present house, was not there at this time, though the one whose fragment now appears to be under the dining room may have been. Welch owned and operated the farm until his death, in 1859. Upon Welch's passing he bequeathed the farm to his nephew Thomas Jacobs, unfortunately there were several financial commitments associated with the Will and some were also charged against the farm. In the early 1880s Jacob's built the present house, but by 1896 he was on his way to losing the farm because he was unable to pay his creditors. It was first assigned to Charles T. Westcott and John D. Urie In trust. They were authorized to sell to convert as much of his property as possible into cash. The trustees sold the farm at public sale to Andrew Woodall of Georgetown the shipping, grain, and lumber entrepreneur who acquired Kent and Cecil County farms as investments, owning over 30 by the time of his death in 1906. The farm is still in the Woodall/Hurtt family. After Woodall's death in 1906, Emily A. Woodall, wife of James F. M. Woodall, inherited Federal Hill farm along with others after the division of Andrew Woodall's estate into six portions. After her death, it passed to her daughter Bessie, who married Woodland Hurtt. After serving in the Navy during World War One, their son James F. Hurtt returned to Federal Hill in January of 1920. James F. and Ruth MacArthur Hurtt operated Federal Hill Farm until 1970. In 1971 their son, James F. Hurtt Jr. and his wife Mary Lou Aiken Hurtt returned to Federal Hill farm and took over the operations. The farm was owned and operated by Jim and Mary Lou Hurtt until 2008 when Jim Hurtt passed on February 21, 2008. The Farm is owned by Mary Lou Hurtt and is being operated today by John W. and Beth Hickey. **Operations:**

Federal Hill Farm is nestled along Jacob's creek just outside of Galena, MD. and for nearly 190 years it has grown various crops such as peaches, asparagus, corn, soybean, wheat, barley, and managed a dairy operation over the years. In the next chapter of Federal Hill Farm, we will embark on planting Christmas trees where locals can come and experience the rich history of our farm and create a family tradition and memories as they pick out the perfect tree. The strategy is to utilize the exiting barns to create the stage for our Christmas Tree Operations.

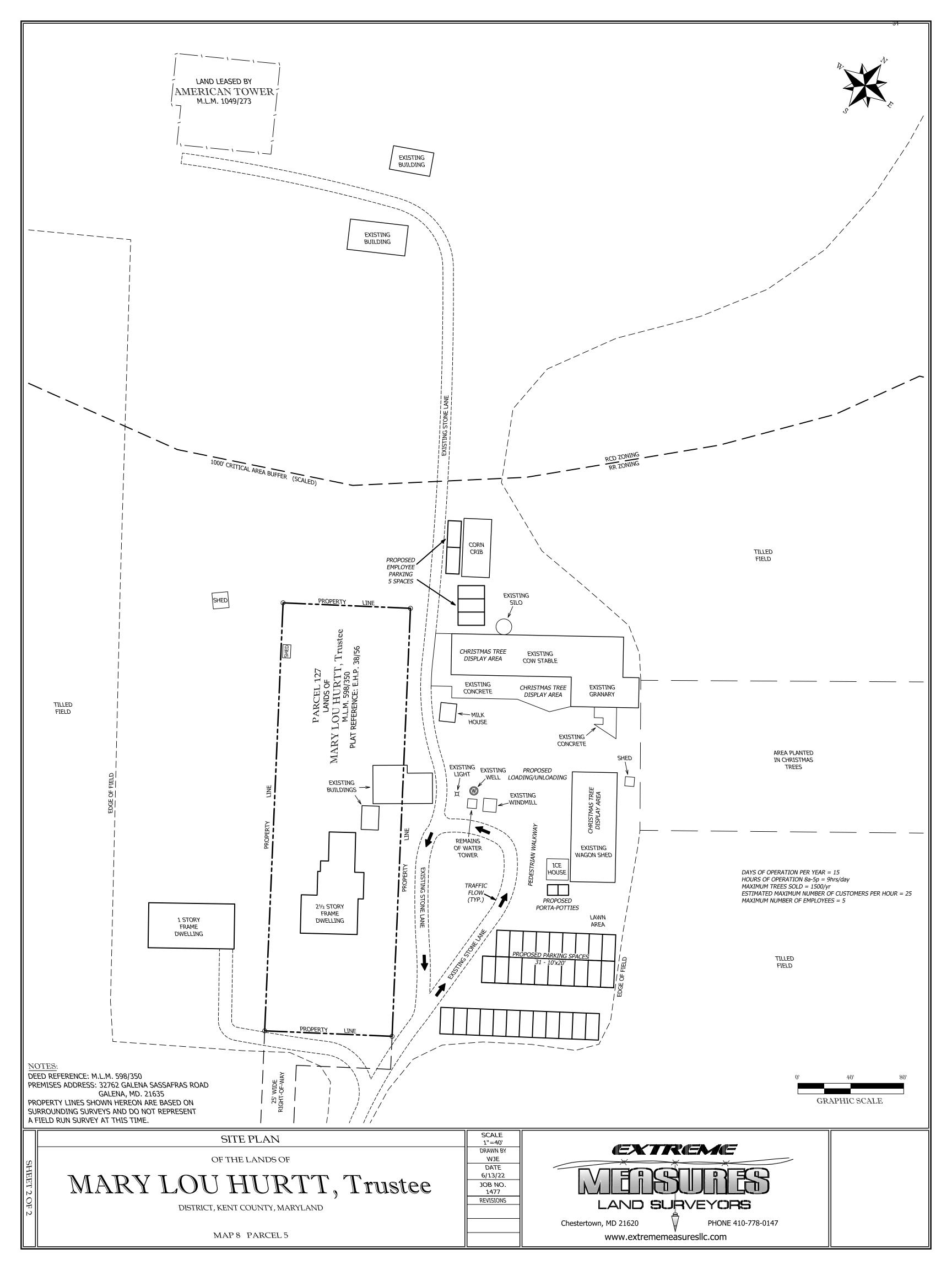
The farm has several outbuildings with an unusually long barn, measuring about 122 feet. It is assumed this may have been built in several stages but is essentially a bank barn more often seen in Pennsylvania and Cecil County. Fewer and fewer of these large old barns survive as with modern farm operations. The Christmas tree operation will utilize this barn in all aspects of the

operation. The intent is to use the cow stable to set up pre-cut trees as well as display and market wreaths and greens. The granary will be used as a shop/market to sell ornaments, holiday items, offer hot drinks to warm up, secure the sale of the tree as well as offering local Kent Co artisan items. Other outbuildings such as the wagon shed will be used to showcase pre-cut trees as well as storage of trees and supplies.

In the spring of this year, we planted 2500 trees with the intent to start harvesting these trees in 2030. Our plan is to continue to plant 2000 to 3000 trees annually. Until we can offer a U-Cut tree operation we plan to establish a tree lot with Pre-Cut trees. In 2022 our plan is to offer 300 trees for purchase to the public. Our hours of operations are planned for Friday through Sunday, starting on the Friday after Thanksgiving, November 25th. The hours of Operations would be from 8am to 5pm. With 300 trees to sell, we anticipate 1200 guests. This is based on 4 guest per family and a sale of 300 trees. Based on sales we would anticipate a growth in the pre-cut tree sales to build up to our intended launch of U-Cut sales in 2030 and selling on average 1500 trees. Therefore, the anticipated growth would be 200 trees annually to build up to our intended U-Cut numbers of 1500 trees in 2030.

Other Activities:

As the Christmas Tree operations grows, we are sure other activities may offer opportunities to grow our business. Such activities would be fall festivities such as a pumpkin patch or corn maze or even a venue for events such as weddings or photo opportunities. What ever the activity maybe it will need to align with the mission of Federal Hill Farm, where our focus is agriculture and the purpose is to offer others an opportunity to step back in time to create special memories and traditions with their family and friends.



K-632

Federal Hill Farm

Architectural Survey File

This is the architectural survey file for this MIHP record. The survey file is organized reversechronological (that is, with the latest material on top). It contains all MIHP inventory forms, National Register nomination forms, determinations of eligibility (DOE) forms, and accompanying documentation such as photographs and maps.

Users should be aware that additional undigitized material about this property may be found in on-site architectural reports, copies of HABS/HAER or other documentation, drawings, and the "vertical files" at the MHT Library in Crownsville. The vertical files may include newspaper clippings, field notes, draft versions of forms and architectural reports, photographs, maps, and drawings. Researchers who need a thorough understanding of this property should plan to visit the MHT Library as part of their research project; look at the MHT web site (mht.maryland.gov) for details about how to make an appointment.

All material is property of the Maryland Historical Trust.

Last Updated: 05-14-2004

MARYLAND HISTORICAL TRUST NR-ELIGIBILITY REVIEW FORM

NR	Eligible:	yes	33
		no	

Property Name: Federal Hill	l Farm	Inventory Number: K-632			
Address: 32762 Galena Sassat	fras Road Ci	ty: <u>Galena</u>	Zip Code:	21635	
County: <u>Kent</u>	USGS To	pographic Map: Millington			
Owner: James F. Hurtt					
Tax Parcel Number: 5	Tax Map Number: 08	Tax Account ID Number: 008	3277	_	
Project: American Towers-G	Galena Site	Agency: FCC			
Site visit by MHT Staff:	<u>(</u> noyes Na	me:	Date:		
Eligibility recommended	<u>X</u>	Eligibility not recommen	ded X		
Criteria:AB_	X_CD Cons	iderations:ABC	DE	_FG1	None
Is the property located within	a historic district? Xno	yes Name of district:			
Is district listed? X no	_yes Determined eligibl	e? X no yes Distric	t Inventory Nur	nber:	
Documentation on the propert	y/district is presented in: N	11HP form completed by Margar	et Q. Fallaw (19) 86)	

Description of Property and Eligibility Determination: (Use continuation sheet if necessary and attach map and photo)

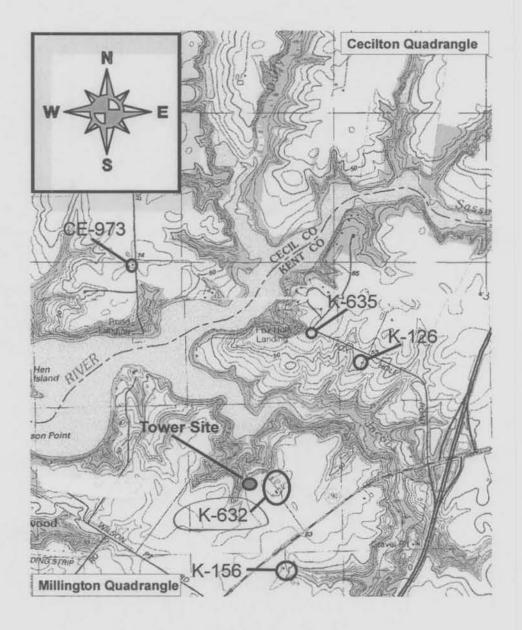
The Federal Hill Farm is a farmstead comprised of a 2 1/2-story frame Gothic Revival house, barn with a silo, stable/garage, windmill, and other outbuildings located north of MD Route 290. According to the owner, the house was built in 1883. The farm continues to operate as a working agricultural enterprise.

The property remains as it was described and photographed by Fallaw and reported in the 1986 MIHP form. The property is in excellent condition and retains a high degree of its architectural integrity (house, barn, outbuildings) and its historic plan. The property appears to be eligible for listing in the National Register of Historic Places under Criterion C as an outstanding example of a late nineteenth century farmstead with a Gothic Revival style house.

Prepared by:	David S. Rotenstein	Date Prepared: November 2000	
MARYLAND H Eligibility recor	HISTORICAL TRUST REVI	IEW Eligibility not recommended	
		Considerations:ABCDEFGNone	
- U	fringen :	Jan - 10 20201	Ĵ)
Review	ver, Office of Preservation Se	ervices Date	
	Reviewer, NR program	Date	

and the second second

K-34632



















Circa 1880

K-632 Federal Hill Farm Near Sassafras Private

In a number of ways the house at Federal Hill Farm, located southwest of Sassafras, is typical of the large, frame, five-bay-wide, 2-1/2 storey Victorian Gothic Revival farmhouses with central gable built in all parts of Kent County during the last guarter of the nineteenth century. This sort of house was the most common style and form for houses built by the county's most prosperous farmers, who very likely were enabled to do so through the bumper peach and pear crops harvested and sold during this period. Much of this farm, like seemingly every other farm along the Sassafras River, was planted in orchards during the period when these houses were built. Stylistically, this house is especially notable for the fine, almost lacy front-porch trim that arched between the posts, with a center drop. The farm is also notable for several of its outbuildings. There is an unusually long barn, measuring about 122 feet, that may have been built in several stages but is essentially a bank barn more often seen in Pennsylvania and Cecil County. Fewer and fewer of these large old barns survive as with modern farm operations there is little use for them. Near the house there is a large planked meathouse, and farther back on the property is a small, moved one-room-with-loft structure that if not a slave cabin was the dwelling of free farm help. It is strikingly similar to Charley's House (K-322), a dwelling that was moved from the extension of Court Street in Chestertown to the Kent Museum property at Turner's Creek. Most of these small dwellings, probably housing a considerable number of people all over the county, have been lost, whereas the bigger, finer houses survive out of proportion to their numbers initially. The big main house and the small dwelling provide an interesting study in contrasts.

43

Survey No. K-632

Magi No. 15063254604

DOE __yes __no

1. Nam	e (indicate	preferred name)		
historic Fede	ral Hill Farm			
and/or common				
2. Loca	ation		······································	· · · · · · · · · · · · · · · · · · ·
street & number		e Rt. 290, 1.7 miles s	southeast of	not for publication
city, town	Sassafras	X_ vicinity of	congressional district	First
state	Maryland	county	Kent	
3. Clas	sification			
Category district X building(s) structure site object	Ownership public private both Public Acquisition in process being considerd X notapplicate	· yes: restricted ed yes: unrestricted	Present Use agriculture commercial educational entertainment government industrial military	museum park private residence religious scientific transportation other:
4. Own	er of Prop	Derty (give names	and mailing address	es of <u>all</u> owners)
name Mr & M	rs. James F. Hu	се ф. ф. Т.,		i :
			· · · · ·	
· · · ·	Federal Hill Fa			no.: 648-5142
5. Loca	Galena	egal Descripti		yland 21635
5. LUC		eyal Descripti		
courthouse, regi	stry of deeds, etc.	Court House	•	liber EHP 71
street & number		Cross Street		folio741
city, town		Chestertown	state	Maryland
6. Rep	resentatio	on in Existing	Historical Sur	veys NONE
title				
date	· · · · · · · · · · · · · · · · · · ·		federal sta	ate county local
depository for su	irvey records			
city, town			state	

Maryland Historical Trust State Historic Sites Inventory Form

7. Description

Survey No. K-632

Condition	deteriorated	Check one unaltered	Check one	
good fair	ruins unexposed	X. altered	moved date of move	

Prepare both a summary paragraph and a general description of the resource and its various elements as it exists today.

Federal Hill Farm is located on the northwest side of Route 290, the Galena-Sassafras road, about 1-1/2 miles southwest of the village of Sassafras. The frame farmhouse, facing southeast, has a large, five-bay-wide, 2-1/2 storey, gable-roofed main section with a central gable and a dormer on each side. The rear, perpendicular wing, two storeys tall, is set in several feet from the northeast end of the main section. It has a porch on each side. The main section plan is central-hall with one room on each side. In this circa 1880 vernacular Victorian Gothic Revival farmhouse there is unusually good access from main section family living room to the rear wing. Evidence in the cellar indicates that under at least this portion the foundation is not a new one but re-used from a former building. There are several notable nineteenth-century farm outbuildings on the farm.

(Continued)

Continuation Page 7.1

The main section of Federal Hill's house is about 40 feet wide and 18 feet deep. The lower, two-storey section measures about 20 feet wide and 40 feet deep, in actuality, then, the larger part of the house. Attached to the rear gable-end of the wing is a one-storey, one-bay deep porch that is now enclosed; it has a shed roof.

The exterior walls of both sections are covered with horizontal, lapped weatherboard with 4-1/2" to 5" exposure. There are double cornerboards of about 4" wide. Most of the weatherboard on the long sides of the wing's first storey has been replaced. The enclosed porch is sided with German shiplap siding, applied during the 1940s. The weatherboard is continuous from the main wall up into the central gable. In the center of the gable is a double-hung 2-over-2 window with triangularly-pointed upper sash. Its trim is plain and wide.

The main section is built over a crawl space; the foundation is built of brick and has been parged. The foundation of the wing is stone. Under the first wing room, the dining room, is a cellar, which tapers off into a crawl space toward the rear of the wing. The foundation and some sills appear to have been used for a previous building, one whose axis may have been the other direction from that of the present wing. There is an indication of a previous chimney base in the area under the entry in the southeast side of the dining room. Most of the stone appears to have been re-used in the new foundation. An old man, who worked on the farm before the new house was built, told the present owner's father that there was indeed a building in the location of the dining room and that it extended out to the northeast, beyond the present wing porch there.

There are four chimneys, as is most usual with this type of house. One is located at each side outside the central hall, within the side rooms. This moving from the formerly traditional gable-end chimney location that was typical of the later of this type of house freed the gable end for decorative treatment and addition of windows for additional light. Accordingly, a three-part, one-storey bay is in the northeast end of the main section, and on the other end there is a centered window on each storey. The chimneys located near the center of the house probably were more efficient as well. They rise through the roof ridge at each side of the central gable. These chimneys are built of quite bright-red brick. They have a two-course band just below chimney-top. The other two chimneys are wing chimneys, one at the rear dining room wall and one at the rear gable-end of the wing, for the kitchen. They rise through the roof ridge. The dining room chimney has a four-course cap and the kitchen chimney three courses of corbelling, out and in.

The roofs are covered with metal roofing, both standing-seam type and corrugated, dating from the 1950s. They replaced wood shingles.

The main entry is in the central bay of the main section's southeast side. The architrave is wide and tall, 5'-9" wide by 9'-0" tall at the center, including the sill. The architrave is quite simple in comparison to some (continued) Continuation page 7.2

K-632

others in similar houses. The trim is 5" wide and plain except for a 9/16" inside bead. The sill is wood. There are double wooden screen doors that appear original or very early; each has one panel over two. There is a three-light transom, over which the head trim is slightly pedimented. The double main doors are typical catalogue doors of the period, with bold bolection molding around the panels that is 2-1/4" wide, with 2-3/8" square corner blocks having incised concentric circles (bullseyes). Each door has a large, vertical top panel, a small, horizontal central panel, and a lower almost square panel. The panels are recessed and slightly raised with applied panel molding and the bolection molding besides. In the center of each panel is an applied raised and beveled panel framed with compound symmetrical trim. The hinges are decorative Victorian cast hinges. The original operating hardware is in place, of embossed, cast brass--knobs and keyhole with escutcheon. There is a box lock.

Main-section windows are double-hung with 2-over-2 lights. Second-storey windows are shorter than those of the first storey. The are trimmed in the same manner as the main entry, including the pedimented head trim. Muntins are wide, and the sills are double. The first-storey shutters have a top section of movable louvers and a lower section of a plain recessed panel with ogee-and-bevel panel molding. Second-storey shutters are entirely with movable louvers. On the west west-end window the shutters have 1-over-1 panels.

8. Significance

48

	istoric a -1499 a -1599X a -1699X a -1799 a -1899 c	s of Significance rcheology-prehistoric griculture rchitecture rt ommerce ommunications	; 	communit conservat economic education engineerin	y planning ion s	 	landscape architect law literature military music philosophy politics/government	science sculpture social/ humanitarian theater
Specific	dates Cir	ca 1880	Buil	der/Archi	tect			
check:	and/or	e Criteria:				_E	_FG	
	Level of	Significance: _	nat:	ional _	_state	lo	ocal	

Prepare both a summary paragraph of significance and a general statement of history and support.

In a number of ways the house at Federal Hill Farm is typical of the large, frame, five-bay-wide, 2-1/2 storey Victorian Gothic Revival farmhouses with central gable built in all parts of Kent County during the last quarter of the nineteenth century. This sort of house was the most common style and form for houses built by the county's most prosperous farmers, who very likely were enabled to do so through the bumper peach and pear crops harvested and sold during this period. Much of this farm, like seemingly every other farm along the Sassafras River, was planted in orchards during the period when these houses were built. Stylistically, this house is especially notable for the fine, almost lacy front-porch trim that arches between the posts, with a center drop. The farm is also notable for several of its outbuildings. There is an unusually long barn, measuring about 122 feet, that may have been built in several stages but is essentially a bank barn more often seen in Pennsylvania and Cecil County . Near the house there is a large planked meathouse, and farther back on the property is a small one-room-with-loft structure that if not a slave cabin was the dwelling of free farm help. It is strikingly similar to Charley's House (K-322), a dwelling that was moved from the extension of Court Street in Chestertown to the Kent Museum property at Turner's Creek. Most of these small dwellings, probably housing a considerable number of people all over the county, have been lost, whereas the bigger, finer houses survive out of proportion to their numbers initially. The big main house and the small dwelling provide an interesting study in contrasts.

(Continued)

Continuation Page 8.1

One wonders about any possible connection of the name Federal Hill Farm with the Federal Hill area of Baltimore. However, the name is an old one. The farm was designated by that name in an 1834 deed conveying the property from John L. Wilmer and William D. Wilmer, both of Kent County, to Ebenezer Welch of Kent County. (Kent County Land Records, JN6/350) The present house, of course, was not there at this time, though the one whose fragment now appears to be under the dining room may have been. The selling price was \$1,477.50, or at least the amount mentioned in the deed. Since Thomas Jacobs was yet to become owner of this farm, the creek that borders the farm on the northeast naturally was not yet known by his name. It was called Herring Creek, evidently because at that time the herring still came up the Sassafras that far during the spawning season. The size of the farm was 246+ acres.

Ebenezer Welch, who was a vestryman of St. Clement's Church and a part owner of the Swantown Mill to the west on Route 290 as well as a farmer. owned the property until his death, which probably was soon after writing his will dated January 29, 1858, for in it he says he is "weak in body." Besides making provisions for freeing his slaves and providing them with land, he left the farm to his nephew Thomas A. Jacobs, though an income was to be provided his wife from the farm if her stated income from other sources was insufficient. Some of his other bequests were also charged against the farm. Jacobs evidently got the farm subject to a number of financial commitments. In the early 1880s he built the present house, but by 1896 he was on his way to losing the farm because he was unable to pay his creditors. It was first assigned to Charles T. Westcott and John D. Urie in trust. They were authorized to sell to convert as much of his property as possible into cash. The trustees sold the farm at public sale to Andrew Woodall of Georgetown, the shipping, grain and lumber entrepreneur who seemed to collect Kent and Cecil County farms as investments, owning over 30 by the time of his death in 1906. Woodall paid \$7,7750 for the farm, still 246 acres. The farm is still in the Woodail family. After his death in 1906, the present owner's grandmother Emily A. Woodall, wife of James F. M. Woodall (a Woodall had married a Woodall), inherited this farm along with others after the division of Andrew Woodall's estate into six portions." After her death, it passed to her two heirs, and then to the sons of one of them, one of whom was the father of the present owner.

Acreage of n	ominated property					
-	name				Quadrangl	e scale
-	ces do NOT compl		ences		C C	
A L L L Zone Ea	asting North	ing	B Zone	Easting		Northing
c			D		t i i t	
			······································	i <u>Lit</u> in		
			H 1		┶╍┷╍┙ ╽╴╴╷╹	
Verbal bour	ndary description an	d justification				
List all stat	es and counties for	properties overl	apping state or	county bo	undaries	·····
state		code	county		······ ,	code
state		code	county			code
11. F	orm Prepa	red By				
name/title Mo	rearct O Faller	Surmonor Co	noultont	· .		
<u>Ma</u>	rgaret Q. Fallaw County Commission					
organization	-			date J:	une 19,	1986
	Court House					•4600

city or town Chestertown state Maryland

street & number

Church Alley

The Maryland Historic Sites Inventory was officially created by an Act of the Maryland Legislature to be found in the Annotated Code of Maryland, Article 41, Section 181 KA, 1974 supplement.

telephone

7.78-3499

The survey and inventory are being prepared for information and record purposes only and do not constitute any infringement of individual property rights.

return to: Maryland Historical Trust Shaw House 21 State Circle Annapolis, Maryland 21401 (301) 269-2438

I



51

September 1, 2022

Dr. Al Townsend Kent County Board of Appeals 400 High Street Chestertown, MD 21620

RE: 22-55 Andrew and Emily Kaiser – Variance (Development in Buffer)

Dear Dr. Townsend,

At its meeting on September 1, 2022, the Kent County Planning Commission reviewed the application of Andrew and Emily Kaiser, requesting a buffer variance to partially renovate an existing residential dwelling by adding a small mudroom to the landward side of the principal structure. An existing stoop and partial walkway are to be demolished and replaced with the mudroom and associated stoop and steps for a net gain of 26.75 square feet of permanent disturbance within the buffer. A buffer mitigation plan for the permanent disturbance that exceeds the required 3:1 ratio and which will be located between the improvements and the water has been proposed. This 2.666-acre property is located at 24212 Comegys Bight Lane in the Seventh Election District and is zoned Resource Conservation District (RCD).

Following discussion, the Planning Commission voted to make a favorable recommendation for the variance to add a mudroom to an existing structure, permanently disturbing the buffer. The Planning Commission recommends the following conditions should the Board of Appeals grant approval:

- Buffer mitigation as proposed will be implemented within two growing seasons and will be maintained to ensure survivability.
- The variance will lapse after the expiration of one year if no substantial construction in accordance with the plans herein presented occurs.

The decision was based on the following findings of fact:

- The variance will not cause a substantial detriment to adjacent or neighboring property.
- The variance will not change the character of the neighborhood or district.
- The variance is consistent with the Comprehensive Plan and general intent of the Land Use Ordinance.
- The practical difficulty is that the house is entirely in the buffer, which was not caused by the applicant's own action.
- Granting of a variance will be in harmony with the general sprit and intent of Critical Area Law and County regulations.
- The addition will not negatively impact water quality, fish, or wildlife or plant habitat.
- The granting of a variance will not confer upon the applicants any special privilege that would be denied by this Ordinance to other lands or structures.
- A literal interpretation of the Ordinance would deprive the applicants of rights commonly enjoyed by other properties in similar areas within the Critical Area.

Sincerely, Kent County Planning Commission

Jennies J. Hickman

Joe Hickman Chair

FJH/mc

cc: Andrew and Emily Kaiser John Hutchison, Architect



To:Kent County Planning CommissionFrom:Mark Carper, Associate PlannerMeeting:September 1, 2022Subject:Andrew and Emily Kaiser
Variance – Buffer

Executive Summary

REQUEST BY THE APPLICANT

Andrew and Emily Kaiser are requesting a buffer variance to partially renovate an existing residential dwelling. The applicants propose to remove a stoop, stairs, and part of a walkway in order to add a mudroom, stoop, and stairs on to the landward side of the residential structure, resulting in 26.75 square feet of permanent impact to the buffer. In addition, an existing one-story screened porch on the waterfront side will be rebuilt and a second story will be added to it. The renovation will not encroach further into the buffer. Lot coverage allowed for this property is 17,420 square feet. Current lot coverage is 17,153 square feet. The proposed project would increase lot coverage to 17,180 square feet. The 2.66-acre property is located at 24212 Comegys Bight Lane in the Seventh Election District and is zoned Resource Conservation District (RCD).

PUBLIC PROCESS

Per Article IX, Section 2.2 of the Kent County *Land Use Ordinance*, the Planning Commission shall review and make a recommendation to the Board of Appeals for variances. The Board of Appeals may authorize variances from ... buffer requirements so as to relieve practical difficulties or other injustices arising out of the strict application of the provisions of this Ordinance.

SUMMARY OF THE STAFF REPORT

The applicant has addressed specific and general performance standards. The intent of the variance provision is to set forth the procedures and standards for variances and waivers from certain enumerated provisions of this Ordinance. The Board of Appeals may authorize variances so as to relieve practical difficulties or other injustices arising out of the strict application of the provisions of the Ordinance. The applicants meet the majority of criteria for being granting a variance due to the practical difficulty of the entirety of the home being in the 100-foot buffer.

STAFF RECOMMENDATION

Staff recommends forwarding a favorable recommendation to the Board of Appeals for approval of the buffer variance with the following conditions:

- Buffer mitigation as proposed will be implemented within two growing seasons and will be maintained to ensure survivability.
- The variance will lapse after the expiration of one year if no substantial construction in accordance with the plans herein presented occurs.

TO:	Kent County Planning Commission
SUBJECT:	#22-55 – Andrew and Emily Kaiser
	Variance – Buffer
DATE:	August 25, 2022

DESCRIPTION OF PROPOSAL

Andrew and Emily Kaiser are requesting a buffer variance to partially renovate an existing residential dwelling by adding a small mudroom to the landward side of the principal structure. The principal dwelling was constructed in 1970, and County records indicate that it has 1,944 square feet of above grade living area. This 2.666-acre property is located at 24212 Comegys Bight Lane in the Seventh Election District and is zoned Resource Conservation District (RCD).

An existing stoop and partial walkway, equaling 42.75 square feet, are to be demolished. To be constructed are 35.75 square feet for the mudroom and 33.75 square feet for new stoop and steps, for a net gain of 26.75 square feet of permanent disturbance within the buffer. A buffer mitigation plan for the permanent disturbance that exceeds the required 3:1 ratio and is to be located between the improvements and the water has been proposed. In addition, an existing one-story screened porch on the waterfront side will be rebuilt and a second story will be added to it. The renovation will not encroach further into the buffer. Lot coverage allowed for this property is 17,420 square feet. Current lot coverage is 17,153 square feet. The proposed project would increase lot coverage to 17,180 square feet.

RELEVANT ISSUES

- I. Development in the Buffer
 - A. *Comprehensive Plan*: "Maintain, enforce and if necessary, strengthen existing regulations for floodplains and buffers." (Page 86)
 - B. *Applicable Law*: Article V, Section 2.7.B.3.a of the Kent County Land Use Ordinance establishes the standards for development in the buffer:
 - i. Development activities, including structures, roads, parking areas, and other impervious surfaces, mining, and related activities, or septic systems shall not be permitted within the minimum 100-foot buffer. This restriction does not apply to water-dependent facilities that meet the criteria set forth below.
 - C. Staff and TAC Comments:
 - Development activity of this nature is not permitted in the buffer; therefore, the applicant
 has applied for a buffer variance to partially renovate an existing residential dwelling,
 including a mudroom with associated steps that will result in 26.75 square feet of
 permanent impact to the buffer.
 - The Critical Area Commission (CAC) has reviewed this application and does not oppose the buffer variance. The CAC recommends that the required 3:1 mitigation be located between the improvements and the shoreline to maximize water quality benefits.

II. Variance

A. *Applicable Law*: Article IX, Section 2.2, Variances of the Kent County *Land Use Ordinance* authorizes the Board of Appeals to grant variances from the yard (front, side, or rear), height, bulk, parking, loading, shoreline cliff, 15% slope, pier length, impervious surface, stream protection corridor, and buffer requirements so as to relieve practical difficulties or other injustices arising out of the strict application of the provisions of this Ordinance.

In the Critical Area, for a variance of 15% slope, impervious surface, or buffer requirements, it being the purpose of this provision to authorize the granting of variation only for reasons of demonstrable and exceptional unwarranted hardship as distinguished from variations sought by applicants for purposes or reasons of convenience, profit, or caprice.

In order to grant a variance, the Board of Appeals must find all of the following:

- a. That the variance will not cause a substantial detriment to adjacent or neighboring property.
- b. That the *variance* will not change the character of the neighborhood or district.
- c. That the *variance* is consistent with the *Comprehensive Plan* and the general intent of this Ordinance.
- d. That the practical difficulty or other injustice was caused by the following:
 - i. Some unusual characteristic of size or shape of the property.
 - ii. Extraordinary topographical or other condition of the property.
 - iii. The use or *development* of property immediately adjacent to the property, except that this criterion shall not apply in the *Critical Area*.
- e. That the practical difficulty or other injustice was not caused by the applicants own actions.
- f. That within the *Critical Area* for *variances* of 15% *slope, impervious surface*, or *buffer* requirements:
 - i. The granting of a *variance* will be in harmony with the general spirit and intent of the *Critical Area* Law and the *regulations* adopted by Kent County
 - ii. That the granting of a *variance* will not adversely affect water quality or adversely impact fish, wildlife, or *plant habitat*.
 - iii. That the application for a *variance* will be made in writing with a copy provided to the *Critical Area* Commission.
 - iv. That the strict application of the Ordinance would produce an unwarranted hardship.
 - v. Such hardship is not shared generally by other properties in the same zoning district and the same vicinity.
 - vi. The authorization of such *variance* will not be a substantial detriment to adjacent property and that the character of the district will not be changed by the granting of the *variance*.
 - vii. That a literal interpretation of this Ordinance deprives the applicant of rights commonly enjoyed by other properties in similar areas within the *Critical Area* of Kent County.
 - viii. That the granting of a *variance* will not confer upon an applicant any special privilege that would be denied by this Ordinance to other lands or *structures*.
 - ix. Due to special features of a site, or special conditions or circumstances peculiar to the applicant's land or *structure*, a literal enforcement of this Ordinance would result in *unwarranted hardship* to the applicant.
 - x. The Board of Appeals finds that the applicant has satisfied each one of the *variance* provisions.

- xi. Without the *variance*, the applicant would be deprived of a use of land or a *structure* permitted to others in accordance with the provisions of the critical area program.
- g. In considering an application for a *variance*, the Board shall consider the reasonable use of the entire parcel or lot for which the *variance* is requested.
- h. In considering an application for a *variance*, the Board of Appeals shall presume that the specific *development* activity in the Critical Area that is subject to the application and for which a *variance* is required does not conform with the general purpose and intent of this Ordinance and the Critical Area Law.
- i. The Board may consider the cause of the *variance* request and if the *variance* request is the result of actions by the applicant, including the commencement of *development* activity before an application for a *variance* has been filed.
- B. Staff and TAC Comments:
 - The Comprehensive Plan advocates for the maintenance, enforcement, and, if necessary, strengthening of existing regulations for floodplains and buffers. The intent of the Ordinance is to set the standards for variances from certain enumerated provisions.
 - The practical difficulty is that the entirety of the principal structure is within the 100-foot buffer.
 - As the proposed impact is minimal and the required mitigation has been agreed upon, the granting of the variance will be in harmony with the general spirit and intent of the Critical Area Law and Kent County regulations.
 - The granting of the variance will not adversely affect water quality or adversely impact fish, wildlife, or plant habitat.
 - Homes on adjacent and nearby properties are not within the 100-foot buffer and do not share the same practical difficulty.
 - Authorization of the variance will not be a substantial detriment to adjacent property and the character of the district will not be changed.
 - Mudrooms are a desirable and common feature of waterfront homes, and a literal interpretation of this Ordinance would deprive the applicants the rights commonly enjoyed by other properties in similar areas.
 - The granting of a variance will not confer upon the applicants any special privilege that would be denied by this Ordinance to other lands or structures.
 - Without a variance, the applicant would be deprived of use of a structure permitted to others in accordance with the provisions of the critical area program.
 - The Critical Area Commission has recommended that the Board of Appeals make its decision based upon the variance findings set forth in Article IX, §2.2.3h of the Kent County Land Use Ordinance and COMAR 27.01.12.04, both of which address whether the proposed activity conforms with the general purpose and intent of the Ordinance and Critical Area Law. With the limited impact and the clear intent to mitigate, along with other environmental improvements on the property, Staff has determined that the proposed activity conforms with the general purpose and intent of the Ordinance and Critical Area Law.

STAFF RECOMENDATION

Staff recommends forwarding a favorable recommendation to the Board of Appeals for approval of the buffer variance to remove a stoop, stairs, and part of a walkway in order to add a mudroom, stoop, and stairs on to the landward side of the residential structure, resulting in 26.75 square feet of permanent impact to the buffer. Staff further recommends the following:

- Buffer mitigation as proposed will be implemented within two growing seasons and will be maintained to ensure survivability.
- The variance will lapse after the expiration of one year if no substantial construction in accordance with the plans herein presented occurs.

Larry Hogan Governor Boyd K. Rutherford Lt. Governor



Charles C. Deegan Chairman Katherine Charbonneau Executive Director

STATE OF MARYLAND CRITICAL AREA COMMISSION CHESAPEAKE AND ATLANTIC COASTAL BAYS

August 23, 2022

Mr. Mark Carper Kent County Department of Planning, Housing and Zoning 400 High Street Chestertown, Maryland 21620

Re: Andrew and Emily Kaiser Buffer Variance Request (22-55) 24212 Comegys Bight Lane (TM 52, P 35)

Dear Mr. Carper:

Thank you for submitting information regarding the project referenced above for review and comment. The applicant requests a Buffer variance in order to partially renovate an existing residential dwelling. The property is 2.66 acres in size, located on lands designated as Resource Conservation Area (RCA), and zoned Residential Conservation District (RCD). The applicant proposes to remove and replace in-kind an existing screened-in porch that will also include a second story above the porch; the porch and addition are located on the waterside of the residential dwelling. In addition, the applicant proposes to remove a stoop, stairs, and partial walkway in order to add a mudroom, stoop, and stairs onto the landward side of the residential dwelling, resulting in 26.75 square feet of permanent impacts to the Buffer. Lastly, the applicant proposes to add a second story home office onto the existing garage, located outside of the Buffer.

The proposed total lot coverage on site is 17,179 square feet (14.8%). No clearing is proposed; however, the residential structure and associated amenities are located wholly within the Buffer; therefore, 26.75 square feet of permanent impacts will occur within the Buffer.

Based on the information provided, we do not oppose this Buffer variance request. Mitigation at a 3:1 ratio is required for permanent impacts to the Buffer as per COMAR 27.01.09.01-2. Locating the plantings between the improvements and the shoreline is recommended to maximize water quality benefits. The applicant shall provide a Buffer Management Plan as per COMAR 27.01.09.01-3 to the County for review and approval that includes species, size, spacing and schedule of plantings, and maintenance activities and survivability assurance.

Kaiser Buffer Variance (22-55) August 23, 2022 Page 2

In addition, when deciding the proposed buffer variance request, the Board of Appeals shall make its decision based upon the variance findings set forth in Article IX, §2.2.3h of the Kent Land Use Ordinance and COMAR 27.01.12.04.

Finally, it is unclear if the proposed home office above the garage constitutes as a dwelling unit per the County and Critical Area definition. We note that density in the RCA is limited to 1 dwelling unit per 20 acres; however, the County may consider one additional dwelling unit per lot or parcel if it complies with the provisions found in Natural Resources Article 8-1808.1(e)2. We recommend that the County work with the applicant to clarify this matter, including determining if a non-conversion agreement is necessary for the home office.

Thank you for the opportunity to review and provide comments. Please include this letter in your file and submit it as part of the record for the variance. Please notify the Commission of the decision made in this case. If you have any questions, please feel free to contact me at 410-260-3481 or tay.harris@maryland.gov.

Sincerely,

Tay E. HARRIS

Tay E. Harris Natural Resources Planner KC 285-22

BOARD OF APPEALS APPLICATION

Kent County Go 400 High Street • Che	Planning, Housing and Zoning overnment Center estertown, MD 21620) • 410-810-2932 (fax)
IN THE MATTER OF THE APPLICATION OF: (Name, Address and Telephone Number of Applicant)) ADDREW AND EMMY KASCO	For Office Use Only: Case Number/Date Filed: Filed by:
24212 COMEGYS BLOGHT LONDE	Applicant: Planning Commission:
CHESTERTOWN, MD. 21620	Date of Hearing: Parties Notified: Notice in Paper:
Email: EMILY, FINTEL. LEWSETZ OG GMDIL. COM	Property Posted:
Please provide the email of the one person who will be reperson will be contacted by staff and will be the person r additional information to any other interested parties. E	responsible for forwarding the comments or requests for
TO THE KENT COUNTY BOARD OF APPEALS: In	accordance with Article Section
of the Kent County Zoning Ordinance, as amended, reque	st is hereby made for:
Appealing Decision of Kent County Zoning Administration Special Exception Nonconforming Us	
DESCRIPTION OF PROPERTY INVOLVED:	
Located on: (Name of Road, etc.) 24212 LOMENES	BILLAT LANE
In the Election District of Kent County.	
Size of lot or parcel of Land: Map: 0052 Parcel: 0135	Deed Ref:
List buildings already on property: MMN HOLSE, G	- XBB-GE
If subdivision, indicate lot and block number:	· · · · · · · · · · · · · · · · · · ·
If there is a homeowner's association, give name and addre	ess of association:
PRESENT ZONING OF PROPERTY: RESOURCE	CONSERVATION DISTRICT
DESCRIPTION OF RELIEF REQUESTED: (List here in	n detail what you wish to do with property that requires
the Appeal Hearing.) BUILD A SMALL MUDROOM	while the BUFFERE BUT NO
MOSEDE TO SHOREWNE THOSE ELAST	TNG HOUSE. FLASTING BUILDING
PACES HARDSHIP DUE TO BUNN	ENTITLELY W/IND. BOPFER
If appealing decision of Zoning Administrator, list date of t	heir decision:
Present owner(s) of property: ANDREN AND FAMILY	1 KAUSGAZ Telephone: 410, 810, 4550

If Applicant is not owner.	please indicate	your interest in this property:

Has property involved ever been subject to a previous application? <u>unknow</u>

If so, please give Application Number and Date:____

PLEASE FILL IN BELOW, OR ATTACH HERETO, A SKETCH OF THIS PROPERTY.

List all property measurements and dimensions of any buildings already on the property.

Put distances between present buildings or proposed buildings and property lines.

NAMES OF ADJOINING PROPERTY OWNERS:

Owner(s) on the North: CHARLES E. CONKUNK

Owner(s) on the South: M. RUTER
Owner(s) to the East: COMEGYS GUELL.
Owner(s) to the West: DONALS FREDERICE HEWES
Homeowners Association, name and address, if applicable:

BY SIGNING THIS APPLICATION, I GRANT MEMBERS AND ALTERNATE OF THE BOARD OF ZONING APPEALS THE RIGHT TO ENTER ONTO THE PROPERTY FOR THE PURPOSE OF VIEWING THE SITE OF THE APPLICATION OR APPEAL.

Signature of Owner/Applicant/Agent or Attorney

Please file this form at 400 High Street, Chestertown, MD 21620 accompanied by <u>\$350.00</u> filing fee made payable to the <u>County Commissioners of Kent County</u>. The filing fee for appeals of a Zoning Administrator's decision is \$250.00. If you have any questions, please contact the Clerk at 410-778-7467.

NOTICE: Neither the Board of Appeals nor the Planning Department is required to make out this Application. If the Planning Department assists you, it cannot be held responsible for its contents.

Applicants arriving more than 10 minutes after the scheduled hearing will not be heard and will be re-scheduled at the applicant's expense.



August 25, 2022

Re: JHA Project #21031 - Comegys Bight Renovations 24212 Comegys Bight Lane, Chestertown MD Buffer Variance Narrative

To whom it may concern,

The following narrative are comments I would like to make in support of our request for a Buffer Variance for a new Mudroom addition of the house addressed above.

- A. Prior to employing my office to design this project, and also subsequently, the owners have polled some of their neighbors to see if anyone would be apposed to the Mudroom Addition or Garage Second Floor Addition, both of which shown in my drawings that are labeled, "Variance Submission", and dated 29 July, 2022. To date, they have have received no objections from their neighbors only comments of support. The design of the mudroom and 2nd Floor Garage additions, have been intentionally modest, and within keeping of the modest aesthetic of surrounding residences and farmland.
- B. The Owner's of the property, Andrew and Emily Kaiser, are presented with a practical difficulty which was <u>not</u> created by the Owner's actions. The entire existing house, built circa 1970, resides within the 100' buffer, and thusly, to change the footprint in any way, requires a buffer variance.
- C. The purpose of the mudroom, is to allow for the Kaisers to have an entry to the house which can be <u>safely</u> used by their two children, who are active with sports and summer camps. The current layout of the house does not have any reasonable interior space for a mudroom. We also considered an addition at the front door, but that would be less safe because of the main stairway to the second floor being in that location, and would be visually less attractive (and also would still be within the 100' buffer). We consider the proposed location on the side of the house to be a good solution, as it is aesthetically in keeping with the rest of the house, it is adjacent to the current Laundry, and the addition is designed in an area presently occupied (partially) by a paved pathway and large masonry stoop, totaling 43 sq ft of current impervious coverage which will be "swallowed up" by the addition. As a result, the new addition and stoop only create an additional 27 sq ft of impervious coverage for the property.
- D. The 27 sq ft of additional impervious coverage has been addressed with a Buffer Planting Plan shown on Sheet A0.03 of the submitted drawings. Being within the buffer, the required credits shall be the total new coverage multiple by a factor of 3. Thusly, the required credits required for this project is 81 sq ft). We have proposed a new Sweetly Magnolia (totaling 150 sq ft credits) between the house and the water, as shown on the drawings. Also on Sheet A0.03, are lot coverage calculations provided by surveyor Mike Scott, with new coverage calculations provide by me. The total allowable impervious area of the lot is listed at 17,420 sq ft. The total existing impervious coverage is 17,153 sq ft and the total lot coverage after construction, is proposed to be 17,180 sq ft. Thusly, after the proposed construction, the property is still within the limits of 15% coverage as established within the Land Use Ordinance, and accordingly will not adversely affect water quality, or adversely impact fish, wildlife, or plant habitat.
- E. As intimated in Item A above, it is our opinion that the proposed construction will not be a substantial

Page 1 of 2



Page 2 of 2

62

detriment to any adjacent property and the character of the surrounding Zoning district will not be changed by the granting of this variance. The construction has been purposely designed to be modest, and in keeping with the adjacent Architecture.

F. The Owners are parents who both work as consultants from their home. As with many other parents with school age children, the owners wish to have a living space that also accommodates the needs of their active children. A Mudroom is a <u>very</u> common need for active families. The residence was designed and built circa 1970, and the needs and living patterns of families has certainly evolved since then. However, the circumstances of the existing residence being entirely within the buffer, restricts the owners from having similar spaces that they would otherwise be allowed, if the building was not within the buffer.

I trust the above comments will help you understand the this project and why we consider our request for a Variance to be reasonable, and not in conflict with the County's Land Use Standards.

My sincerest thank you, for your time and consideration,

. (

John C. Hutchison, AIA John Hutchison Architecture

GENERAL CONSTRUCTION NOTES

1. DESIGN LIVE LOADS: ROOF: 25 PSF

FLOOR: 40 PSF

DESIGN DEAD LOADS: ROOF: 10 PSF FLOORS: 10 PSF

WIND:

115 MPH, ULTIMATE DESIGN WIND SPEED 3 SECOND GUST. EXPOSURE CATEGORY C.

DESIGN CATEGORY A. SEISMIC

2. FOOTINGS: PLACE FOOTINGS ON FIRM, DRY NON FROZEN, NON-ORGANIC SUB-GRADE. VERIFY MINIMUM ALLOWABLE BEARING CAPACITY OF 2000 PSF. REMOVE SOFT SOILS ENCOUNTERED DURING EXCAVATION FOR FOOTINGS. BACKFILL THESE EXCAVATIONS AND AREAS REQUIRING STRUCTURAL FILL WITH CLEAN, MOIST, GRANULAR SELECT MATERIAL TYPE GW, GP, GM, SM, SW, OR SP PER USCS. PLACE IN 8" MAXIMUM LIFTS. COMPACT TO 95% MAXIMUM DRY DENSITY AS DETERMINED BY MODIFIED PROCTOR TEST (ASTM D1557). THE EXISTING SUB-GRADE MATERIAL IS BELIEVED TO BE UNDISTURBED, CLEAN, AND GRANULAR (SAND), HOWEVER CERTAIN AREAS OF THE SITE MAY BE OTHERWISE. IT IS THE CONTRACTOR'S RESPONSIBILITY TO FIELD VERIFY, BY MEANS AND METHODS TO BE DETERMINED BY HIM, THAT THE BEARING CAPACITY OF THE SUB-GRADE IS SUFFICIENT AND MEETS THESE SPECIFICATIONS. AT A MINIMUM, THE EXPOSED SUB-GRADE BELOW ALL FOOTINGS SHALL BE DENSIFIED IN PLACE BY A HAND-HELD VIBRATORY COMPACTOR OR SIMILAR DEVICE. ANY SOFT AREAS IDENTIFIED DURING THE COMPACTION PROCESS SHALL BE REMOVED.

3. CONCRETE: COMPLY WITH AMERICAN CONCRETE INSTITUTE ACI 301 "SPECIFICATION FOR STRUCTURAL CONCRETE FOR BUILDINGS" (LATEST EDITION). COMPRESSIVE STRENGTH @ 28 DAYS, 3000 PSI. AIR ENTRAINMENT: ASTM C260, AIR ENTRAIN ALL EXTERIOR CONCRETE. REINFORCING STEEL: ASTM A615, 60 KSI DEFORMED BARS.

4. CONCRETE UNIT MASONRY: COMPLY WITH AMERICAN CONCRETE INSTITUTE ACI 531.1 "SPECIFICATION FOR CONCRETE MASONRY CONSTRUCTION (LATEST EDITION). HOLLOW LOAD BEARING (HLB): ASTM C90 GRADE N, TYPE I MOISTURE CONTROLLED UNITS. COMPRESSIVE STRENGTH: FM = 1500 PSI MINIMUM. MORTAR: ASTM C270, TYPE S. GROUT: ASTM C476 OR 3000 PSI CONCRETE PER NOTE 3. HORIZONTAL JOINT REINFORCEMENT: ASTM A82, GALVANIZED. REINFORCED STEEL: ASTM A615, 60 KSI DEFORMED BARS.

5. CRUSHED STONE: ASHTON #57 AGGREGATE, WASHED, UNIFORMLY GRADED AND FREE DRAINING. MECHANICALLY COMPACT OR ROLL.

6. STRUCTURAL STEEL: COMPLY WITH AMERICAN INSTITUTE OF STEEL CONSTRUCTION (AISC) "SPECIFICATION FOR THE DESIGN, FABRICATION AND ERECTION OF STRUCTURAL STEEL FOR BUILDINGS (LATEST EDITION). STEEL SHAPES AND PLATES: ASTM A36. FASTENERS: ASTM A325. ANCHOR BOLTS: ASTM A307. PRIMER PAINT: FABRICATOR'S STANDARD RUST INHIBITING PRIMER. WELDS: COMPLY WITH AWS D1.1 "STRUCTURAL WELDING CODE." GROUT FOR BASE PLATES: NON-SHRINK, HIGH EARLY STRENGTH.

7. FASTENERS: IN ACCORDANCE WITH INTERNATIONAL RESIDENTIAL CODE FOR ONE AND TWO FAMILY DWELLINGS (2000), TABLE NO. R-402.3A, "FASTENING SCHEDULE FOR STRUCTURAL MEMBERS." PROVIDE BLOCKING, BRIDGING AND BRACING PER SAME CODE. AT A MINIMUM, PROVIDE BRIDGING AT EACH END OF JOIST, AND SOLID BRIDGING OR VERTICAL 2X6 BLOCKING BELOW ALL INTERIOR BEARING PARTITIONS.

8. FRAMING SPECIALTIES: ARE TO BE AS MANUFACTURED BY SIMPSON OR APPROVED EQUAL, AND ARE TO BE USED ONLY IN STRICT ACCORDANCE WITH MANUFACTURER'S RECOMMENDATION.

9. FRAMING CLIPS AND ANCHORS: ASTM A526, MINIMUM 16 GAUGE. PROVIDE TIE DOWN ANCHORS FOR ALL JOISTS AND RAFTERS. FASTENERS AND ANCHORS FOR EXTERIOR LOCATIONS, IN GROUND CONTACT, HIGH HUMIDITY LOCATIONS, AND WHERE CONNECTED TO TREATED WOOD SHALL BE AS PER NOTE #11.

10. JOIST HANGERS: ASTM A526 MINIMUM, 16 GAUGE, SIZED AND PROFILE TO SUIT APPLICATION (UNLESS OTHERWISE NOTED), GALVANIZED FINISH. PROVIDE HANGERS FOR ALL FLUSH FRAMED JOISTS. HANGERS FOR EXTERIOR LOCATIONS, IN GROUND CONTACT, HIGH HUMIDITY LOCATIONS, AND WHERE CONNECTED TO TREATED WOOD SHALL BE HOT-DIPPED GALVANIZED AFTER FABRICATION.

11. PRESSURE TREATED LUMBER: WOOD EXPOSED TO THE ENVIRONMENT, WOOD DESIGNATED "PRESSURE TREATED", AND WOOD BOLTED IN CONTACT WITH MASONRY, SHALL BE #2 SOUTHERN PINE OR BETTER. PRESSURE IMPREGNATED WITH ALKALINE COPPER QUAT (ACQ) IN ACCORDANCE WITH AMERICAN WOOD PRESERVERS ASSOCIATION (AWPA) STANDARD C1. P.T. SILL PLATES TO BE BOLTED TO FOUNDATION USING GALVANIZED ANCHOR BOLTS. ALL FASTENERS (NAILS, BOLTS, STRAPS, ETC) SHALL COMPLY WITH ASTM A153. HANGERS TO BE SIMPSON STRONG-TIE ZMAX OR EQUIV. FLASHING AND PRESSURE TREATED LUMBER TO BE COPPER OVER ICE AND WATER SHIELD.

12. POINT LOADS: UNLESS OTHERWISE NOTED, COLUMNS IN EXTERIOR WALLS TO BE (3) 2X6'S. NAIL EACH FACE OF OUTSIDE (2) STUDS WITH (2) 10D NAILS AT 6" O.C. STAGGERED. PROVIDE SOLID BLOCKING BELOW ALL COLUMNS, TO TRANSFER LOAD DIRECTLY TO SOLID FRAMING, OTHER THAN TJI.

13. OPENINGS: UNLESS OTHERWISE NOTED, PROVIDE DOUBLE JOIST AROUND ALL FLOOR AND ROOF OPENINGS.

14. MULTI-PLY DIMENSIONAL LUMBER BEAMS: SHALL BE NAILED WITH 3 ROWS OF 10D NAILS AT 8" O.C. STAGGERED. BEAMS LOADED ON ONE FACE ONLY SHALL BE BOLTED WITH 5/8" DIA. BOLTS AT 16" O.C. STAGGERED (U.N.O.).

EXTERIOR WALLS: UNLESS OTHERWISE NOTED, TO BE 2X6 STUDS AT 16" O.C., WITH 1/2" A.P.A. RATED GROUP 1 SHEATHING. NAIL ALL PANEL EDGES WITH 8D NAILS AT 24" O.C. AND INTERMEDIATE STUDS WITH 8D NAILS AT 6" O.C.

16. INTERIOR SHEAR WALLS: SHOWN ON THE PLAN ARE TO BE SHEATHED ON BOTH FACES WITH 1/2" A.P.A. RATED GROUP 1 SHEATHING. BLOCK ALL UNSUPPORTED EDGES. NAIL ALL PANEL EDGES WITH 10D NAILS AT 3" O.C. AND INTERMEDIATE STUDS WITH 10D NAILS AT 6" O.C. INTERIOR SHEAR WALLS SHALL EXTEND TO THE UNDERSIDE OF THE FLOOR SHEATHING ABOVE. NAIL THROUGH SHEATHING INTO WALL DOUBLE TOP PLATE WITH (2) 10D NAILS @ 4"O.C. AS AN ALTERNATIVE, LOCATE JOIST(S) DIRECTLY ABOVE SHEAR WALL AND EXTEND SHEATHING UP SIDE OF JOIST(S). NAIL SHEATHING TO JOISTS(S) AS INDICATED ABOVE.

17. ALL WORK SHALL COMPLY WITH APPLICABLE LOCAL AND STATE CODES, ORDINANCES, REGULATIONS, AMENDMENTS, AND OTHER AUTHORITIES HAVING JURISDICTION. WORK SHALL COMPLY WITH INTERPRETATIONS OF LOCAL BUILDING OFFICIALS. IF LOCAL INTERPRETATIONS OF LOCAL BUILDING OFFICIALS ARE AT VARIANCE WITH THESE DOCUMENTS, INFORM THE ARCHITECT PRIOR TO PROCEEDING WITH THE WORK.

18. ALL EXISTING CONSTRUCTION AND FEATURES THAT ARE TO REMAIN AS PART OF THE PROJECT SHALL BE PROTECTED FROM DAMAGE THROUGHOUT THE PERIOD OF CONSTRUCTION WORK. ANY DAMAGED CONSTRUCTION OR FEATURES SHALL BE REPLACED AT THE EXPENSE OF THE CONTRACTOR TO THE SATISFACTION OF THE OWNER WITH MATERIALS EQUIVALENT OR SUPERIOR TO THE ORIGINAL ITEM(S).

19. CONTROL DUST AND DEBRIS AND PREVENT FROM CONTAMINATING ADJACENT AREAS.

20. ALL DIMENSIONS AND EXISTING CONDITIONS SHALL BE CHECKED AND VERIFIED BY THE CONTRACTOR AT THE SITE PRIOR TO COMMENCEMENT OF WORK. VERIFY LAYOUT OF NEW WORK PRIOR TO COMMENCEMENT OF WORK: COORDINATE LAYOUT WITH ARCHITECT FOR REQUIRED FIELD ADJUSTMENTS.

21. HOLD INDICATED DIMENSIONS. DO NOT SCALE DRAWINGS. RESOLVE ANY DISCREPANCIES BEFORE BEGINNING WORK.

22. WHERE DRAWINGS ARE IN CONFLICT WITH OTHER DRAWINGS, SPECIFICATIONS, OR DETAILS, CONTRACTOR SHALL NOTIFY THE ARCHITECT FOR CLARIFICATION PRIOR TO INSTALLATION.

23. GENERAL NOTED AND TYPICAL DETAILS APPLY THROUGHOUT THE JOB UNLESS OTHERWISE NOTED. WHERE CONDITIONS ARE NOT SPECIFICALLY SHOWN OR DETAILED, THE WORK SHALL COMPLY WITH THE DETAILS INDICATED FOR SIMILAR CONDITIONS.

24. UNLESS OTHERWISE NOTED, ALL FRAMING DIMENSIONS FOR NEW CONSTRUCTION ARE TO FACE OR CENTERLINE OF FRAMING MEMBERS AS INDICATED ON DRAWINGS.

25. KEEP CONSTRUCTION SITE SECURE FROM UNAUTHORIZED ENTRY AT ALL TIMES AND PROVIDE REQUIRED SAFETY PROTECTION FOR ALL BUILDING OCCUPANTS.

26. KEEP WORK AREA BROOM CLEAN AT END OF EACH DAY. REMOVE DEBRIS DAILY FROM JOB SITE. UPON COMPLETION PROVIDE FINAL CLEANING TO MEET CLIENT'S APPROVAL.

27. PROVIDE TEMPORARY LIGHTING AND SWITCHING THROUGHOUT PRIOR TO COMMENCEMENT OF CONSTRUCTION.

28. PROJECT WORK SHALL NOT INTERRUPT THE OWNER'S GENERAL BUILDING OPERATION OF PROJECT SITE. OWNER SHALL BE GIVEN WRITTEN NOTICE OF ANY FORESEEABLE INTERRUPTION 72 HOURS PRIOR TO INTERRUPTION.

29. COORDINATE PROJECT SITE ACCESS, DUMPSTER LOCATION, EQUIPMENT STORAGE, STAGING AREAS, MATERIAL STORAGE, MATERIAL DELIVERY AND DEBRIS REMOVAL WITH OWNER. COORDINATION SHALL INCLUDE APPROPRIATE SCHEDULING TO MEET OWNER'S DAILY OPERATION.

30. IMMEDIATELY ALERT CLIENT AND ARCHITECT OF ANY UNSAFE OR QUESTIONABLE CONDITIONS DISCOVERED OR CAUSED DURING THE PERIOD OF CONSTRUCTION.

31. CONTACT ARCHITECT OF FIELD CONDITIONS WHICH DO NOT AGREE WITH INTENDED WORK DESCRIBED IN CONSTRUCTION DOCUMENTS OR CONFLICTING SITUATIONS WHICH EFFECT INTENDED SCOPE OF WORK.





Change Date

Sheet Index

Name	D	Drawing
nce Submission		
	A	0.01
	A	0.02
	A	0.03
	A	1.01a
	A	1.01b
	A	1.02a
	A	1.02b
	A	1.03a
	A	1.03b
	A	2.01
	A	2.02
	A	2.03
	A	2.04
	A	3 <i>.0</i> 1
	A	3.02
	A	3.03
	A	9.01
	A	9.02
	A	9.03

Issue Na Varianc

ıg #	Drawing Name	Issued	Issued Date
	Cover Sheet		-
	Site Plan – Existing		-
	Site Plan – Proposed		-
	First Floor Plans - House		-
	1st Floor Plans - Garage		-
	2nd Floor Plans - House		-
	2nd Floor Plans - Garage		-
	Roof Plan-House		-
	Roof Plan-Garage		-
	Exterior Elevations 1 - House		-
	Exterior Elevations 2 - House		-
	Exterior Elevations 1 - Garage		-
	Exterior Elevations 2 - Garage		-
	Building Sections 1-House		-
	Building Sections 2 - House		-
	Building Sections - Garage		-
	Exterior 3D Views 1		-
	Exterior 3D Views 2		-
	Birds-Eye Views – 1		-

Comments

Comegys Bight Renovations and Additions

24212 **Comegys Bight Lane** Chestertown, MD 21620 Kent County

tor

Andrew and Emily Kaiser

zoning Information

Property Address: Lot and Block Info: Zoning Designation: Min. Front Yard Setback: Min. Side Yard Setback: Min. Rear Yard Setback: Max. Impervious Area Allowed: xxSF

24212 Comegys Bight Lane Chestertown, MD 21620 Parcel 0135, Map 0052, Grid 0004E Resource Conservation District Water - 100'

Max Structure Height: Max Accessory Height: Max ?? Size: 1,200 sqft

Applicable Codes:

Building Requirements: 2018 International Building Code (IBC) and local amendments. 2018 International Existing Building Code (IEBC) and local amendments.

XXSF

Mechanical Requirements: 2018 International Plumbing Code 2018 International Mechanical Code

Electrical Requirements: 2018 National Electrical Code and local amendments

Energy Requirements: 2018 International Energy Conservation Code

of Bedrooms after Proposed Construction

Accessibility Code: _____Not Applicable

Fire Code: 2018 NFPA 1 Uniform Fire Code 2018 NFPA 101 Life Safety Code

Building Data:

Number of Stories: Building Height: Existing Residence Pro. Office over Garage

Building is Sprinklered:

Water Service:

Sewage Disposal:

Building has Fire Alarm:

of Existing Bedrooms

2 Story 25'-6" 21'-7 1/2"

NO NO Private Private



Note: Drawings are not authorized for Permit or Construction unless affixed with a Professional Seal and Signature of the

rchitect below. Drawings authorized for Construction must also be stamped "Issued for Construction" above the Sheet Title below. Drawings stamped "Preliminary" or "For Permit Only" ar

not authorized for Construction.

Chestertown, MD 21620 410.449.0466 johnhutcharch@gmail.cor www.johnhutcharch.com

Drawings and Specifications as instruments of service are and shall remain the property of the Architect. They are not to be used on extensions of the project, or other projects, except by agreement in writing and appropriate compensation to the Architect.

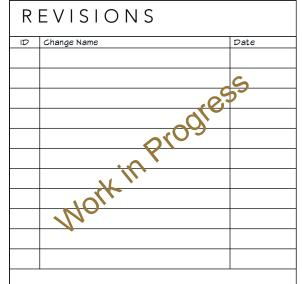
The General Contractor is responsible for confirming and correlating dimensions at the job site. The Architect will not be responsible for construction means, methods, techniques, sequences, or procedures, or for safety precautions and programs n connection with the project. © John Hutchison Architecture

Project Number: JHA 21031

Comegys Bight **Renovations and** Additions

24212 Comegys Bight Lane Chestertown , MD 21620 Kent County

for Andrew and Emily Kaiser



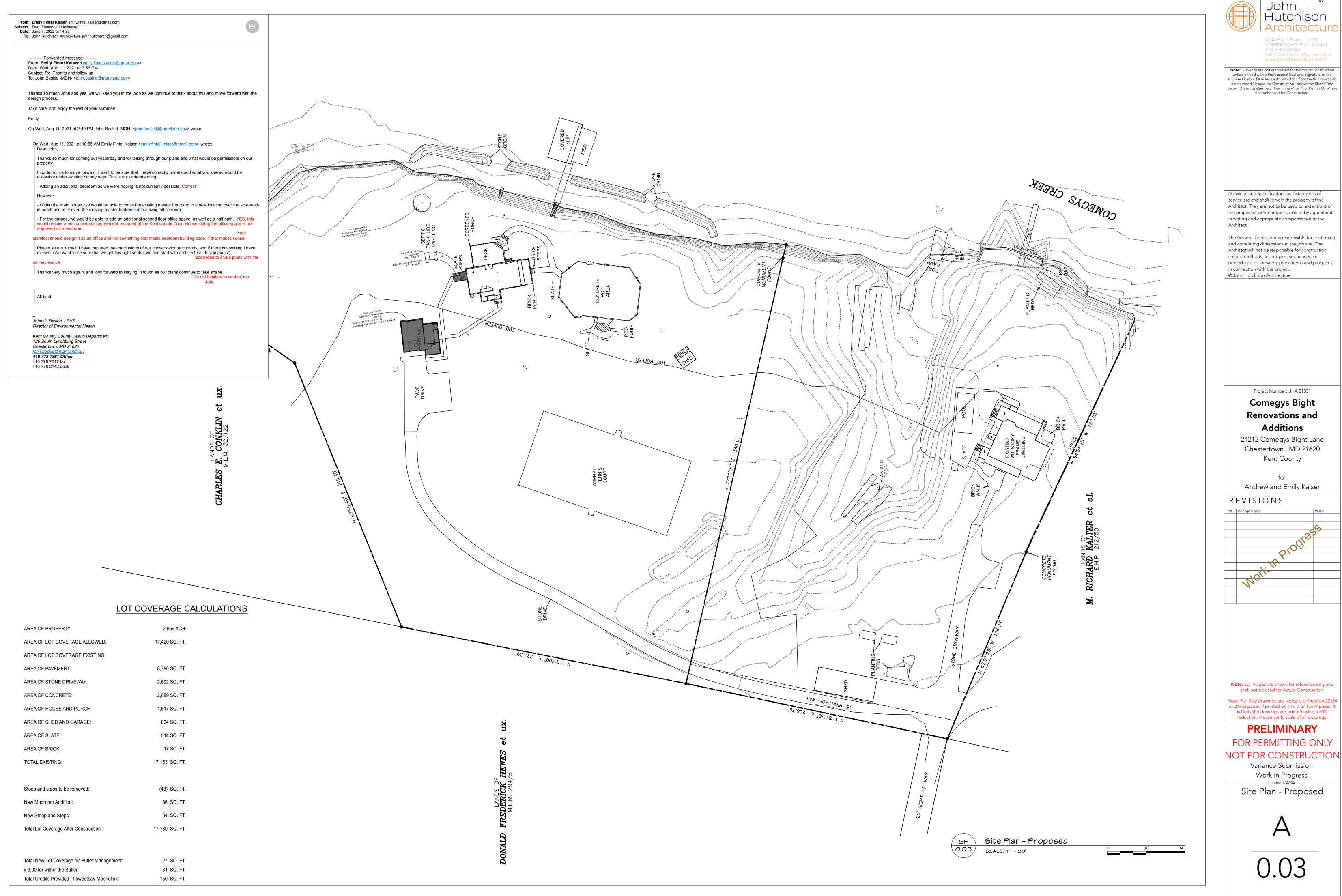
Note: 3D Images are shown for reference only and shall not be used for Actual Construction.

Note: Full Size drawings are typically printed on 22x34 or 24x36 paper. If printed on 11x17 or 13x19 paper, it is likely the drawings are printed using a 50% reduction. Please verify scale of all drawings.

PRELIMINARY

FOR PERMITTING ONLY NOT FOR CONSTRUCTION Variance Submission Work in Progress Printed: 7/29/22 Cover Sheet





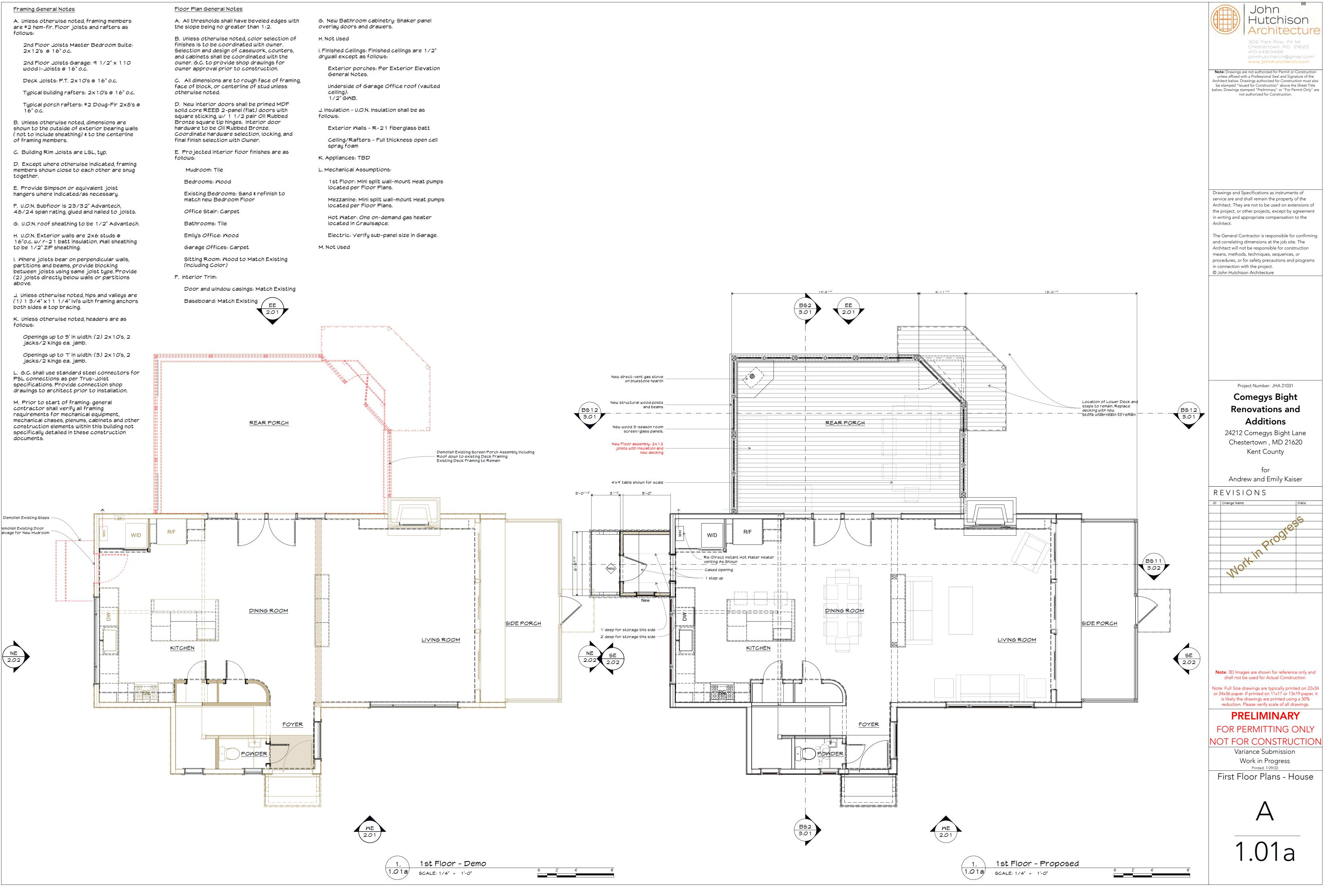
AREA OF PROPERTY:	2.666 AC.±
AREA OF LOT COVERAGE ALLOWED:	17,420 SQ. FT.
AREA OF LOT COVERAGE EXISTING:	
AREA OF PAVEMENT:	8,790 SQ. FT.
AREA OF STONE DRIVEWAY:	2,692 SQ. FT.
AREA OF CONCRETE:	2,689 SQ. FT.
AREA OF HOUSE AND PORCH:	1,617 SQ. FT.
AREA OF SHED AND GARAGE:	834 SQ. FT.
AREA OF SLATE:	514 SQ. FT.
AREA OF BRICK:	17 SQ. FT.
TOTAL EXISTING:	17,153 SQ. FT.
Stoop and steps to be removed:	(43) SQ. FT.
New Mudroom Addition:	36 SQ. FT.
New Stoop and Steps:	34 SQ. FT.
Total Lot Coverage After Construction:	17,180 SQ. FT.
Total New Lot Coverage for Buffer Management:	27 SQ. FT.
x 3.00 for within the Buffer:	81 SQ. FT.
	81 SQ. FT. 150 SQ. FT.
Total Credits Provided (1 sweetbay Magnolia):	100 SQ. FI.

jacks/2 kings ea. jamb.

face of block, or centerline of stud unless

- Sitting Room: Wood to Match Existing (Including Color)
- Baseboard: Match Existing
 - ΕE 2.01

- spray foam





Framing General Notes

A. Unless otherwise noted, framing members are #2 hem-fir. Floor joists and rafters as follows:

2nd Floor Joists Master Bedroom Suite: 2×12's @ 16" 0.c.

2nd Floor Joists Garage: 9 1/2" x 110 wood I-Joists @ 16" o.c.

Deck Joists: P.T. 2x10's @ 16" o.c.

Typical building rafters: $2 \times 10^{\circ}$ @ 16" o.c.

Typical porch rafters: #2 Doug-Fir 2x8's @ 16" O.C.

B. Unless otherwise noted, dimensions are shown to the outside of exterior bearing walls (not to include sheathing) & to the centerline of framing members.

C. Building Rim Joists are LSL, typ.

D. Except where otherwise indicated, framing members shown close to each other are snug together.

E. Provide Simpson or equivalent joist hangers where indicated/as necessary.

F. U.O.N. Subfloor is 23/32" Advantech, 48/24 span rating, glued and nailed to joists.

G. U.O.N. roof sheathing to be 1/2" Advantech.

H. U.O.N. Exterior walls are 2x6 studs @ 16"0.c. w/r-21 batt insulation. Wall sheathing to be 1/2" ZIP sheathing.

I. Where joists bear on perpendicular walls, partitions and beams, provide blocking between joists using same joist type. Provide (2) joists directly below walls or partitions above.

J. Unless otherwise noted, hips and valleys are (1) 1 3/4" × 1 1 1/4" IVI's with framing anchors both sides @ top bracing.

K. Unless otherwise noted, headers are as follows:

Openings up to 5' in width: (2) 2x 10's, 2 jacks/2 kings ea. jamb.

Openings up to 7' in width: (3) 2x10's, 2 jacks/2 kings ea. jamb.

L. G.C. shall use standard steel connectors for PSL connections as per Trus-Joist specifications. Provide connection shop drawings to architect prior to installation.

M. Prior to start of framing: general contractor shall verify all framing requirements for mechanical equipment,

mechanical chases, plenums, cabinets and other construction elements within this building not

General Demolition Notes

- A. Remove partitions, walls, floor and roof systems, and other associated construction as indicated on demolition plans.
- B. Terminate all electrical lines in walls and ceilings in a safe and secure manner and in accordance with all applicable local, state and national codes.

C. Secure and protect existing main electrical panels during demolition.

D. Protect existing exposed foundation walls from damage.

E. Secure all drains/soil line inlets with plumbing caps and/or covers as required.

F. Securely store all removed lighting and plumbing fixtures, furniture and equipment as per owner's direction.

G. Remove all demolition debris from site in full accordance with all applicable local, state and national codes and regulations. prevent in jury to personnel and damage to adjoining property. maintain any existing rights of way.

H. Protect all surfaces indicated to remain (windows, doors, frames, walls etc.) from damage during demolition.

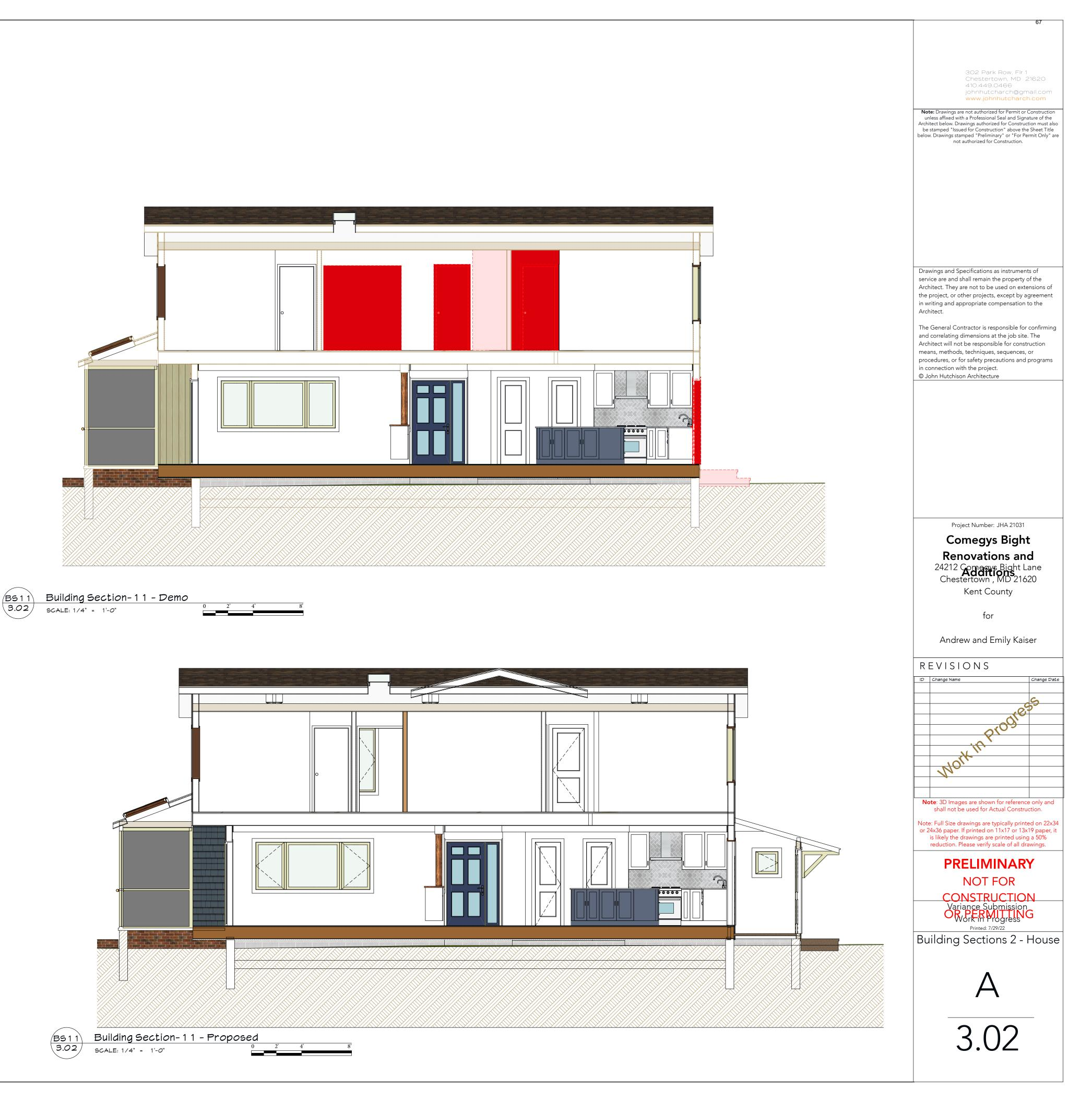
I. Secure all hvac equipment, ductwork, electrical equipment and cabling to remain.

J. Prior to demolition, G.C. to verify all temporary shoring and bracing of all existing construction to remain.

K. For all existing roof structures to remain: demolish existing finish roofing material and install new per proposed roof plan.

L. For all existing exterior walls to remain: demolish existing finish siding material and install new per proposed plans and elevations.

M. On demolition drawings, construction identified with dashed red lines is scheduled for demolition. bring any discrepancies or questions to the attention of the Architect.





69

September 1, 2022

Dr. Al Townsend Kent County Board of Appeals 400 High Street Chestertown, MD 21620

RE: 25809a Still Pond Neck, LLC – Special Exception Utility-Scale Solar Energy System in the Agricultural Zoning District (AZD)

Dear Dr. Townsend,

At its meeting on September 1, 2022, the Kent County Planning Commission reviewed the application of 25809a Still Pond Neck, LLC, requesting a special exception for a utility-scale solar energy system in the Agricultural Zoning District (AZD) on an 85-acre farm owned by Raymond and Joyce Stoltzfus. The property is located at 26001 Still Pond Neck Road in the Third Election District and is on the southwest corner of the intersection of Still Pond Neck Road and Still Pond Road. The proposed 1 MW array of panels will be enclosed within a perimeter fence with an area of 5 acres on the northwestern corner of the property, and the entrance will be from Still Pond Neck Road. All setback, landscaping, and structural requirements have been addressed in the site plan. The surrounding area is predominantly farmland and woodland.

Following discussion, the Planning Commission voted to make a favorable recommendation for the special exception of a utility-scale solar energy system in the AZD. The Planning Commission recommends the following conditions should the Board of Appeals grant approval:

- The applicant obtains all state and federal permits.
- The project shall comply with all the bond-related requirements as listed in Article VI, Section 11 of the Land Use Ordinance.
- Final site plan approval is granted by the Planning Commission.

The decision was based on the following findings of fact:

- Traffic Patterns will not be affected, there will be no impact to community facilities and services, and there will be minimal noise and no odor, noxious materials, or other nuisances.
- The proposal is consistent with the Comprehensive Plan and with the general intent and the use, design, and environmental standards found in the Land Use Ordinance.
- Year-round screening, as specified in the Land Use Ordinance, shall be provided, and the panel array will not exceed the maximum allowable height.
- The solar collection system will be incidental to the use of the farm, and it will not adversely impact adjacent properties, water quality, fish, or wildlife and plant habitat.

Sincerely, Kent County Planning Commission

Jennis J. Hickman

Joe Hickman Chair

FJH/mc

cc: Seth Shafer, P.E. Pivot Energy Bruce Wilson, Pivot Energy Ted Hastings, Becker Morgan Group



TO:Kent County Board of AppealsFROM:Mark Carper, Associate PlannerMEETING:September 1, 2022SUBJECT:25809a Still Pond Neck, LLCSpecial Exception – Utility-Scale Solar in the AZD

Executive Summary

REQUEST BY APPLICANT

The applicant, 25809a Still Pond Neck, LLC, is requesting a special exception to construct and operate a utility-scale solar energy system in the Agricultural Zoning District (AZD) on an 85-acre farm owned by Raymond and Joyce Stoltzfus. The property is located on the southwest corner of the intersection of Still Pond Neck Road and Still Pond Road in the Third Election District, and it has been assigned the street address of 26001 Still Pond Neck Road. The application has been revised and resubmitted in order to comply with a related Zoning Text Amendment adopted on August 2, 2022.

The area is predominantly farmland with scattered residential properties. The proposed 1 MW array of panels will be enclosed within a perimeter fence with an area of 5 acres on the northwestern corner of the property, and the entrance will be from Still Pond Neck Road. All setback, landscaping, and structural requirements have been addressed in the site plan. Assessments for glare and visibility indicate that the proposed solar array would be unnoticeable and would not reflect glare on adjacent properties or roadways. The proposal is not inconsistent with the Comprehensive Plan, and there will be no adverse impacts to adjacent properties or the surrounding area.

PUBLIC PROCESS

Per Maryland State Law and Article VII, Section 6.2 of the Kent County *Land Use Ordinance*, the Planning Commission shall review and make a recommendation to the Board of Appeals for special exceptions.

SUMMARY OF THE STAFF REPORT

The intent of the special exception provisions is to provide for certain uses, which because of their unique characteristics, cannot be distinctly listed as a permitted use in a particular District. The Board of Appeals must consider the impact of such uses upon neighboring uses, the surrounding area, and the public need for the particular use at the particular location. Limitations and standards are established by the special exception performance standards.

The applicant has addressed all specific and general performance standards and has outlined its proposed uses onsite. The proposed use meets the standards and requirements for a special exception for a utility-scale solar energy system in the AZD.

STAFF RECOMMENDATION

Staff recommends that the Planning Commission send a favorable recommendation to the Board of Appeals in granting the special exception with the following conditions:

- The applicant obtains all state and federal permits.
- The project shall comply with all the bond-related requirements as listed in Article VI, Section 11
 of the Land Use Ordinance.
- Final site plan approval is granted by the Planning Commission.
- The special exception will lapse after the expiration of one year if no substantial construction in accordance with the plans herein presented occurs.

TO:	Kent County Board of Appeals
SUBJECT:	25809a Still Pond Neck, LLC
	Special Exception – Utility-Scale Solar in the AZD
DATE:	August 25, 2022

DESCRIPTION OF PROPOSAL

The applicant, 25809a Still Pond Neck, LLC, is requesting a special exception to construct and operate a utility-scale solar energy system in the Agricultural Zoning District (AZD) on an 85-acre farm owned by Raymond and Joyce Stoltzfus. The property is located on the southwest corner of the intersection of Still Pond Neck Road and Still Pond Road in the Third Election District, and it has been assigned the street address of 26001 Still Pond Neck Road.

The area is predominantly farmland with scattered residential properties. The proposed 1 MW array of panels will be enclosed within a perimeter fence with an area of 5 acres on the northwestern corner of the property, and the entrance will be from Still Pond Neck Road. All setback, landscaping, and structural requirements have been addressed in the site plan. The proposal is not inconsistent with the Comprehensive Plan, and there will be no adverse impacts to adjacent properties or the surrounding area.

HISTORY

The application has been revised and resubmitted in order to comply with a related Zoning Text Amendment adopted on August 2, 2022. On first application for a special exception, the Planning Commission sent a favorable recommendation to the Board of Appeals for approval.

RELEVANT ISSUES

I. Special Exception – Specific Standards for Utility-Scale Solar Energy Systems on Farms in AZD and RCD

- A. Comprehensive Plan:
 - Retain the Agricultural Zoning District
- B. Applicable Law:

Article VI, Section 7.57.25 of the Kent County *Land Use Ordinance* grants the Board of Appeals the authority to grant a special exception for solar energy systems, utility scale, on farms in the AZD and RCD provided:

- a. A solar collection device or combination of devices are designed and located to avoid glare or reflection onto adjacent properties and adjacent roadways and shall not interfere with traffic or create a safety hazard.
- b. Screening, capable of providing year-round screening, is provided along all sides that do not collect energy.
- c. Roof mounted solar collection devices shall not extend more than 10 feet from the top of the roof. The total height of the *building*, including the solar collection devices, shall comply with the height regulations established for each zoning district.
- d. Solar collection devices shall not exceed 38 feet in height.
- e. The solar collection system shall be incidental to the use of the farm.
- f. Installation of the solar collection system shall not adversely impact adjacent properties.

- g. All *structures* associated with the solar collection system shall be neither visually intrusive nor inappropriate to their setting.
- h. All solar collection devices shall register with the Department of Emergency Services and shall submit a map noting the location of the solar collection devices and the panel disconnect.
- i. Other than wire size, there shall be no alteration of utility infrastructure to accommodate the system.
- j. The area of solar panel arrays may not exceed 5 acres. The area of the solar panel arrays shall be measured as the area within solar panel arrays' security fence. Adjacent properties shall not aggregate solar collection panels to achieve an area exceeding 5 acres.
- k. In AZD, only the five-acre maximum area of solar panel arrays, as measured in subsection j., is considered *development* and counted toward the maximum percentage of the property in lots.
- I. Tree removal shall be minimized and any removal shall be mitigated in accordance with the Critical Area Program requirements.
- m. The applicant shall demonstrate that a utility scale solar energy system shall not unreasonably interfere with the view of, or from, sites of significant public interest such as public parks, a national or state designated scenic byway, a *structure* listed in the Kent County Historic Site Survey, an historic district, or the Chesapeake Bay and its tributaries.
- C. Staff Comments:
 - A glare assessment was submitted, indicating that of ten observation points with potential for glare, only one was within a range that can cause temporary visual impairment in the form of an after-image (yellow glare). Due to the minimal slopes at the project site, the landscape screening buffer will effectively mitigate visibility of the array and any glare to this observation point and others and nearby roads. The proposed project will not interfere with traffic or create a safety hazard.
 - Year-round screening, as specified in the Land Use Ordinance, shall be provided, and the panel array will be lower than the maximum allowable height.
 - The solar collection system will be incidental to use of the farm, and it will not adversely impact adjacent properties.
 - The area of use, defined as the collection of solar panels and associated equipment to be enclosed in perimeter fencing, will not exceed 5 acres on site. The area of use does not include the required landscape buffers.
 - No tree removal is proposed, and a forest stand delineation has been submitted.
 - A visibility assessment has been provided, indicating that proposed buffer will successfully mitigate visibility from all of the observation points and the roads. Visibility is already mitigated by existing terrain, vegetation, and/or structures to 7 of the 10 observation points.
- II. Special Exception General Standards
 - A. Comprehensive Plan:
 - "Quality of Life and Sustainability: A high quality of life is achieved through universal stewardship of the land, water, and air resulting in sustainable communities and protection of the environment." (page 3)
 - B. Applicable Laws:

Article V, Section 1.3.26.5 of the *Kent County Land Use Ordinance* establishes that solar energy systems, utility scale on farms, may be granted as a special exception in the Agricultural Zoning District (AZD).

The Board shall make findings on the following where appropriate:

- 1. The nature of the proposed *site*, including its size and shape and the proposed size, shape, and arrangement of *structures*;
- 2. Traffic Patterns;
- 3. Nature of surrounding area;
- 4. Proximity of dwellings, *houses of worship*, schools, public *structures*, and other places of public gathering;
- 5. The impact of the *development* or project on community facilities and services;
- 6. Preservation of cultural and historic landmarks, significant natural features and trees;
- 7. Probable effect of noise, vibration, smoke and particulate matter, toxic matter, odor, fire or explosion hazards, or glare upon surrounding properties;
- 8. The purpose and intent of this Ordinance as set forth in Article II;
- 9. Design, environmental, and other standards of this Ordinance as set forth in Article V;
- 10. The most appropriate use of land and *structure*;
- 11. Conservation of property values;
- 12. The proposed *development's* impact on water quality;
- 13. Impact on fish, wildlife and *plant habitat*;
- 14. Consistency with the *Comprehensive Plan*, Land Use Ordinance, and where applicable the Village Master Plan;
- 15. Consistency with the Critical Area Program; and
- 16. Compatibility with existing and planned land use as described in the *Comprehensive Plan*, Land Use Ordinance, and where applicable the Village Master Plan.
- C. Staff Comments:
 - The entrance of this project is Still Pond Neck Road, which is a gateway road into the Village of Coleman, and, as such, a vegetated buffer of 60 feet around the perimeter of the site area has been proposed as required.
 - Traffic patterns will not be affected.
 - The surrounding area of the proposed site is predominantly farmland and woodland. The southern portion of the property is wooded, and a Forest Stand Delineation has been submitted for the 19.4 acres of existing forest.
 - Two residential properties are adjacent to the farm on the eastern side, and the Village of Coleman is approximately a half mile to the west. Landscape screening surrounding the energy system is planned as to the specifications of the Land Use Ordinance.
 - There will be no impact on community facilities and services.
 - The proposed use does not create an unacceptable impact by way of noise, odor, noxious materials, or other nuisances.
 - The proposed use of the structures and property should not have a negative impact on property values.
 - The proposed use will not have a negative impact on water quality or negative impact on fish, wildlife, or plant habitat.
 - The proposal is consistent with the Comprehensive Plan as it will provide zero emissions solar generating facilities to which DP&L customers would be eligible to sign up for the Community Solar benefits with a potential savings on electricity.
 - The proposal is consistent with the general intent and the use, design, and environmental standards found in the Land Use Ordinance.

STAFF RECOMMENDATION:

Staff recommends granting the special exception with the following conditions:

- The applicant obtains all state and federal permits.
- The project shall comply with all the bond-related requirements as listed in Article VI, Section 11
 of the Land Use Ordinance.
- Final site plan approval is granted by the Planning Commission.
- The special exception will lapse after the expiration of one year if no substantial construction in accordance with the plans herein presented occurs.

BOARD OF APPEALS APPLICATION

Kent County Department of Planning, Housing and Zoning Kent County Government Center

Kent County Government Center 400 High Street • Chestertown, MD 21620 410-778-7423 (phone) • 410-810-2932 (fax)

IN THE MATTER OF THE APPLICATION OF:	For Office Use Only:	
(Name, Address and Telephone Number of Applicant))	Case Number/Date Filed: Filed by:	
	Filed by:Applicant:	
26001 Still Pond Neck, LLC	Planning Commission:	
6865 Deerpath Road Suite 330	Date of Hearing: Parties Notified:	
Elkridge, MD 21075	Notice in Paper:	
Email:cory.mccandless@sgc-power.com	Property Posted:	
Email:		
Please provide the email of the one person who will be reperson will be contacted by staff and will be the person readditional information to any other interested parties. El	esponsible for forwarding the comments or requests for	
TO THE KENT COUNTY BOARD OF APPEALS: In a	accordance with Article <u>1 Part 8</u> Section <u>11</u>	
of the Kent County Zoning Ordinance, as amended, reques	st is hereby made for:	
Appealing Decision of Kent County Zoning Admi		
DESCRIPTION OF PROPERTY INVOLVED:		
Located on: (Name of Road, etc.) 26001 Still Pond Nec	k Road Corner of Still Pond Neck Road and Still Pond Road	
In the <u>Third</u> Election District of Kent County.		
Size of lot or parcel of Land:85 acresMap:12Parcel:98Lot #:	N/A Deed Ref: 424/ 342	
List buildings already on property: N/A		
If subdivision, indicate lot and block number: N/A		
If there is a homeowner's association, give name and addre	ess of association: N/A	
PRESENT ZONING OF PROPERTY: Agricultural Zon		
DESCRIPTION OF RELIEF REQUESTED: (List here in	n detail what you wish to do with property that requires	
the Appeal Hearing.) N/A		
If appealing decision of Zoning Administrator, list date of t	their decision:	
Present owner(s) of property: Raymond & Joyce Stoltzfus	Telephone: (717) 471-3130	

If Applicant is not owner, please indicate your interest in this property: 26001 Still Pond, LLC has entered in **766** an land-lease agreement with the landowners for a 1 MW AC solar energy array.

Has property involved ever been subject to a previous application? N/A

If so, please give Application Number and Date: N/A

PLEASE FILL IN BELOW, OR ATTACH HERETO, A SKETCH OF THIS PROPERTY.

List all property measurements and dimensions of any buildings already on the property.

Put distances between present buildings or proposed buildings and property lines.

NAMES OF ADJOINING PROPERTY OWNERS:

Owner(s) on the North: Thomas Simmons, Jr.	
	26004 Still Pond Neck Road, Still Pond MD, 21667
Owner(s) on the South:	Nancy Miller
	26050 Bessicks Corner Road, Still Pond, MD 21667
Owner(s) to the East:	Robert & Jean Payne
	25809 Still Pond Neck Road, Still Pond, MD 21667
Owner(s) to the West:	Cannery Road Farm, LLC
	5376 Easter Neck Road, Rock Hall, MD 21661

Homeowners Association, name and address, if applicable: N/A

BY SIGNING THIS APPLICATION, I GRANT MEMBERS AND ALTERNATE OF THE BOARD OF ZONING APPEALS THE RIGHT TO ENTER ONTO THE PROPERTY FOR THE PURPOSE OF VIEWING THE SITE OF THE APPLICATION OR APPEAL.

Signature of Owner/Applicant/Agent or Attorney

06/29/2022 Date

Please file this form at 400 High Street, Chestertown, MD 21620 accompanied by <u>\$350.00</u> filing fee made payable to the <u>County Commissioners of Kent County</u>. The filing fee for appeals of a Zoning Administrator's decision is \$250.00. If you have any questions, please contact the Clerk at 410-778-7467.

NOTICE: Neither the Board of Appeals nor the Planning Department is required to make out this Application. If the Planning Department assists you, it cannot be held responsible for its contents.

Applicants arriving more than 10 minutes after the scheduled hearing will not be heard and will be re-scheduled at the applicant's expense.



PROJECT NARRATIVE

26001 Still Pond Neck Road-Solar Project Number: 2022004.00 Date: April 27, 2022

Becker Morgan Group, Inc.

312 West Main Street Suite 300 Salisbury, Maryland 21801 410-546-9100



1.0 GENERAL SITE INFORMATION

PROJECT NAME:	Still Pond Neck Road - Solar
PROJECT LOCATION: Address: City, State, Zip: County: Nearest Intersection: Primary Street: Secondary Street:	Still Pond Neck Road Still Pond, Maryland 21667 Kent Still Pond Neck Road and Still Pond Road Still Pond Neck Road Still Pond Road
PARCEL NUMBER(s):	98
DEED(S):	424/ 342
PLAT(S)	None Available
JURISDICTION:	Kent County
DATE PREPARED:	March 31, 2022
PREPARED BY: Address: City, State, Zip: Contact Person: Phone: Email:	Becker Morgan Group, Inc. 312 West Main Street, Suite 300 Salisbury, Maryland 21801 Edward (Ted) Hastings 410-546-9100 thastings@beckermorgan.com
LANDOWNER: Address: City, State, Zip: Contact Person: email:	Raymond & Joyce Stoltzfus 267 Riverview Road Peach Bottom, Pennsylvania 17563-9717 Raymond Stoltzfus sell3130@gmail.com
DEVELOPER: Address: City, State, Zip: Contact Person: Phone:	25809A Still Pond Neck, LLC 6865 Deerpath Road, Suite 330 Elkridge, Maryland 21075 Cory McCandless 410-779-9377 ext. 608
PROPOSED BUILDING AREA	A: N/A
LOT SIZE:	85.00 acres
	Solar

TYPE OF PROJECT:

Solar

78 1

2.0 EXISTING SITE CONDITIONS:

٠	Total Site	85.00 acres±
٠	Wooded	19.35 acres±
•	Agricultural Use	65.65 acres±
•	Impervious	1,035 sq.ft.±
•	Hydraulic Soils Rating	B & C Soils (proposed array entirely in C Soils)
•	FEMA	24019C0215E
٠	Flood Zone Determination	Zone X – Areas outside the 0.2% annual chance flood
•	Existing Zoning	AZD – Agricultural Zoning District
•	Adjacent Zoning	
	 North 	AZD – Agricultural Zoning District
	■ South	AZD – Agricultural Zoning District
	■ East	AZD – Agricultural Zoning District
	 West 	AZD – Agricultural Zoning District
•	Environmental Concerns:	None Known
•	Road Frontage(s)	Still Pond Neck Road and Still Pond Road
٠	Site Access	Still Pond Neck Road
٠	State Wetlands	One small area onsite not within the project area.
		Source: MD Merlin Online
•	Streams	Yes. Not within the project area.
٠	Stream Buffer	Yes. 100' buffer not within the project area.
٠	Water	N/A
٠	Sewer	N/A
٠	Natural Gas	N/A
•	Electric	Delmarva Power
٠	Communications	N/A

SYNOPISIS

The existing site is predominantly an active farm field with 19.35-acre wooded area located on the southernly portion of the parcel along a well-defined gulley. A blue line stream, as shown on MD Merlin, is located on the west side of the site approximately 970 feet from Still Pond Neck Road. A 100-foot buffer is shown as stream protection. An approximate 495-foot compacted dirt access road is located off Still Pond Neck Road, that leads to a 1,035 sq.ft. concrete pad and a few scattered trees. What

www.beckermorgan.com

appears to be an abandoned irrigation well is located on the east side of the existing compacted dirt road, approximately 525 feet from Still Pond Neck Road.

3.0 PROPOSED SITE CONDITIONS:

The site is to be the location for a 1 MW Solar Array. The array footprint will be a maximum of five acres in size inclusive of the fencing encompassing the entire array. The site is in conformance with the following requirements as stated in SECTION 11. COUNTYWIDE STANDARDS FOR UTILITY-SCALE SOLAR ENERGY SYSTEMS:

- 200 feet from any lot line
- 200 feet from any road and/or right-of way
- 200 feet from any road / right-of-way within ½ mile of a town or village boundary that is the gateway into a town or village
- 200 feet from any residential use or zoning district
- The solar array shall be enclosed by a fence or other appropriate barrier at the interior edge of the required landscape buffer, or immediately adjacent to the solar array. The fence or barrier shall:
 - Secure the facility at all times to prevent unauthorized persons or vehicles from gaining access.
 - All access gates will provide a sign that identifies the responsible parties or owners with current contact information.
- Landscaping will be provided as follows:
 - Still Pond Neck Road has been established as gateway to Still Pond, Maryland, per the TAC meeting held on March 9, 2022, therefore a 60-foot-wide landscaped buffer will be provided on all sides of the array.
 - We are respectfully requesting a waiver for the 3-foot-tall berm to protect and maintain the existing drainage patterns of the site. The conditions for elimination of the berm as stated in SECTION 11. COUNTYWIDE STANDARDS FOR UTILITY-SCALE SOLAR ENERGY SYSTEMS will be met and shown in a landscaping plan, as designed by a licensed Landscape Architect.
- The Forest Conservation requirements will be met by on-site conservation. A Forest Stand Delineation has been submitted to Kent County for review.
- Stormwater management will be met by utilizing non-structural practices and by following MDE Stormwater Design Guidance for Solar Panel Installations. A Concept Stormwater Report has been submitted to Kent County for review.
- The limits of disturbance for the site does not contain any wetlands, wetland buffers, streams, and stream buffers.

www.beckermorgan.com

- Installation and maintenance will follow the Solar Standards, as stated in Section 11.
- Noise levels produced will be below the 45 dBAs threshold, as measured at the property line.

COMPLIANCE WITH KENT COUNTY ARTICLE VII, SECTION 7.57.25

- A single axis tracking system is being proposed for this site. The panels will remain perpendicular to the sun, therefore eliminating glare to any surrounding properties and roadways.
- Screening is being provided on all sides of the array in accordance with Section 11. View of the array will be completely obscured by both landscaping and fencing.
- The array will not exceed 38 feet in height.
- The array is situated so that the rest of the land can continue to be utilized for agricultural use.
- The installation for the system will take place entirely on the parcel it is to be located with only one access off of Still Pond Neck Road.
- The area within the fencing is no larger than the 5-acre.
- Other than wire size, there shall be no alteration of utility infrastructure to accommodate the system.
- No trees are to be removed as part of the project.
- The site is located outside the Critical Areas.

COMPLIANCE WITH KENT COUNTY COMPREHENSIVE PLAN

The project has taken into consideration Maryland's Twelve Planning Visions, as stated in the Kent County Comprehensive Plan and are as follows:

- Quality of Life and Sustainability: The use of solar energy generating facilities help protect the environment by creating emission free energy source that does not impact the environment.
- Public Participation: SGC Power sent a letter to the adjoining property owners explaining the project and that DP&L customers would be eligible to sign up for the Community Solar benefits with a potential savings up to 10% on their electric bill.
- Growth Areas: Not applicable to this project.
- Community Deign: Not applicable to this project.
- Infrastructure: This additional electric infrastructure will allow residents to subscribe to the solar program to decrease their current electric bill.
- Transportation: Not applicable to this project.
- Housing: Not applicable to this project.
- Economic Development: Not applicable to this project.

www.beckermorgan.com

- ₈₂ 5
- Environmental Protection: Though this project will utilize existing farmland, once the life cycle of the solar array is completed, the site will be decommissioned and returned to the existing conditions. The site could be returned to agricultural use after the removal of the system.
- Resource Conservation: A portion of the site will be put into a forest conservation area as a result of this project.
- Stewardship: The Community Solar provides the community with an opportunity to reduce their electric bill while protecting the natural resources since the site can be returned to agricultural use once the site has been decommissioned.
- Implementation: This site is in line with the State of Maryland goal of 50% of the State's energy coming from renewable sources by the year 2030.

SCHEDULE (PRELIMINARY)

Approval from all Agencies	February 2023
Obtain Permits	March 2023 - June 2023
Notice to Proceed	September 2023
Start Construction	December 2023
End Construction	May 2024

Note: These dates are estimated and may vary dependent on availability of materials and contractors.

26001 STILL POND NECK ROAD SOLAR PROJECT



	ST
	200 BRI.
TAX MAP 12 PARCEL 48 NF ROBERT & JEAN PAYNE DEOD BOOK 445 PAGE 80	BLUI (MD
	A Bartare
	/

LEGEND		
ITEM	EXISTING	PROPOSED
SANITARY GRAVITY SEWER LINE, SIZE & FLOW DIRECTION	→ EX. 10"S	──►10" S──
SANITARY SEWER FORCE MAIN, SIZE & FLOW DIRECTION	→EX. 10" F.M.	→12" F.M
SANITARY SEWER MANHOLE (S.M.H.)		
SANITARY SEWER CLEANOUT		
WATER MAIN & SIZE	——————————————————————————————————————	
FIRE HYDRANT	F.H.	F.H.
VATER VALVE (W.V.) OR METER (W.M.)		
STORM DRAIN MANHOLE (S.D.M.H.)		
STORM DRAIN LINE (CMP OR RCP)		
CATCH BASIN		
UTILITY POLE W/ OVERHEAD SERVICE (TELEPHONE OR ELECTRIC OR BOTH)	ø	<i>\$</i>
JNDERGROUND ELECTRIC	——————————————————————————————————————	
UNDERGROUND TELEPHONE		— — —U.T.— –
JNDERGROUND GAS MAIN	——————————————————————————————————————	<u> </u>
PAVEMENT TO BE REMOVED	N/A	
CONCRETE CURB & GUTTER		
CONCRETE SIDEWALK, SLAB / PAVING		
MPERVIOUS SURFACED ROAD, DRIVE OR LOT		
NDIVIDUAL TREE OR BUSH	EVERGREEN DECIDUOUS	N/A
WIRE FENCE		xxx
AGRICULTURAL FENCE		
STOCKADE FENCE		
STRUCTURE (CONCRETE, WOOD, METAL, ETC.)		
RAINAGE DITCH OR SWALE		— —————
MBANKMENT SIDESLOPES (DOWN)		
CONTOUR	49	55
ELEVATION SPOT SHOT	43.55	[25.15] [25.50]
BENCH MARK		25.15 N/A
PROPERTY OR RIGHT-OF-WAY LINE	<u> </u>	IN/A
CENTERLINE		
LIGHT POLE	¢	★ ■ <u>●</u>
CONSTRUCTION NOTE	N/A	

KENT COUNTY, MARYLAND **THIRD ELECTION DISTRICT**

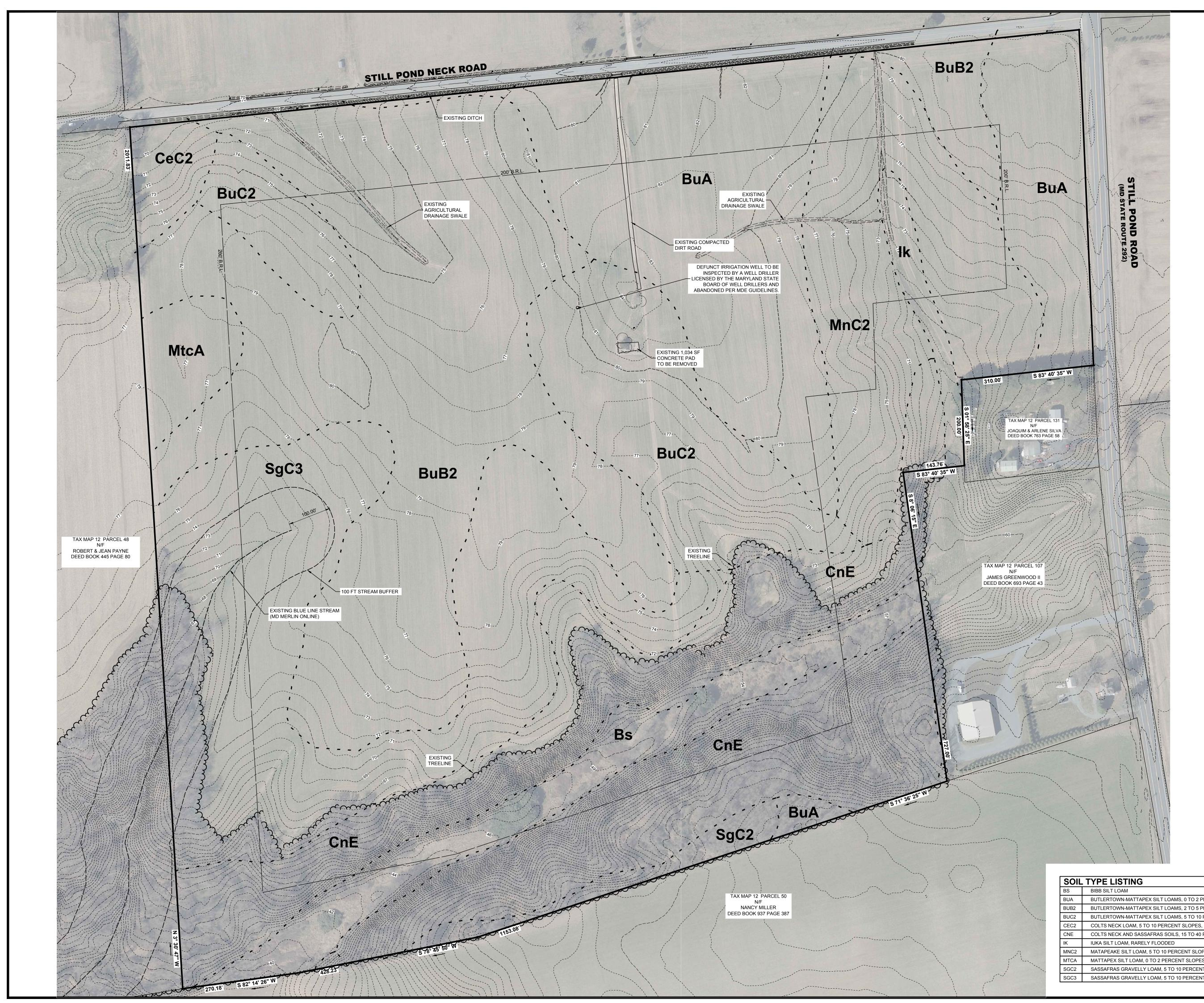


SHEET	INDEX
C-001	COVER SHEET
C-101	EXISTING CONDITIONS PLAN
C-201	SITE PLAN

	83
Prod Nark Rd Still Bond Rd Still Bond Rd SCALE : 1" = 2000'	BECKER MORGAN G R O U P ARCHITECTURE ENGINEERING Delaware 309 South Governors Avenue Dover, DE 19904 302.734.7950 The Tower at STAR Campus 100 Discovery Boulevard, Suite 102 Newark, DE 19713 302.369.3700 Maryland 312 West Main Street, Suite 300 Salisbury, MD 21801 410.546.9100 Morth Carolina 333 Jaeckle Drive, Suite 120 Wilmington, NC 28403 910.341.7600 www.beckermorgan.com
	PROJECT TITLE MDL-118 STILL POND NECK ROAD - SOLAR 26001 STILL POND NECK ROAD STILL POND KENT COUNTY, MD 21667 ELECTION DISTRICT 3
(RD. AND STILL POND RD.)	SHEET TITLE COVER SHEET
	0 15 30 60 SCALE: 1" = 30' ISSUE BLOCK
S AS FOLLOWS: JAL CHANCE FLOODPLAIN	Interference Date Description LAYER STATE: C-001 DROJECT NO.: 2022004.00 DATE: 04/27/2022 SCALE: 1" = 200' DRAWN BY: E.H.H. PROJ. MGR.: E.H.H. SHEET C-001 COPYRIGHT 2022

VICINITY MAP	SCALE : 1" = 2000'
	Still Pond Rd Still Pond Rd
11-1-	Still Po
Soleman SITE	۲
Saill Poo	d Nerk Rd

SITE NAME:	MDL118 - STILL POND NECK ROAD SOLAR
SITE ADDRESS:	26001 STILL POND NECK ROAD
	(SOUTHWEST CORNER OF STILL POND NECK RD. AND STILL POND RD.)
	WORTON, MD 21667
SITE OWNER:	RAYMOND & JOYCE STOLTZFUS
	267 RIVERVIEW ROAD
	PEACH BOTTOM, PA 17563-9717
DEVELOPER:	25809 STILL POND NECK, LLC
	C/O CORY MCCANDLESS
	6865 DEERPATH ROAD, SUITE 330
	ELKRIDGE, MD 21075
	410-779-9377
ENGINEER:	BECKER MORGAN GROUP, INC.
	C/O TED HASTINGS
	312 WEST MAIN STREET, SUITE 300
	SALISBURY, MD 21801
	410-546-9100
GEOGRAPHIC COORDINATE	S:
LATITUDE:	39°20'31.36"N
LONGITUDE:	76° 4'3.59"W
TAX MAP:	12
PARCEL:	98
DEED BOOK/PAGE: .PARCEL AREA:	424/ 342
).PARCEL AREA:	424/ 342 85 ACRES ±
LEASE AREA:	8.05 ACRES ±
AREA OF USE:	5.00 ACRES
LIMIT OF DISTURBANCE:	9.10 ACRES ±
B.LIMIT OF DISTURBANCE: B.JURISDICTION: B.ZONE:	KENT COUNTY
ZONE:	AGRICULTURAL ZONING DISTRICT (AZD)
6. MINIMUM YARD AND SETBAG	CK REQUIREMENTS FOR UTILITY SCALE SOLAR IS AS FOLLOWS:
FRONT:	200 FEET
REAR:	200 FEET
SIDE:	200 FEET
FLOOD ZONE DETERMINATION	ON:
(BASED ON FLOOD INSURAN	ICE RATE MAPS PROVIDED BY FEMA)
FIRM MAP: 24029C	0155D
EFFECTIVE DATE: MARCH	16, 2015
	AS DETERMINED TO BE OUTSIDE THE 0.2% ANNUAL CHANCE FLOODPLAIN
3. WATER AND SEWER NOT PF	ROPOSED FOR THE SITE

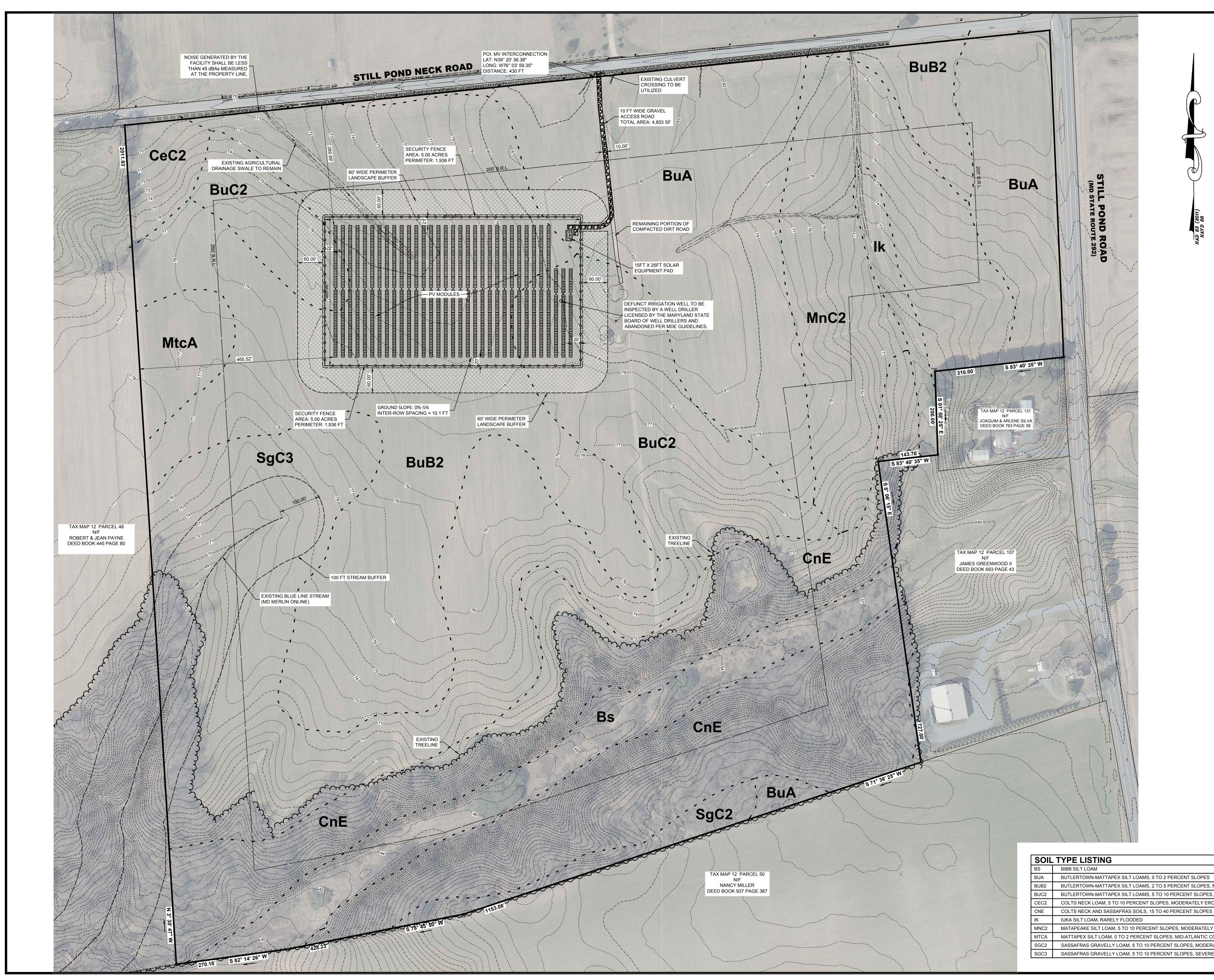


BECKRER BUDDECKER DE
PROJECT TITLE
MDL-118 STILL POND NECK ROAD - SOLAR26001 STILL POND NECK ROAD STILL POND KENT COUNTY, MD 21667 ELECTION DISTRICT 3SHEET TITLEEXISTING CONDITIONS PLAN
0 50 100 200 SCALE: 1" = 100' ISSUE BLOCK

C:\Temp AutoCAD\AcPublish_14200\202200400-Site-C3D21.dwg, Aug 21, 2022 -

BS	BIBB SILT LOAM	B/D
BUA	BUTLERTOWN-MATTAPEX SILT LOAMS, 0 TO 2 PERCENT SLOPES	С
BUB2	BUTLERTOWN-MATTAPEX SILT LOAMS, 2 TO 5 PERCENT SLOPES, MODERATELY ERODED	С
BUC2	BUTLERTOWN-MATTAPEX SILT LOAMS, 5 TO 10 PERCENT SLOPES, MODERATELY ERODED	С
CEC2	COLTS NECK LOAM, 5 TO 10 PERCENT SLOPES, MODERATELY ERODED	В
CNE	COLTS NECK AND SASSAFRAS SOILS, 15 TO 40 PERCENT SLOPES	В
IK	IUKA SILT LOAM, RARELY FLOODED	С
MNC2	MATAPEAKE SILT LOAM, 5 TO 10 PERCENT SLOPES, MODERATELY ERODED	В
MTCA	MATTAPEX SILT LOAM, 0 TO 2 PERCENT SLOPES, MID-ATLANTIC COASTAL PLAIN	С
SGC2	SASSAFRAS GRAVELLY LOAM, 5 TO 10 PERCENT SLOPES, MODERATELY ERODED	В
SGC3	SASSAFRAS GRAVELLY LOAM, 5 TO 10 PERCENT SLOPES, SEVERELY ERODED	В

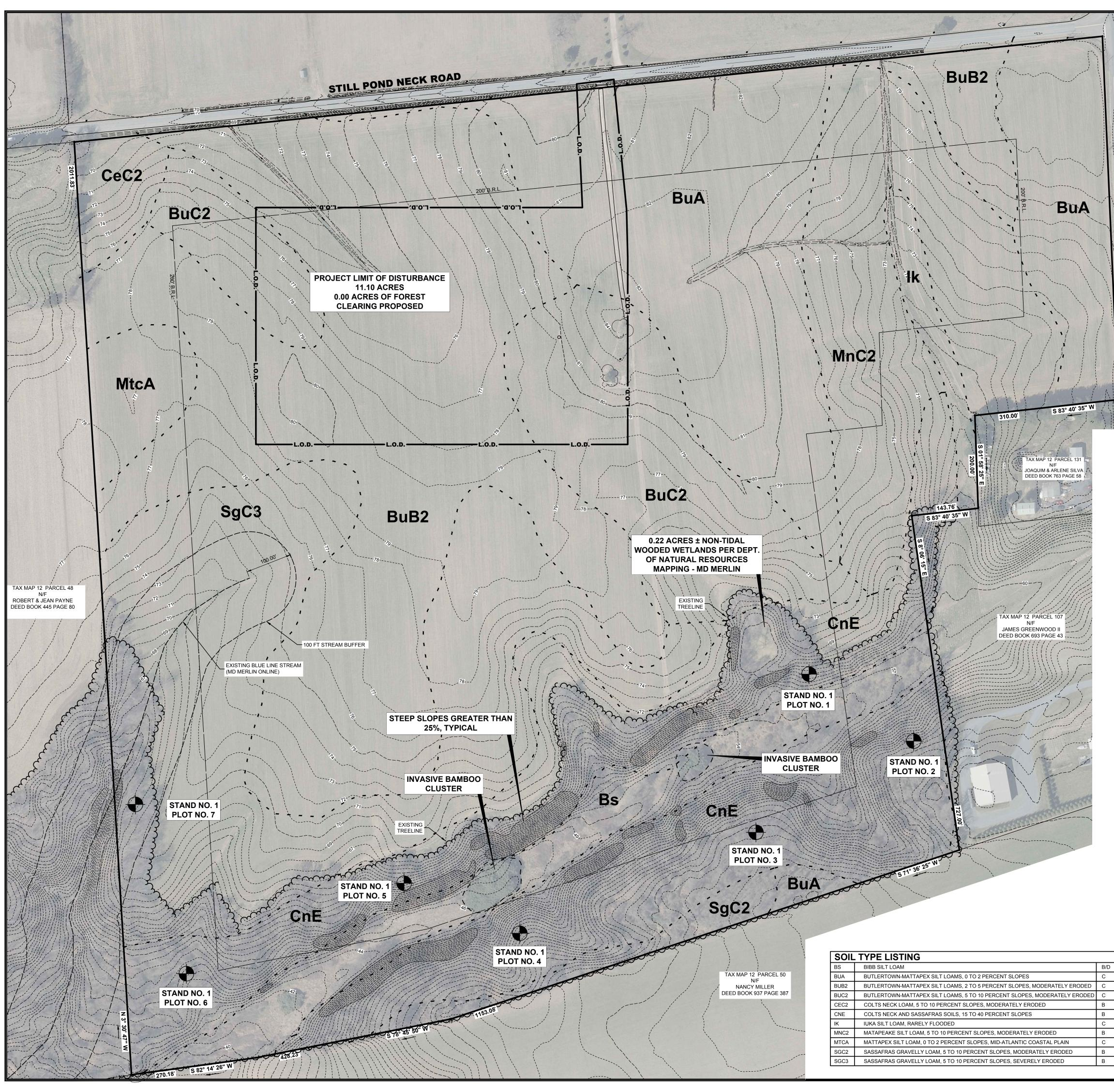
AD 83 (2011 NAVD 88



	BIBB SILT LOAM	B/D
IA	BUTLERTOWN-MATTAPEX SILT LOAMS, 0 TO 2 PERCENT SLOPES	С
IB2	BUTLERTOWN-MATTAPEX SILT LOAMS, 2 TO 5 PERCENT SLOPES, MODERATELY ERODED	С
IC2	BUTLERTOWN-MATTAPEX SILT LOAMS, 5 TO 10 PERCENT SLOPES, MODERATELY ERODED	С
C2	COLTS NECK LOAM, 5 TO 10 PERCENT SLOPES, MODERATELY ERODED	В
IE	COLTS NECK AND SASSAFRAS SOILS, 15 TO 40 PERCENT SLOPES	В
	IUKA SILT LOAM, RARELY FLOODED	С
IC2	MATAPEAKE SILT LOAM, 5 TO 10 PERCENT SLOPES, MODERATELY ERODED	В
CA	MATTAPEX SILT LOAM, 0 TO 2 PERCENT SLOPES, MID-ATLANTIC COASTAL PLAIN	С
GC2	SASSAFRAS GRAVELLY LOAM, 5 TO 10 PERCENT SLOPES, MODERATELY ERODED	В
GC3	SASSAFRAS GRAVELLY LOAM, 5 TO 10 PERCENT SLOPES, SEVERELY ERODED	В

BECKER BORGAN MORGAN G R O U P ARCHITECTURE ENGINEERING Delaware 309 South Governors Avenue Dover, DE 19904 302.734.7950 The Tower at STAR Campus 100 Discovery Boulevard, Suite 102 Newark, DE 19713 302.369.3700 Maryland 312 West Main Street, Suite 300 Salisbury, MD 21801 410.546.9100 North Carolina 3333 Jaeckle Drive, Suite 120 Wilmington, NC 28403 910.341.7600
www.beckermorgan.com
PROJECT TITLE
PROJECT TITLE MDL-118 STILL POND NECK STILL 26001 STILL POND NECK ROAD STILL POND KENT COUNTY, MD 21667 ELECTION DISTRICT 3
MDL-118 STILL POND NECK ROAD - SOLAR 26001 STILL POND NECK ROAD STILL POND KENT COUNTY, MD 21667 ELECTION DISTRICT 3
MDL-118 STILL POND NECK ROAD - SOLAR 26001 STILL POND NECK ROAD STILL POND KENT COUNTY, MD 21667 ELECTION DISTRICT 3
MDL-118 STILL POND NECK ROAD - SOLAR 26001 STILL POND NECK ROAD STILL POND KENT COUNTY, MD 21667 ELECTION DISTRICT 3
MDL-118 STILL POND NECK ROAD - SOLAR 26001 STILL POND NECK ROAD STILL POND KENT COUNTY, MD 21667 ELECTION DISTRICT 3
MDL-118 STILL POND NECK ROAD 26001 STILL POND NECK ROAD STILL POND KENT COUNTY, MD 21667 ELECTION DISTRICT 3
MDL-118 STILL POND NECK ROAD - SOLAR 26001 STILL POND NECK ROAD STILL POND KENT COUNTY, MD 21667 ELECTION DISTRICT 3
MDL-118 STILL POND NECK ROAD - SOLAR 26001 STILL POND NECK ROAD STILL POND KENT COUNTY, MD 21667 ELECTION DISTRICT 3
MDL-118 STILL POND NECK ROAD - SOLAR 26001 STILL POND NECK ROAD STILL POND KENT COUNTY, MD 21667 ELECTION DISTRICT 3
MDL-118 STILL POND NECK ROAD - SOLAR 26001 STILL POND NECK ROAD STILL POND KENT COUNTY, MD 21667 ELECTION DISTRICT 3
MDL-118 STILL POND NECK ROAD - SOLAR 26001 STILL POND NECK ROAD STILL POND KENT COUNTY, MD 21667 ELECTION DISTRICT 3

C-201 COPYRIGHT 2022





	記 Royal Swan Rd
	*
Still Proc	d Mark Bri
Coleman	· 1
SITE	
1 5 5 5	
ましたへんへ	\sim
2/11/11/11/11	Still Pond'Ro Still Pond'Ro SCALE : 1" = 2000'
	Pond
	RO
	Still Pond a
	Y D

Forest Conservation Worksheet 2.2

Net Tract	Area							
Α.	Total Tract	t Area					A =	11.10
В.	Deductions	S					B =	0.00
C.	Net Tract /	Area					C =	11.10
Land Use	Category							
				under the ap		land use		
				only one entry				
	ARA	MDR	IDA	HDR	MPD	CIA		
	1	0	0	0	0	0		
D.	Afforestati	ion Threshold	I (Net T	ract Area x	20%)	D =	2.22
E.	Conservati	ion Threshold	J (Net T	ract Area x	50%)	E =	5.55
Existing F	Forest Cov	er						
F.		orest Cover v	within the	Net Tract Ar	rea		F =	0.00
G.	Area of Fc	orest Above C	conservati	ion Threshold	b		G =	0.00
Break Eve	en Point							
H.	Break Eve						H =	0.00
I.	Forest Cle	earing Permitt	ted Withc	out Mitigation	1		1=	0.00
Proposed	Forest Cle							
J.	Total Area	a of Forest to	be Cleare	ed			J =	0.00
K.		a of Forest to	be Retair	ned			K =	0.00
Planting I	Requireme	ents						
L.	Reforestation for Clearing Above the Conservation Threshold						L =	0.00
М.	Reforestation for Clearing Below the Conservation Threshold						M =	0.00
N.	Credit for Retention above the Conservation Threshold						N =	0.00
Ρ.	Total Refo	prestation Rec	quired				P =	0.00
Q.	Total Affor	restation Req	uired				Q =	2.22
R.	Total Plan	ting Requiren	nent				R=	2.22

FOREST AREA TO BE ADDRESSED VIA ON-SITE EASEMENT

FOREST CONSERVATION SITE NOTES

1. TOTAL PARCEL AREA:
 2. EXISTING FORESTED AREA
 3. AREA IN 100-YEAR FLOODPLAIN
 4. AREA OF NON TIDAL WETLANDS
 5. STEEP SLOPES (GREATER THAN 25%)

6. WATERSHED:


85.00 ACRES ± 19.40 ACRES ± 00.00 ACRES ± 00.22 ACRES ± (ALL WOODED) 01.36 ACRES ± STILLPOND - FAIRLEE

QUALIFIED PROFESSIONAL CERTIFICATION 02/21/2022 DATE KEVIN W. PARSONS, PROF. LAND SURVEYOR FOREST CONSERVATION QUALIFIED PROFESSIONAL BECKER MORGAN GROUP, INC. SITE INFORMATION 1. SITE NAME: MDL118 - STILL POND NECK ROAD SOLAR 2. SITE ADDRESS: 26001 STILL POND NECK ROAD (SOUTHWEST CORNER OF STILL POND NECK RD. AND STILL POND RD.) WORTON, MD 21667 3. SITE OWNER: RAYMOND & JOYCE STOLTZFUS 267 RIVERVIEW ROAD PEACH BOTTOM, PA 17563-9717 4. DEVELOPER: 25809 STILL POND NECK, LLC C/O CORY MCCANDLESS 6865 DEERPATH ROAD, SUITE 330 ELKRIDGE, MD 21075

410-779-9377 5. ENGINEER: BECKER MORGAN GROUP, INC. C/O TED HASTINGS 312 WEST MAIN STREET, SUITE 300 SALISBURY, MD 21801 410-546-9100 6. GEOGRAPHIC COORDINATES LATITUDE: 39°20'31.36"N LONGITUDE 76° 4'3.59"W TAX MAP: 8. PARCEL: 9. DEED BOOK/PAGE: 424/ 342 10.PARCEL AREA: 85 ACRES ± 11.LEASE AREA: 8.05 ACRES ± 12. AREA OF USE: 5.00 ACRES 13. LIMIT OF DISTURBANCE: 9.10 ACRES ± 14. JURISDICTION: KENT COUNTY 15.ZONE: AGRICULTURAL ZONING DISTRICT (AZD) 16. MINIMUM YARD AND SETBACK REQUIREMENTS FOR UTILITY SCALE SOLAR IS AS FOLLOWS: FRONT: 200 FEET REAR: 200 FEET SIDE: 200 FEET 17.FLOOD ZONE DETERMINATION: (BASED ON FLOOD INSURANCE RATE MAPS PROVIDED BY FEMA) FIRM MAP: 24029C0155D

FIRM ZONE: "X" AREAS DETERMINED TO BE OUTSIDE THE 0.2% ANNUAL CHANCE FLOODPLAIN

EFFECTIVE DATE: MARCH 16, 2015



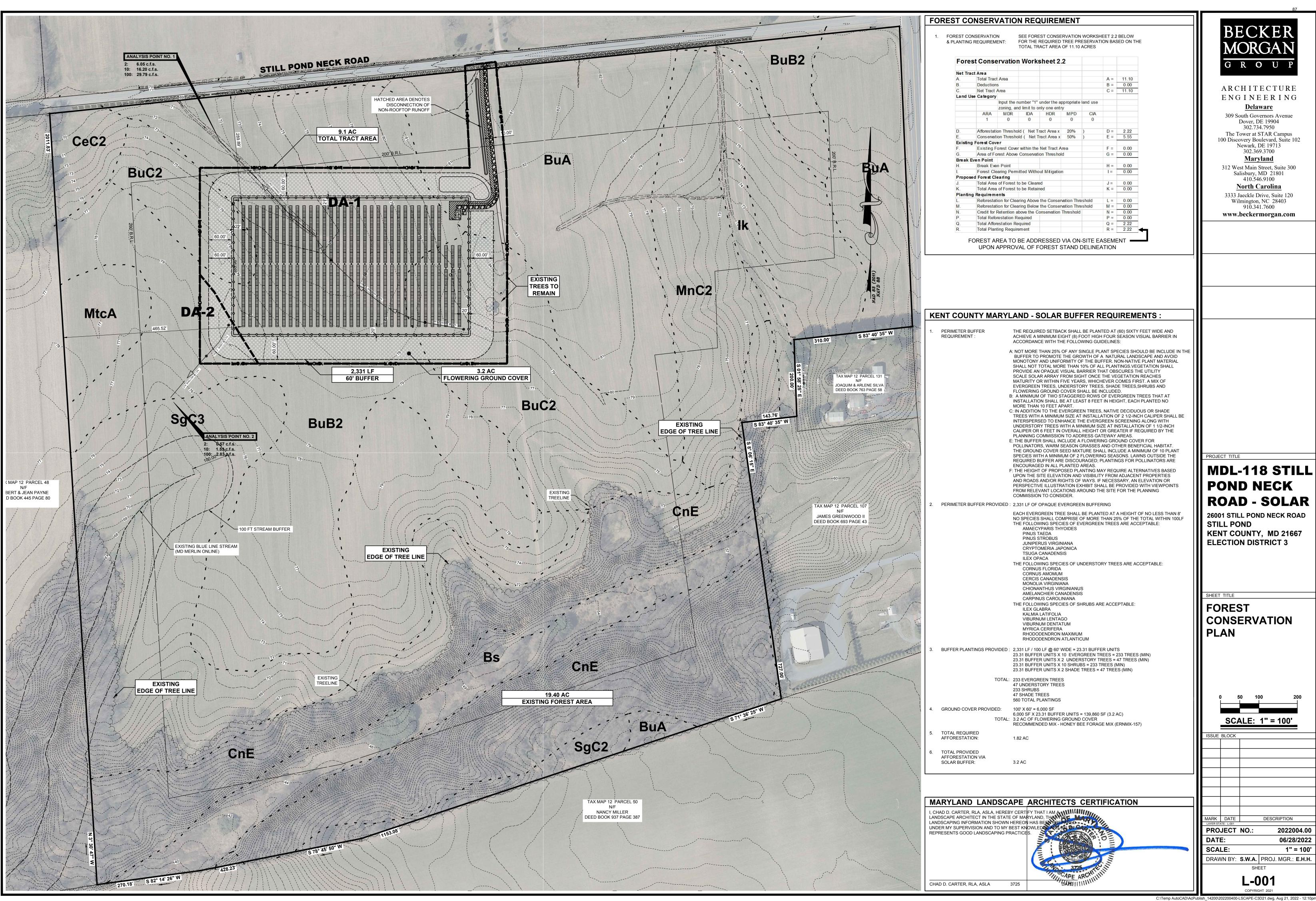
SIMPLIFIED FOREST STAND DELINEATION

() 5	50 1 (00 200
	SC/	ALE:	1'' = 100'
ISSUE	BLOCK		
MARK	DATE ATE: FSD-1		DESCRIPTION
	JECT	NO.:	2022004.00
DATE:			04/27/2022
SCALE:			1" = 100'
DRAV	VN BY:	E.H.H.	PROJ. MGR.: E.H.H.
		SH	EET
		FS	D-1

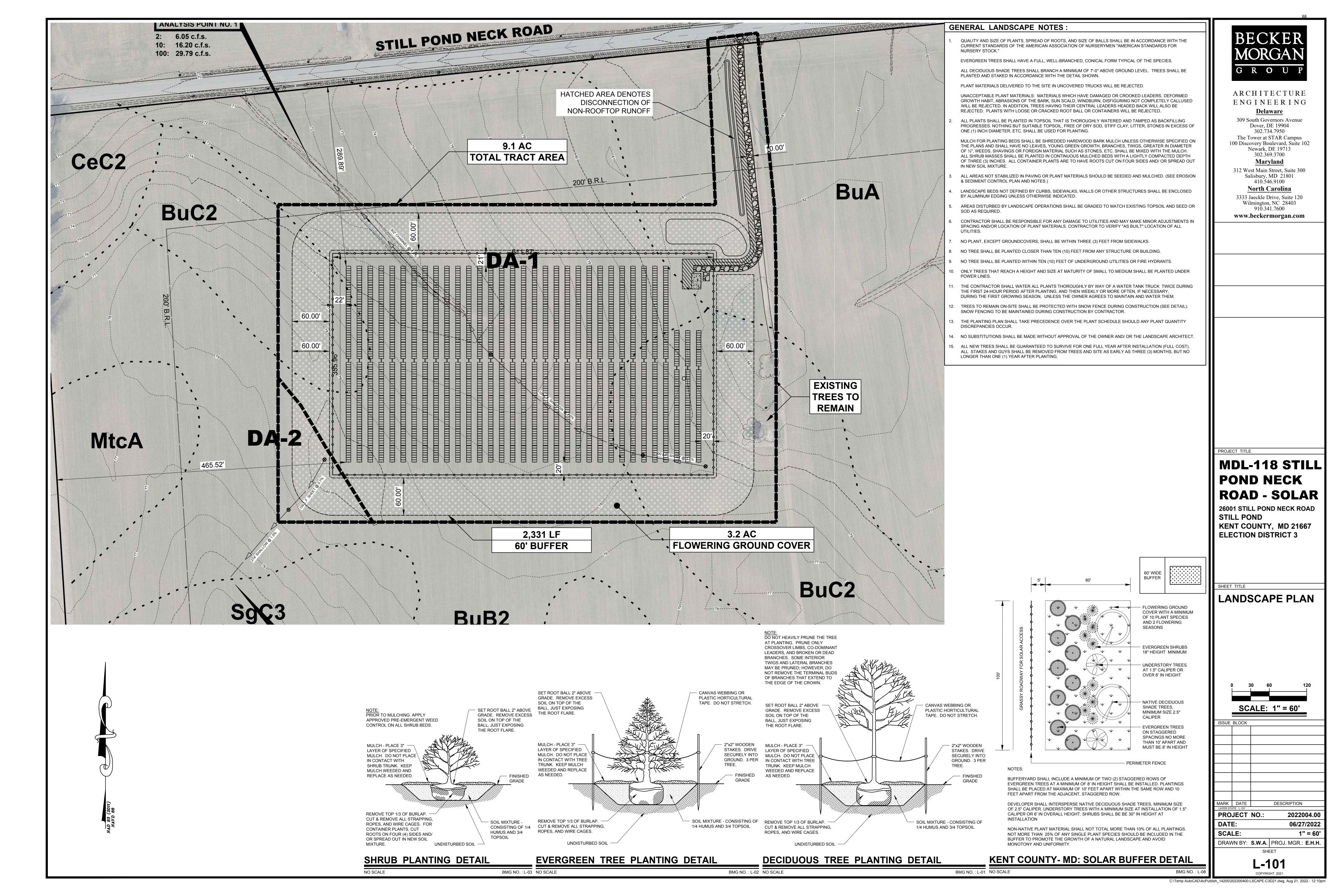
0\DWG\202200400-Site-C3D21.dwg, Aug 21, 2022 - 12:12pm

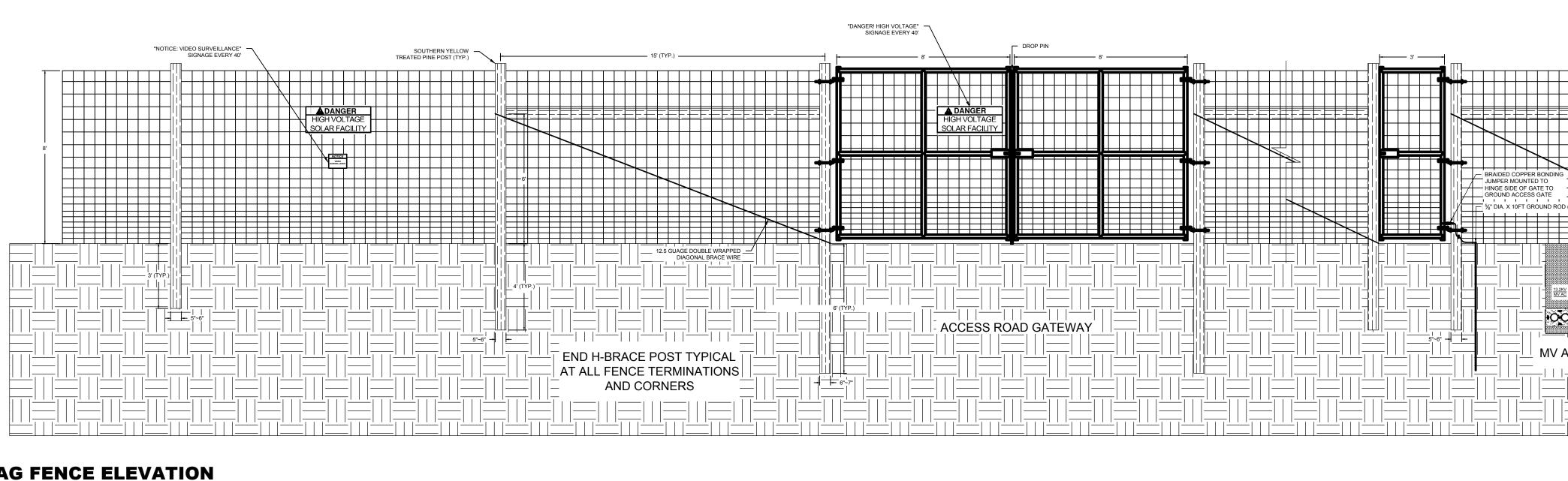
F:\AutoCAD\Projects\2022\2





CHAD D.	CARTER, RLA, ASLA	





AG FENCE ELEVATION

89	
BECKER MORGAN G R O U P ARCHITECTURE ENGINEERING Delaware 309 South Governors Avenue Dover, DE 19904 302.734.7950 The Tower at STAR Campus 100 Discovery Boulevard, Suite 102 Newark, DE 19713 302.369.3700 Maryland 312 West Main Street, Suite 300 Salisbury, MD 21801 410.546.9100 Morth Carolina 3333 Jaeckle Drive, Suite 120 Wilmington, NC 28403 910.341.7600 www.beckermorgan.com	
PROJECT TITLE MDL-118 STIL POND NECK ROAD - SOLA 26001 STILL POND NECK ROA STILL POND	R
KENT COUNTY, MD 21667 ELECTION DISTRICT 3	
KENT COUNTY, MD 21667 ELECTION DISTRICT 3	
	7 7 9 9 9 4.00 2022 N/A
	7 7 9 9 9 4.00 2022 N/A E.H.H.

Solar Photovoltaic Glare Assessment

26001 STILL POND NECK ROAD, STILL POND KENT COUNTY, MD 21667 MDL118 - 25809a Still Pond Neck, LLC

> SGC Power, LLC A. Weber August 2022



Guiding Renewable Energy Projects



CONTENTS

EXECUTIVE SUMMARY	3
Purpose of Report	3
Glare Overview	3
Components Under Consideration	3
Assessment & Findings	3
Mitigation Strategies	4
REFLECTIVITY & SOLAR GLARE	5
Overview of Reflectivity	5
Quantifying Glare	6
ASSESSMENT METHODOLOGY	
GlareGuage	
Methodology	7
Assumptions	
PROJECT LOCATION & SUN BEHAVIOR	9
Solar Array Footprint & Configuration	9
Sun Movement	
OBSERVATION POINTS	1
Nearby Structures and RoadsI	L
Mitigating Factors I	l
ASSESSMENT RESULTS - GLARE ANALYSIS	2
Results Overview	2
MITIGATION	3
CONCLUSIONS	4

Confidential: The contents of this document may not be disclosed to others without permission.

Unless states otherwise, all maps are reproduced with permission from Google Maps, 2022 Google Inc. Google and the Google logo are registered trademarks of Google Inc.

SGC Power, LLC. 6865 Deerpath Road #330, Elkridge, Maryland, USA. Email: <u>contact@sgc-power.com</u> Website: <u>www.sgc-power.com</u>



Purpose of Report

SGC-Power and 25809a Still Pond Neck, LLC are developing a community solar photovoltaic (PV) installation located at 26001 Still Pond Neck Rd, in Still Pond, Maryland. This report examines the potential for solar glare due to PV panel reflections on nearby homes, businesses, and roads. The results are based on a detailed geometric analysis of the PV array configuration, observation point locations, and sun positions throughout a year.

Glare Overview

While solar PV panels are designed to absorb as much light as possible, various factors can result in some amount of light being reflected. The quantity of light reflected by a panel depends on the amount of incoming sunlight, the position of the sun relative to the panel, and various panel materials and environmental properties. The relative position of the sun to the panels to the observer tends to be the strongest determining factor. The farther a panel is tilted away from the sun, the greater its potential to reflect light.

This analysis considers two types of glare. Higher magnitude glare, hereafter termed "yellow glare", has the potential to cause a temporary after-image in the vision of observers. Lesser magnitude glare, hereafter termed "green glare", may still be visible as a reflection but is unlikely to cause a temporary after-image or cause any impairment. The glare analysis predicts if there is potential for glare at various times of the day throughout the year, the magnitude of that glare, and where on the array it would be reflecting from.

Components Under Consideration

- One photovoltaic ("PV") array with single axis tracking modules oriented 180° (due south) and tilt varying from 60° east to flat to 60° west as they track the sun across the sky morning to evening.
- 10 neighboring homes, each comprising a single discrete Observation Point (OP).
- Two roadways each comprising a "Route" in the analysis:
 - Still Pond Road (MD-292)
 - Still Pond Neck Road

Assessment & Findings

The glare analysis was performed using ForgeSolar's online application GlareGauge. GlareGauge meets all glare analysis standards required by the U.S. Federal Aviation Administration. GlareGauge solely considers characteristics of the PV array, movement and behavior of the sun, and relative positions of observers. It does not account for vegetation, terrain, or other structures positioned between the PV array and the observer that might obstruct the observer's view of the glare.

The findings were as follows:

- Absent vegetation and terrain, neighbors north of the array may experience glare mid-November through late-January.
 - One residence north of the array has potential for yellow glare from 10:25am to 12:25pm (11:25am to 1:25pm daylight savings time) during the winter months.
 - Nine of the ten neighboring residences have no potential for glare due to their relative position to the array and/or distance from the array.
 - No glare will be visible from Still Pond Rd (MD-292) or Still Pond Neck Rd, thus no glare hazards for traffic.
 - These results are expected for the proposed single-axis tracking array. Since tracking arrays track the sun across the sky, the angle between the panels and the sun rarely becomes wide enough to reflect glare.



Mitigation Strategies

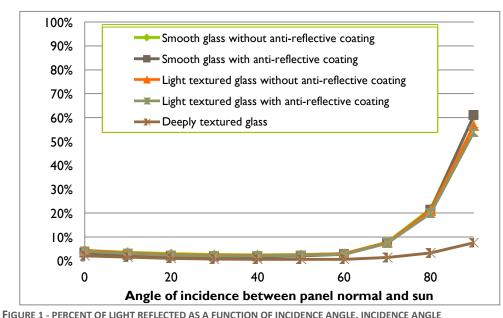
- Glare is substantially mitigated by existing tree cover for the sole residence/business north of the array with potential for glare.
- A landscape screening buffer will be planted around the perimeter of the array at a 60 ft width per county regulations. Due to minimal ground slopes at this site, the buffer will effectively mitigate visibility of the array, and thereby any glare, for the residence/business north of the array.
- Solar panels used on this project will utilize anti-reflective coatings to further reduce the possibility of light reflection.



REFLECTIVITY & SOLAR GLARE

Overview of Reflectivity

The amount of light reflected by a solar panel depends on the amount of incoming sunlight, the position of the sun relative to the panel, and various panel material and environmental properties - with the relative positioning of the panels tending to have the greatest impact. A panel that absorbs >90% of incoming sunlight may reflect light when the incidence angle between the panel normal and the sun is greater than 60°, such as during sunset and sunrise for panels with a fixed low tilt¹. In other words, the farther a panel is tilted away from the sun, the greater the proportion of reflected light. It is important to note that this same phenomenon occurs for many common reflective surfaces, such as car win dishields and residents' windows. Anti-reflective coatings (ARC) and surface texturing can reduce the ocular impact of glare and will be used on this project.



.....

FIGURE 1 - PERCENT OF LIGHT REFLECTED AS A FUNCTION OF INCIDENCE ANGLE. INCIDENCE ANGLE LIES BETWEEN VECTOR TOWARD SUN AND PANEL NORMAL. PANELS WITH VERY LOW REFLECTIVITY CAN STILL CAUSE GLARE WHEN THE INCIDENCE ANGLE IS LARGE, SUCH AS IN THE MORNING AND EVENING.² SOURCE: HTTPS://SHARE.SANDIA.GOV/PHLUX/SGHAT/REFLECTIVITY-DATA/

² https://share.sandia.gov/phlux/sghat/reflectivity-data/

¹Ho, C. K., Ghanbari, C. M., and Diver, R. B., 2009, Hazard Analyses of Glint and Glare from Concentrating Solar Power Plants, SAND2009- 4131C, in proceedings of SolarPACES 2009, Berlin, Germany, Sept. 15-18.



Quantifying Glare

Glint is defined as a momentary flash of bright light often caused by sunlight reflecting off a moving source such as a passing car. On the other hand, glare is defined as a continuous source of bright light and is generally associated with stationary objects, which, due to the slow relative movement of the sun, will reflect light for a longer duration. Accordingly, this Assessment will use the term "glare" when discussing solar reflections. The magnitude of reflected irradiance (i.e. the amount of light reflected) determines the level of ocular (i.e. visual) impact.

Glint and glare are separated into three categories, based on their ocular impact:

- "Green" glare has low potential for after-image; when viewed for the average amount of time it takes the human eye to blink, the observer will not experience flash blindness³.
- "Yellow" glare has the potential to cause temporary after-image (flash blindness), which can impair or distract observers.
- "Red" glare has the potential to cause retinal burn and permanent eye damage. This requires a focusing
 of light and is not seen with solar panels, due to their lack of curvature.

The classifications correspond with the following figure:

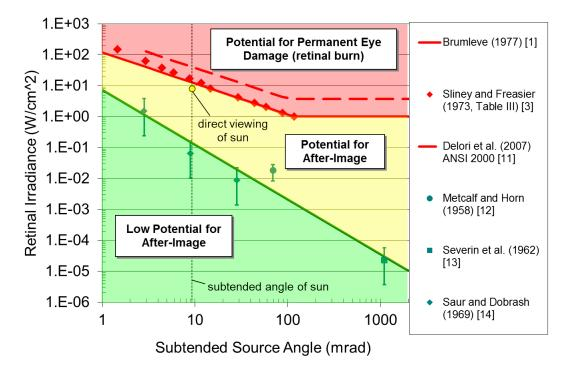


FIGURE 2 - GLARE HAZARD PLOT DEPICTING OCULAR IMPACT REGIONS⁴

³The Federal Aviation Administration defines flash blindness as "Generally, a temporary visual interference effect that persists after the source of illumination has ceased." (FAA Order 7400.2f)

⁴ Ho, C. K., Ghanbari, C. M., and Diver, R. B., 2011, Methodology to Assess Potential Glint and Glare Hazards from Concentrating Solar Power Plants: Analytical Models and Experimental Validation, *ASME J. Sol. Energy Eng.*, 133.



Note that these classifications serve only as a guide for quantifying glare. The ocular impact of solar glare can be influenced by environmental, physical, and human factors such as eye size, humidity, etc. Consequently, green glare which causes no after-image in one observer, may adversely affect another observer with a temporary after-image under the right circumstances. Distance also plays a role in ocular impact. As shown in Figure 2 above, glare severity is dependent on the retinal irradiance and the subtended angle of the glare source (i.e. glare spot size). Retinal irradiance does not change with distance, but the subtended source angle decreases as distance increases. Accordingly, the further an observer is from the array, the lower the severity of glare experienced. For closer observers, the maximum value of the subtended source angle is limited by the overall size of the array.

ASSESSMENT METHODOLOGY

GlareGuage

This glare analysis was performed using ForgeSolar's online application GlareGauge, found at www.forgesolar.com and owned and operated by Sims Industries. GlareGauge relies on the Solar Glare Hazard Analysis Tool (SGHAT) technology built by Sandia National Laboratories (The app developer is a co-inventor of SGHAT). GlareGauge assesses potential glare for each minute of the year and provides quantified data on when and where glare occurs, as well as its ocular impact. GlareGauge meets all glare analysis standards required by the U.S. Federal Aviation Administration.

GlareGuage solely considers characteristics of the PV array, movement and behavior of the sun, and the relative positions of observers. It does not account for terrain, vegetation or other structures positioned between the PV array and the observer that might obstruct the observer's view of the glare.

Methodology

- 1. Define the PV array location, configuration(s) and geometric model.
- 2. Define key observation points based on site and/or client input. For this analysis, the observation points chosen include residences and businesses on all neighboring properties, as well as nearby public roads.
- 3. Perform quantitative geometric analysis to determine the timing and amount of glare for observation points.
 - a. Model the sun as a conical beam of light which is reflected across the solar panels. The model accounts for the size of the sun, since glare can occur if even a small portion of sunlight hits the panels.
 - b. Use site specific annual sun path data (discussed and defined in the Sun Movement section of this report) to calculate the position of this conical beam of light for each minute of the year.
 - c. Perform calculations to determine the amount of sunlight reflected by the PV array for each minute of the year.
 - d. Perform analysis to determine whether an observer at can "see" the reflected sunlight on the panels at the designated observation points.
 - e. Quantify which minutes of the year yield potential for glare at each observation point, as well as the amount/severity of this glare.
- 4. Review physical obstructions and other mitigating factors for affected observation points.
 - a. Locate the corners and center points of each array in the field.
 - b. For each located point, take pictures at eye level of each observation point or route.



- c. Evaluate whether existing obstructions or terrain partially or fully screen each observation point.
- d. Evaluate whether landscaping would fully screen each observation point.
- 5. If necessary, perform sensitivity analysis on PV site to explore alternate configurations (azimuth orientation or tilt) to reduce glare.

Assumptions

The GlareGauge tool makes several assumptions worth noting (from the SGHAT technology User's Manual on the Sandia National Laboratories website):

- "[GlareGauge] does not rigorously represent the detailed geometry of a system; detailed features such as gaps between modules, variable height of the PV array, and support structures may impact actual glare results. However, we have validated our models against several systems, including a PV array causing glare to the airtraffic control tower at Manchester-Boston Regional Airport and several sites in Albuquerque, and the tool accurately predicted the occurrence and ocular impact of glare at different times and days of the year."
- 2. "The ocular hazard predicted by the tool depends on many environmental, optical, and human factors including observer eye characteristics, angle of view, and typical blink response time, which are uncertain and vary. We provide input fields and typical ranges of values for these factors so that the user can vary these parameters to see if they have an impact on the results. The speed of SGHAT allows expedited sensitivity and parametric analyses."
- 3. Geo-coordinates rely on the WGS84 datum to represent the Earth.
- 4. Times associated with glare are denoted in Standard time. For Daylight Savings, add one hour.
- 5. Several calculations utilize the PV array centroid, rather than the actual glare spot location, due to algorithm limitations. This may affect results for large PV footprints.
- 6. Hazard zone boundaries shown in the Glare Hazard plot are an approximation and visual aid. Actual ocular impact outcomes encompass a continuous, not discrete, spectrum.

Further details on the methodology used in this assessment can be provided upon request.



PROJECT LOCATION & SUN BEHAVIOR

Solar Array Footprint & Configuration

One PV solar array is modeled in this assessment. It is located at 26001 Still Pond Neck Rd in Still Pond, Maryland. The site ranges in elevation between 74 ft and 83 ft. above mean sea level (amsl). The array is designated as "PV Array 1" in the model. It utilizes a single-axis tracking system with rows oriented in a north-south axis. The panels' tilt varies from 60° east - to flat - to 60° west as the array tracks the sun across the sky morning to evening. When the sun is past the maximum tilt angle, the array employs a tracking optimization strategy called backtracking. Backtracking allows the array to rotate backwards from maximum tilt in situations where the sun is low in the sky and the combination of terrain, row spacing, and maximum tilt may be causing the rows of panels to shade each other. In these situations, backtracking rotates the panels back towards flat until inter-row shading is minimized, thus optimizing energy produced early morning and late evening. The panels then "rest" at 60° east overnight. The PV panels are a minimum of 5 feet-3 inches above ground, which represents the panel centroid.

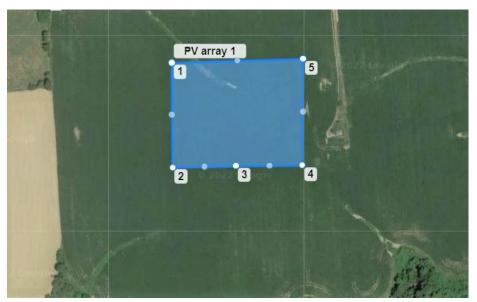


FIGURE 3 - PV ARRAY INSTALLATION FOOTPRINT

TABLE 1 - ARRAY 1 VERTEX LOCATIONS

Vertex	Latitude	Longitude	Ground elevation	Height above ground	Total elevation
	deg	deg	ft	ft	ft
1	39.342499	-76.068449	74.58	5.25	79.83
2	39.341358	-76.068438	80.21	5.25	85.46
3	39.341375	-76.067540	78.09	5.25	83.34
4	39.341383	-76.066609	78.94	5.25	84.19
5	39.342540	-76.066598	81.45	5.25	86.70

The vertex locations and elevations were derived from data provided on Forge Solar's website.



Sun Movement

Analyzing glare on a minute-by-minute basis is an important step in ensuring the entirety of the sun's path is considered when predicting glare. Because the position of the sun changes daily as well as seasonally, glare not evident in the summer months could manifest in the winter, and vice versa. Figure 4 illustrates the range of movement of the sun throughout the year for the array location. The azimuth represents the horizontal angle between the sun and true north. For example, a sun position of due south has an azimuth of 180°. In the northern hemisphere, the sun rises and sets farther southward during the summer. In the southern hemisphere, the reverse occurs.

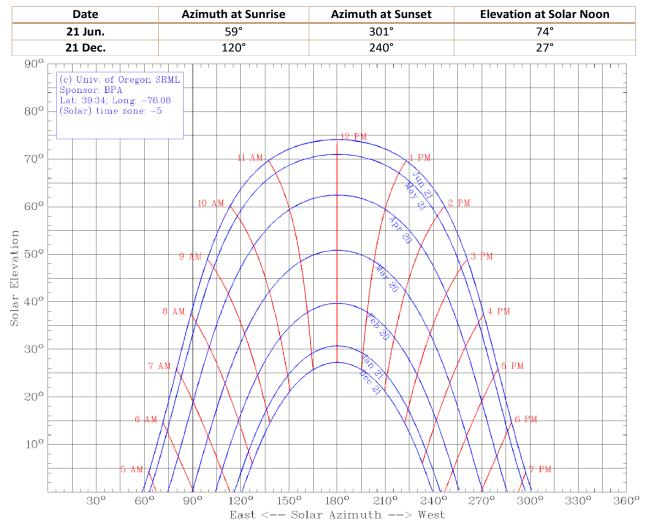


TABLE 2 – RANGE OF SUN POSITION, BASED ON SOLSTICES

FIGURE 4 - RANGE OF AZIMUTH ANGLES FOR WINTER AND SUMMER SOLSTICES (SUNRISE TO SUNSET)



OBSERVATION POINTS

Nearby Structures and Roads

Various locations around the PV arrays were included in the analysis to determine if glare might be visible to observers at those locations. In total, 10 discrete observation points, represented by red "pins" in Figure 5 below, were chosen to model nearby homes and businesses. Garages and barns were not included in the analysis. Additionally, two routes, represented by cyan lines in Figure 5 below, were modeled to represent Still Pond Rd (MD-292) and Still Pond Neck Rd. Since reflected glare travels outward from the array in a linear fashion, observers farther away from the array, but aligned with a closer observer, will experience similar levels of glare as the closer observer (although visibility may decrease with distance). As such, observation points can represent and account for points farther away from the array, negating the need to include more distant structures within the same spoke-line.

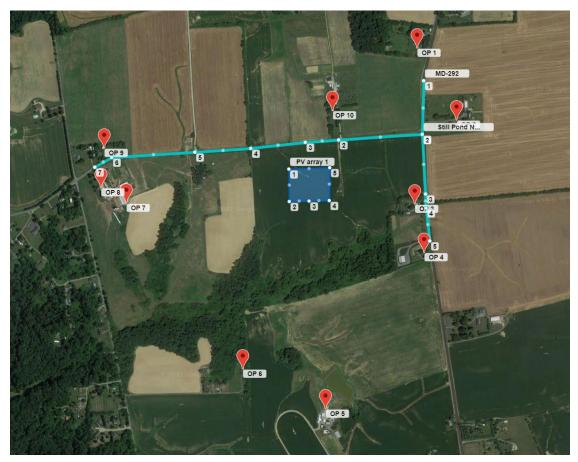


FIGURE 5 - OBSERVATION POINTS MODELING NEARBY STRUCTURES

Mitigating Factors

Glare is mitigated by the relative position of the observer to the array. Glare which is beyond 25° line-of-sight has a reduced impact and glare beyond 50° line-of-sight is completely negated. The analysis will indicate observation points for which their relative position to the array negates their view of any reflected light. Glare is also mitigated when view of the glare is blocked by an obstruction located in between an observation point and the array. Obstructions come in three primary forms: existing trees and vegetation, existing structures such as buildings or signs, and terrain. Observers at lower elevations relative to the PV array may have their view of the array obstructed by the rising ground elevation and/or the array's support structure.



ASSESSMENT RESULTS – GLARE ANALYSIS

This section provides a review of the results for each observation point analyzed and then examines glare mitigating factors to determine whether the solar panels are visible from each observation point at the dates and times glare is expected. For full analysis data and results, please see Attachment 1.

1. "MDL118-StillPondNeckRd-Glare Report-Shade-Slope Backtracking_2022818pdf"

Specifically, Attachment 1 provides additional charts that elaborate on:

- The daily durations of predicted glare
- The glare severity prediction (based on retinal irradiance and subtended source angle)

Results Overview

A table summarizing the results from the glare analysis is below. It shows the total number of minutes per year of potential glare for each observation point. It is important to remember that these results do not consider whether view of this glare will be visible or is obstructed by existing trees, buildings and/or terrain.

 TABLE 3 – PREDICTED ANNUAL GLARE RESULTS FROM ARRAY 1

PV array 1 potential temporary after-image		
Component	Green glare (min)	Yellow glare (min)
OP: OP 1	0	0
OP: OP 2	0	0
OP: OP 3	0	0
OP: OP 4	0	0
OP: OP 5	0	0
OP: OP 6	0	0
OP: OP 7	0	0
OP: OP 8	0	0
OP: OP 9	0	0
OP: OP 10	2354	5120
Route: MD-292	0	0
Route: Still Pond Neck Rd	0	0

Table 3 shows that only one of the ten observation points has potential for glare within the range that can cause temporary visual impairment in the form of an after-image (yellow glare). This corresponds to a residence north of the array, at 26004 Still Pond Neck Road (OP10), which also hosts a business, Simmon's Christmas Trees. Residences and businesses east, west, and south of the array yielded no potential for glare. The MD-292 and Still Pond Neck Rd routes also yielded no potential for glare. The analysis shows that the relative angles between these observation points or routes and the array are such that glare won't be visible.



Detailed Results & Mitigating Factors Analysis

This section takes a deeper look at the one observation point for which glare was predicted. It details the times of day and portions of the year for which glare may be an issue for this observation point. It also examines whether mitigating features such as trees, buildings, and terrain will obstruct the view of potential glare for an observer at that point.

Observation Point 10: House & business located at 26004 Still Pond Neck Rd (directly north of array)

Potential for Glare: Yes

Time of Year: Mid-November to Late-January Times of Day: Ranging between 9:50am-12:25pm (10:50am-1:25pm daylight savings time) View of Glare Obstructed: Yes, almost fully by trees.

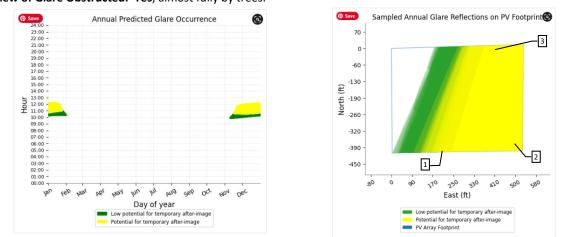


FIGURE 6 - GLARE OCCURRENCES (LEFT) AND GLARE REFLECTIONS ON PV FOOTPRINT (RIGHT) FOR OP10

As can be seen in the Glare Reflections on PV Footprint diagram, glare is only emanating from the eastern portion of the array and the Glare Occurrence diagram shows that this is only during late-Fall to mid-Winter. Below are views of OP10 from the three points denoted on the footprint diagram.



FIGURE 7 – VISIBILITY OF OP10 FROM POINT 1 ON ARRAY



FIGURE 8 – VISIBILITY OF OP10 FROM POINT 2 ON ARRAY





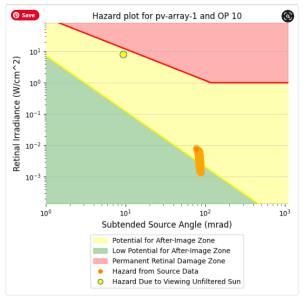
FIGURE 9 - VISIBILITY OF OP10 FROM POINT 3 ON ARRAY

Figures 8 and 9 show that existing trees fully obstruct the view of the house and barns at OP10 from Points 2 and 3 on the eastern portion of the array where glare is predicted to emanate from. Figure 7 illustrates that the barns on the property become visible as you move west across the array, but the house remains obscured by the existing trees. Irregardless, the proposed landscape plan proposes a landscaping buffer aligned with the county's requirements for a "four season visual barrier" around the array perimeter. Please see Attachments 2 and 3 which illustrate the proposed landscaping will additionally mitigate any view of glare for this house and business.

- 2. "202200400-LSCAPE-L-101-05-27-2022.pdf" Proposed landscape plan
- 3. "202200400_LOS-EXHIBIT_2022-06-28.pdf" Line of Sight Exhibit

Glare Magnitude

The glare analysis found no instances of glare within the "red" (permanent retinal damage) range. Only "yellow" glare, causing a temporary after-image, and green glare, with low potential for after image, were found to be produced by the PV array for the observation points examined. Figure 10 below examines the magnitude of glare at OP10, the residence and Christmas tree farm business north of the array. As can be seen, the amount of sunlight reflected from PV Array 1 is just above the boundary between green and yellow, indicating that any after-image produced will likely be short in duration.





CONCLUSIONS

Potential for Glare

The analysis revealed that of the ten neighboring residences and businesses analyzed, only the one residence/business to the north of the array had potential for glare. For observers at structures northwest, west, south, east and northeast of the array, the analysis shows that their relative angle to the array was such that they wouldn't experience glare. This includes the full stretch of Still Pond Rd (MD-292) east of the property. Although Still Pond Neck Rd runs north of the property, a driver's eyes would be looking east or west while driving and the relative angles between their eyes, the array, and the sun is such that glare wouldn't be visible.

For the residence with potential for glare, this glare fell within the yellow range, meaning there could be potential for a temporary impairment of vision in the form of an after-image. However, this magnitude of glare was very low within the yellow range, indicating that any after-image produced will likely be short in duration. Potential for glare at this observation point ranged from the hours of 9:50am to 12:25pm between the months of November and January. The total number of minutes for potential for yellow glare annually is 5,120 minutes or 85.3 hours. That is a mere 0.97% of total minutes in a year, and an average of 105 minutes per day for the months it is predicted. This indicates that the impact of glare will not be significant from this solar array installation.

These results are as expected for tracking arrays. Recall that a panel that absorbs >90% of incoming sunlight may reflect light when the incidence angle between the panel normal and the sun is greater than 60°, such as during sunset and sunrise for fixed tilt arrays¹. As shown in Figure 1, single axis tracking solar arrays adjust their tilt to remain perpendicular to the sun as it moves across the sky from morning to evening, going into a "rest" position of 60° tilt to the east at night. The result is that incidence angle between the panel normal and the sun is rarely greater than 60°, effectively eliminating glare during most of the year.

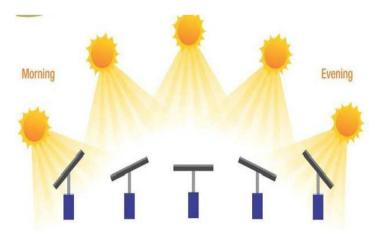


FIGURE 11 – ILLUSTRATION OF SINGLE AXIS TRACKING ROTATION ANGLES⁵

The only exception is during the winter months, when the sun is much lower in the sky. In the middle of the day, when the panels are pointing nearly straight up (on a relatively flat site like this one), but the sun's elevation is much lower, the angle becomes great enough to cause glare for observation points to the north, as seen in this analysis.

⁵SOFTX-INDIA – Solar Sun Tracker. - http://softx.in/solar_projects/solar_sun_tracker

¹Ho, C. K., Ghanbari, C. M., and Diver, R. B., 2009, Hazard Analyses of Glint and Glare from Concentrating Solar Power Plants, SAND2009- 4131C, in proceedings of SolarPACES 2009, Berlin, Germany, Sept. 15-18.



Mitigation of Glare

Examination of mitigating factors at the only observation point with potential for glare, OP10, showed that view of the array from the residence was completely obstructed by existing trees on that property. The eastern side of the array, where glare emanation was concentrated, was also completely obstructed from view from the barns on that property. However, the central portion of array, where glare is possible from, is only partially obstructed from view for the barns and other farm structures by the existing trees at OP10. Accordingly, our landscape plan proposes placing landscaping along the entire perimeter of the array in line with the county's requirements. The landscaping will "provide an opaque visual barrier that obscures the utility scale solar array from sight" and will increasingly mitigate any glare as it matures. Per the county's guidelines, this buffer will include "two staggered rows of evergreen trees" to maintain mitigation in the winter season when the glare is expected to be experienced. Attachment 3, the Line-of-Sight Exhibit, shows that this buffer will effectively mitigate all predicted glare from this solar array.

Solar Photovoltaic Visibility Assessment

26001 STILL POND NECK ROAD, STILL POND KENT COUNTY, MD 21667 MDL118 - 25809a Still Pond Neck, LLC

SGC Power, LLC C. Gonzalez, C. McCandless, B. Wilson June 2022



Guiding Renewable Energy Projects



CONTENTS

EXECUTIVE SUMMARY	
Purpose of Report	3
Visibility Overview	3
Components Under Consideration	3
Assessment & Findings	3
Mitigation Strategies	3
ASSESSMENT METHODOLOGY	
Methodology	4
PROJECT LOCATION	5
Solar Array Footprint & Configuration	
OBSERVATION POINTS	6
Nearby Structures and Roads	6
Mitigating Factors	7
ASSESSMENT RESULTS	B
Detailed Results	8
MITIGATION	1
Mitigation of Visibility	L
CONCLUSIONS	2

Confidential: The contents of this document may not be disclosed to others without permission.

Unless states otherwise, all maps are reproduced with permission from Google Maps, 2022 Google Inc. Google and the Google logo are registered trademarks of Google Inc.

SGC Power, LLC. 6865 Deerpath Road #330, Elkridge, Maryland, USA. E: <u>contact@sgc-power.com</u> W: <u>www.sgc-power.com</u>



EXECUTIVE SUMMARY

Purpose of Report

SGC-Power and 25809a Still Pond Neck, LLC are developing a community solar photovoltaic (PV) installation located south of Still Pond Neck Rd and west of Still Pond Rd in Still Pond, Maryland. This report explores the visibility of the PV panels from nearby buildings and roads. The results are based on detailed site analysis of the PV array configuration, observation point locations, and mitigating obstructions.

Visibility Overview

Kent County's zoning regulations require a large and diverse landscape buffer. The visibility analysis explores if existing or proposed terrain, landscaping, or structures screen visibility of the PV panels from observers at nearby buildings and roads.

Components Under Consideration

- One PV array with single-axis tracking modules oriented 180° (due south) and tilt varying from 60° east to flat to 60° west as they track the sun across the sky morning to evening.
- 10 neighboring buildings, each comprising a single discrete Observation Point (OP).
- Two routes along Still Pond Neck Rd & Still Pond Rd, both routes are shown with 11 discrete points.

Assessment & Findings

The findings were as follows:

- 7 of the 10 observation points on have no visibility of the PV array due to existing terrain, vegetation, and/or structures blocking the view.
- Both routes have visibility of the PV array

Mitigation Strategies

- No mitigation is required for the 7 observation points for which visibility is already mitigated by existing terrain, vegetation, and/or structures.
- Landscaping is proposed at 60ft width around the perimeter of the PV array.
- Due to the minimal ground slopes, the proposed landscaping will successfully mitigate visibility from all OP's and routes.



ASSESSMENT METHODOLOGY

Methodology

- 1. Define the PV array location, configuration(s), and geometric model.
- 2. Define key observation points-based on-site and/or client input. For this analysis, the observation points chosen include residences and businesses on all neighboring properties, as well as any nearby public roads.
- 3. Perform an on-site analysis of visibility for each observation point.
 - a. Locate the corners and center points of each array.
 - b. For each located point on the arrays, take pictures at eye level of each observation point or route.
 - c. Determine whether the designated observation points and routes are visible from each array point.
 - d. Identify physical obstructions and other mitigating factors for affected observation points.
- 4. Evaluate whether existing obstructions fully or partially screen each observation point.
- 5. Evaluate whether proposed landscaping will fully screen each observation point.

NOTE: Geo-coordinates rely on the NAD83 datum to represent the Earth.

Further details on the methodology used in this assessment can be provided upon request.



PROJECT LOCATION

Solar Array Footprint & Configuration

The PV solar array modeled in this assessment is located in Kent County at 26001 Still Pond Neck Road, Still Pond, MD 21667. The site ranges in elevation between 74 ft. and 83 ft. above mean sea level (AMSL). The array utilizes a single-axis tracking system with rows oriented in a north-south axis. The panels' tilt varies from 60° east - to flat - to 60° west as the array tracks the sun across the sky from morning to evening. The panels then "rest" at 5° east once the sun is past the 60° rotation limit. The PV panels are a minimum 6ft above ground at 0°. Figure 1 and Table 1 show the locations and elevations of the 5 corners of the array.




FIGURE 1 – PV ARRAY INSTALLATION FOOTPRINTS

TABLE 1 ABBAY 1 VERTEX LOCATIONS	
TABLE 1 – ARRAY 1 VERTEX LOCATIONS	

Vertex	Latitude (°)	Longitude (°)	Ground Elevation (ft)	Height above ground (ft)	Total Elevation (ft)
А	39.3425	-76.0684	74	6	80
В	39.3425	-76.0666	82	6	88
С	39.3422	-76.0664	83	6	89
D	39.3416	-76.0664	80	6	86
E	39.3416	-76.0684	80	6	86

The locations and elevations were derived using Google, AutoCAD, and GIS topography.



OBSERVATION POINTS

Nearby Structures and Roads

Various locations around the PV arrays were included in the analysis to determine if the solar array might be visible to observers at those locations. In total, 10 OP's and two routes with 11 points were chosen to model nearby structures encompassing neighboring homes, businesses, and locations of importance. Garages and barns were not included in the analysis. Figure 2 and Table 2 show the location and elevation of the OP's. OP1-10 are represented by red pins with correlating numbers. The blue rectangle represents the proposed PV array. The cyan lines represent the two routes. The numbered points along the routes are referenced in this report as R1P1, R1P2, and so on. R1P2 and R2P1 is the intersection of the two routes and therefore the same point. Table 3 shows the route points' locations and elevations. All model points range in elevation between 70 ft. and 84 ft. AMSL.

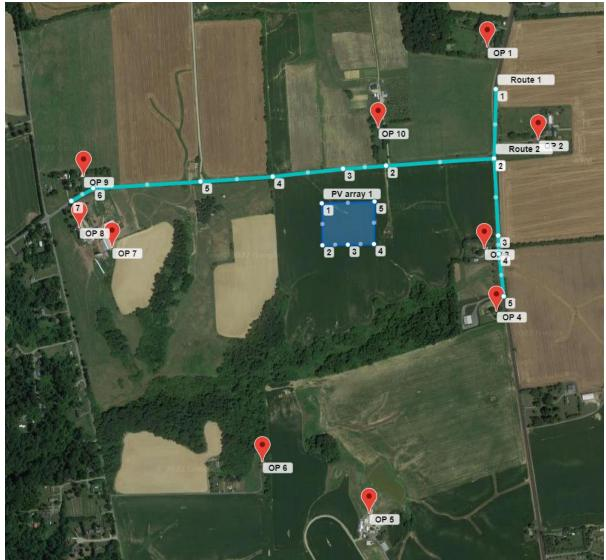


FIGURE 2 – OBSERVATION POINTS MODELING NEARBY STRUCTURES



TABLE 2 - OP VERTEX LOCATIONS						
Vertex	Latitude (°)	Longitude (°)	Ground Elevation (ft)	Height above ground (ft)	Total Elevation (ft)	
OP 1	39.34683	-76.0628	77	6	83	
OP 2	39.3442	-76.0608	84	6	90	
OP 3	39.34123	-76.0627	77	6	83	
OP 4	39.3395	-76.0623	81	6	87	
OP 5	39.33396	-76.0668	79	6	85	
OP 6	39.33542	-76.0706	73	6	79	
OP 7	39.34132	-76.0759	79	6	85	
OP 8	39.3419	-76.0771	84	6	90	
OP 9	39.34323	-76.0769	78	6	84	
OP 10	39.34455	-76.0665	79	6	85	

TABLE 2 - OP VERTEX LOCATIONS

TABLE 3 – Route Vertex LOCATIONS

Route	Point	Latitude (°)	Longitude (°)	Ground Elevation (ft)	Height above ground (ft)	Total Elevation (ft)
1	1	39.34562	-76.0623	78	6	84
1	2	39.34371	-76.0624	81	6	87
1	3	39.34162	-76.0622	75	6	81
1	4	39.34113	-76.0622	71	6	77
1	5	39.33996	-76.062	75	6	81
2	1	39.34373	-76.0624	81	6	87
2	2	39.34353	-76.0662	81	6	87
2	3	39.34345	-76.0677	76	6	82
2	4	39.34323	-76.0702	70	6	76
2	5	39.3431	-76.0727	71	6	77
2	6	39.34292	-76.0765	77	6	83
2	7	39.34257	-76.0773	80	6	86

Mitigating Factors

Visibility is mitigated when the view of the PV solar array is blocked by an obstruction located in between an observation point and the array. Obstructions come in three primary forms: existing trees/vegetation, existing structures, and terrain. Observers at lower elevations relative to the PV array may have their view of the array obstructed by the rising ground elevation.



ASSESSMENT RESULTS

Below are the results of a detailed analysis identifying whether the PV array will be visible from the various observation points and routes are chosen. It examines whether mitigating features such as trees, buildings, and terrain obstruct the view of the PV array for an observer at each point. This assessment focused on the corners of the array, where visibility would be highest.

Detailed Results

Observation Point 1: Northeast of array. View of PV Array: Yes View of Array Obstructed: Yes, partially by terrain

Figures 3-6 illustrate views of OP1 from Points A, B, C, and D.



FIGURE 4 - VISIBILITY OF OP1 FROM POINT A



FIGURE 5 - VISIBILITY OF OP1 FROM POINT B





FIGURE 6 – VISIBILITY OF OP1 FROM POINT C




FIGURE 7 - VISIBILITY OF OP1 FROM POINT D

Observation Point 2: East of array. View of PV Array: No. View of Array Obstructed: Yes, by terrain and existing trees

Figures 8-11 illustrate views of OP2 from Points A, B, C, and D.



FIGURE 8 - VISIBILITY OF OP2 FROM POINT A



FIGURE 9- VISIBILITY OF OP2 FROM POINT B






FIGURE 10 – VISIBILITY OF OP2 FROM POINT C



FIGURE 11 - VISIBILITY OF OP2 FROM POINT D

Observation Point 3: East of array. View of PV Array: Yes View of Array Obstructed: Yes, partially by existing trees

Figures 12-15 illustrate views of OP3 from Point B, C, D, and E.




FIGURE 12 - VISIBILITY OF OP3 FROM POINT B



FIGURE 13 - VISIBILITY OF OP3 FROM POINT C






FIGURE 14 - VISIBILITY OF OP3 FROM POINT D




FIGURE 15 - VISIBILITY OF OP3 FROM POINT E

Observation Point 4: Southeast of array. View of PV Array: No View of Array Obstructed: Yes, fully by terrain and existing trees

Figures 16-18 illustrate views of OP 4 Points C, D, and E.




FIGURE 16 - VISIBILITY OF OP4 FROM POINT C




FIGURE 17 – VISIBILITY OF OP4 FROM POINT D





FIGURE 18 - VISIBILITY OF OP4 FROM POINT E

Observation Points 5 & 6: South of array. View of PV Array: No View of Array Obstructed: Yes, fully by terrain and existing trees

Figures 19-20 illustrate views of OP5 & 6 from Points D and E.




FIGURE 19 - VISIBILITY OF OP5 & 6 FROM POINT D




FIGURE 20 - VISIBILITY OF OP5 & 6 FROM POINT E



Observation Points 7 & 8: West of array. View of PV Array: No View of Array Obstructed: Yes, fully by terrain and existing trees

Figures 21-22 illustrate views of OP7 & 8 from Point A and E.




FIGURE 21 - VISIBILITY OF OP7 & 8 FROM POINT A

FIGURE 22 – VISIBILITY OF OP7 & 8 FROM POINT E

Observation Point 9: Northwest of array. View of PV Array: No View of Array Obstructed: Yes, fully by terrain and existing trees

Figures 23-25 illustrate views of OP 9 from Points A, B, and E.



FIGURE 23 – VISIBILITY OF OP9 FROM POINT A



FIGURE 24 – VISIBILITY OF OP9 FROM POINT B





FIGURE 25 - VISIBILITY OF OP9 FROM POINT E

Observation Point 10: North of array. View of PV Array: Yes View of Array Obstructed: Yes, partially by terrain and existing trees

Figures 26-28 illustrate views of OP 10 from Points A, B, and C.



FIGURE 26 - VISIBILITY OF OP10 FROM POINT A




FIGURE 27 – VISIBILITY OF OP10 FROM POINT B





FIGURE 28 - VISIBILITY OF OP10 FROM POINT C

Route 1, Point 1: Still Pond Road, see Figure 29. View of PV Array: Yes View of Array Obstructed: Yes, partially by terrain



FIGURE 29 – VISIBILITY FROM R1P1

Route 1, Point 2 & Route 2, Point 1:: Still Pond Road, see Figure 30 View of PV Array: Yes View of Array Obstructed: Yes, partially by terrain





FIGURE 30 – VISIBILITY FROM R1P2 AND R2P1

Route 1, Point 3: Still Pond Road, see Figure 31 View of PV Array: Yes View of Array Obstructed: Yes, partially by terrain




FIGURE 31 - VISIBILITY FROM R1P3



Route 1, Point 4: Still Pond Road, see Figure 32 View of PV Array: No View of Array Obstructed: Yes, fully by terrain and existing trees



FIGURE 32 - VISIBILITY FROM R1P4

Route 1, Point 5: Still Pond Road, see Figure 33 View of PV Array: No View of Array Obstructed: Yes, fully by terrain and existing trees



FIGURE 33 - VISIBILITY FROM R1P5



Route 2, Point 2: Still Pond Neck Road, see Figure 34 View of PV Array: Yes View of Array Obstructed: No



FIGURE 34 – VISIBILITY FROM R2P2

Route 2, Point 3: Still Pond Neck Road, see Figure 35 View of PV Array: Yes View of Array Obstructed: No



FIGURE 35 – VISIBILITY FROM R2P3



Route 2, Point 4: Still Pond Neck Road, see Figure 36 View of PV Array: Yes View of Array Obstructed: No



FIGURE 36 - VISIBILITY FROM R2P4

Route 2, Point 5: Still Pond Neck Road, see Figure 37 View of PV Array: No View of Array Obstructed: Yes, fully by terrain and existing trees



FIGURE 37 – VISIBILITY FROM R2P5



Route 2, Point 6: Still Pond Neck Road, see Figure 38 View of PV Array: Yes View of Array Obstructed: Yes, partially by terrain and existing trees



FIGURE 38 – VISIBILITY FROM R2P6

Route 2, Point 7: Still Pond Neck Road, see Figure 39 View of PV Array: Yes View of Array Obstructed: Yes, partially by terrain and existing trees



FIGURE 39 - VISIBILITY FROM R2P7



MITIGATION

Mitigation of Visibility

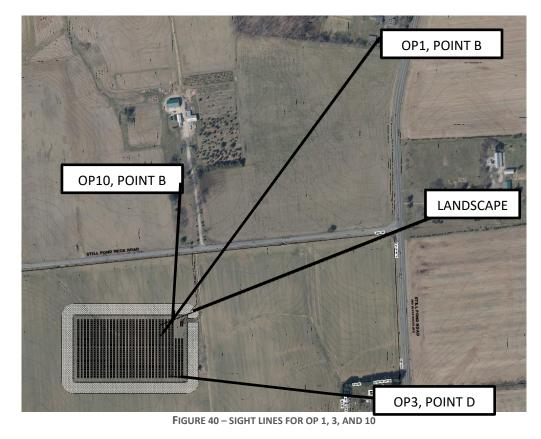
The visibility assessment demonstrated that OP1, 3, 10, R1P1, 2, 3, R2P2, 3, 4, 6, and 7 have partial visibility of the PV arrays that is not fully mitigated by existing vegetation, structures, or terrain. The proposed landscape plan was designed to mitigate visibility and adhere to Kent County's ordinance. Please see Attachments 1-3.

- 1. *"202200400-LSCAPE-L-001-05-27-2022"*
- 2. "202200400-LSCAPE-L-101-05-27-2022"
- 3. "202200400-LSCAPE-L-102-05-27-2022"

Visibility from all other Observation Points were fully screened by existing features due in large part to the minimal elevation changes and existing obstructions. Attachments 4, 5, and 6 show the line-of-sight analysis for OP1, 2, 3, and 10 with their cross sections to the array. These cross sections demonstrate the visibility mitigation achieved by the proposed landscape with the existing terrain.

- 4. "202200400_LOS-EXHIBIT-1_2022-06-28"
- 5. "202200400_LOS-EXHIBIT-2_2022-06-28"
- 6. "202200400_LOS-EXHIBIT-3_2022-06-28"

Figure 40 below draws sight lines from OP1, 3, and 10 to the nearest points of the array, demonstrating that the proposed landscaping will mitigate the view of the array for the observation points. All routes will be mitigated by the proposed landscape due to the minimal ground slopes.





CONCLUSIONS

The existing ground slopes across all observation points and array points are minimal. Because of the minimal ground slopes, the existing trees fully and partially mitigate visibility from the observation points. The minimal ground slopes from OP1, 3, and 10 allow the proposed landscape to properly mitigate visibility from the observation points. The observation points along the road will also benefit from the minimal ground slopes, allowing the proposed landscape to mitigate the visibility.

The analysis revealed that only three observation points have visibility of the proposed PV array. A combination of the terrain, existing vegetation, and the proposed landscape will successfully mitigate visibility of the proposed PV array. To address the unmitigated visibility at these three residences, landscaping has been proposed in a Schematic Landscape Plan along the eastern and southern edges of the array. *The result will be that the solar array will not be visible to surrounding residences, businesses, or any other area accessible to the public.*

